Stream Corridor Assessment Survey for the Deer Creek Watershed, Harford County, Maryland

Prepared by:



April 2006

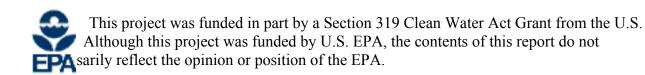


Table of Contents

LIST OF FIGURES	I
LIST OF TABLES	II
EXECUTIVE SUMMARY	
INTRODUCTION	
METHODOLOGY	
GOALS OF THE SCA SURVEY Field Training and Procedure Overall Ranking System Data Analysis and Presentation	
RESULTS	
EROSION SITES INADEQUATE BUFFERS FISH MIGRATION BARRIERS PIPE OUTFALLS CHANNEL ALTERATIONS TRASH DUMPING EXPOSED PIPES UNUSUAL CONDITIONS OR COMMENTS. REPRESENTATIVE SITES	22 26 30 32 35 38 40
DISCUSSION	
REFERENCES	
ACKNOWLEDGEMENTS	
APPENDIX A: LISTING OF SITES BY SITE NUMBER	A-1
APPENDIX B: LISTING OF SITES BY PROBLEM CATEGORY	B-1
APPENDIX C: RESULTS FROM SECOND ROUND OF FIELDWORK	
RESULTS -SECOND ROUND OF FIELDWORK	
EROSION SITES INADEQUATE BUFFERS	C-4
FISH MIGRATION BARRIERS PIPE OUTFALLS	C-10
UNUSUAL CONDITIONS OR COMMENTS CHANNEL ALTERATIONS	
TRASH DUMPING	C-22
Exposed Pipes	

List of Figures

Figure 1: Map showing the location of the Deer Creek Watershed in Harford MD	5
Figure 2: Deer Creek Sub-Watershed Digital Orthophoto Quarter Quads 1993	
Figure 3: Deer Creek Sub-Watersheds 7.5 Minute USGS Topographic Map	
Figure 4a: Map showing the Deer Creek Sub-Watersheds surveyed during the Stream Corridor	
Assessment	8
Figure 4b: Map showing the Coolbranch Run Area streams surveyed during the Stream Corric	
Assessment	
Figure 5a. Histograph showing the frequency of severity ratings given to	
erosion sites during the Deer Creek SCA survey	
Figure 5b: Map showing the locations of the Erosion Sites in Big Branch	
Figure 5c: Map showing the locations of the Erosion Sites in the Coolbranch Run Area	
Figure 6a. Histograph showing the frequency of severity ratings given to	
inadequate buffer sites during the Deer Creek SCA survey.	
Figure 6b: Map showing the locations of the Inadequate Buffers in Big Branch	
Figure 6c: Map showing the locations of the Inadequate Buffers in the Coolbranch Run Area.	
Figure 7a. Histograph showing the frequency of severity ratings given to	
fish barrier sites during the Deer Creek SCA survey	
Figure 7b: Map showing the locations of the Fish Barriers in Big Branch	
Figure 7c: Map showing the locations of the Fish Barriers in the Coolbranch Run Area	
Figure 8a. Histograph showing the frequency of severity ratings given to	
pipe outfalls sites during the Deer Creek SCA survey.	
Figure 8b: Map showing the locations of the Pipe Outfalls in Coolbranch Run Area	
Figure 9b: Map showing the locations of the Channel Alteration Sites in Big Branch	
Figure 9b: Map showing the locations of the Channel Alteration sites in Dig Dranch.	
Figure 10a: Map showing the locations of the Trash Dumping Sites in Big Branch	
Figure 10b: Map showing the locations of the Trash Dumping Sites in the Coolbranch Run Ar	
rigure 100. Map showing the locations of the Trash Duniping Sites in the Cooloration Run Ar	
Figure 11: Map showing the locations of the Exposed Pipes in the Coolbranch Run Area	
Figure 12: Map showing the locations of the Unusual Conditions in the Coolbranch Run Area.	
Figure 13a: Map showing the locations of the Representative Sites in Big Branch	
Figure 14a. Histograph showing the frequency of severity ratings given to	
erosion sites during the Deer Creek SCA survey	
Figure 14b: Map showing the locations of the Erosion Sites in the second round of field work	
	ш С-5
Deer Creek. Figure 14c: Map showing the locations of the Erosion Sites in the second round of field work	
Deer Creek.	
Figure 15a. Histograph showing the frequency of severity ratings given to	
inadequate buffer sites during the Deer Creek SCA survey.	
Figure 15b: Map showing the locations of the Inadequate Buffers in the second round of field	
work in Deer Creek Figure 15c: Map showing the locations of the Inadequate Buffers in the second round of field	C-0
	$C \cap$
work in Deer Creek.	
Figure 16a. Histograph showing the frequency of severity ratings given toC	
fish barrier sites during the Deer Creek SCA survey	-10 in
Figure 16b: Map showing the locations of the Fish Barriers in the second round of field work	
Deer CreekC	-11

Figure 16c: Map showing the locations of the Fish Barriers in the second round of field work in Deer Creek.	
Figure 17a. Histograph showing the frequency of severity ratings given to	
pipe outfalls sites during the Deer Creek SCA survey.	
Figure 17b: Map showing the locations of the Pipe Outfalls in the second round of field work in	
• • •	
Deer Creek.	
Figure 17c: Map showing the locations of the Pipe Outfalls in the second round of field work in	
Deer Creek.	C-15
Figure 18a. Histograph showing the frequency of severity ratings given to	
unusual condition sites during the Deer Creek SCA survey	C-16
Figure 18b: Map showing the locations of the Unusual Conditions in the second round of field	
work in Deer Creek	C-17
Figure 18c: Map showing the locations of the Unusual Conditions in the second round of field	
work in Deer Creek.	C-18
Figure 19a: Map showing the locations of the Channel Alteration in the second round of field	
	C-20
Figure 19b: Map showing the locations of the Channel Alteration in the second round of field	
	C-21
Figure 20: Map showing the locations of the Trash Dumping sites in the second round of field	21
	C-23
Figure 21: Map showing the locations of the Exposed Pipes in the second round of field work in	
Deer Creek.	C-25
Figure 22a: Map showing the locations of the Representative Sites in the second round of field	~
work in Deer Creek	C-27
Figure 22b: Map showing the locations of the Representative Sites in the second round of field	
work in Deer Creek	C-28

List of Tables

TABLE 1. SUMMARY OF RESULTS FROM THE DEER CREEK SCA SURVEY.	16
TABLE 2. SUMMARY OF RESULTS FROM THE BIG BRANCH SUB-WATERSHED	16
TABLE 3. SUMMARY OF RESULTS FROM THE COOLBRANCH RUN AREA SUB-WATERSHED	
TABLE 4. SUMMARY OF RESULTS BY MAJOR STREAM REACH.	
TABLE 5. SUMMARY OF RESULTS FROM THE SECOND ROUND OF FIELDWORK FOR THE DEER	Creek
SURVEY.	C-2
TABLE 6. SUMMARY OF RESULTS FROM THE SECOND ROUND OF FIELDWORK BY MAJOR STRE	EAM
REACH	C-3

EXECUTIVE SUMMARY

The Maryland Department of Environment (MDE) and Harford County Department of Planning and Zoning formed a partnership to develop a Watershed Restoration Action Strategy (WRAS) for the Deer Creek watershed. The following Stream Corridor Assessment (SCA) survey is part of the WRAS development process.

The SCA survey provides descriptive and positional data for potential environmental problems along a watershed's non-tidal stream network. Developed by DNR's Watershed Services, the survey is a watershed management tool to identify environmental problems and help prioritize restoration opportunities on a watershed basis. As part of the survey, specially trained personnel walk a watershed's streams and record data and the location for several environmental problems that can be easily observed within the stream corridor. Each potential problem site is ranked on a scale of one to five for its severity, correctability, and access for restoration work.

There were two rounds of SCA fieldwork. The second round results are in Appendix C. The first round of SCA survey fieldwork for the Deer Creek began in March 2005 and was completed by June 2005. The field crews were able to walk approximately 58 miles of the 104 miles of streams in these watersheds. The steams assigned were Big Branch and Coolbranch Run Area (Hopkins Branch, Hollands Branch, Tobacco Run, Coolbranch Run, Mill Brook, Graveyard Creek). The second round of fieldwork was in February 2006. The field crews walked approximately 15 miles. The streams were Little Deer Creek, Rock Hollow Branch, Elbow Branch, an Unnamed tributary near to Jackson Branch, and another unnamed tributary that flows under Cherry Hill Rd. Survey teams did not have access to all the watershed's streams. There were also several areas that were not surveyed because the streams were not assigned.

Over the streams assessed in the first round, survey teams identified 213 potential environmental problem sites. At the time of the survey, the most frequently observed potential problem sites were erosion sites, reported at 77 sites. Other potential environmental problems recorded during the survey included: 65 inadequately forested stream buffers, 50 fish migration barriers, 9 pipe outfalls, 4 channel alterations, 4 trash dumping sites, 2 exposed pipes, and 2 unusual conditions. (Table 1). Opportunities exist to restore potential problem sites in all categories to increase fish and wildlife habitat, other natural resources, and resource services. Additionally, crews recorded descriptive habitat condition data at 28 representative sites.

In the second round of fieldwork, survey teams identified 92 potential environmental problem sites. At the time of the survey, the most frequently observed potential problem sites were erosion sites, reported at 32 sites. Other potential environmental problems recorded during the survey included: 25 inadequately forested stream buffers, 17 fish migration barriers, 7 pipe outfalls, 2 channel alterations, 2 trash dumping sites, 1 exposed pipes, and 6 unusual conditions. Additionally, crews recorded descriptive habitat condition data at 11 representative sites.

Combining both rounds of fieldwork the total number of problems identified was 305. Erosion sites were still the most frequently reported problem with 109 sites. Inadequate forested stream buffers were found at 90 sites. Fish migration barriers were found at 67 sites. Pipe Outfalls were found at 16 sites. Unusual Conditions were found at 8 sites. Channel Alterations were found at 6 sites. Trash Dumping areas were found at 6 sites. Exposed pipes were found at 3 sites.

The Stream Corridor Assessment Survey is a rapid overview of the stream network in order to determine the location of potential environmental problems and to collect some basic habitat information about its streams. The value of the present survey is its help in placing individual stream problems into their watershed context and its potential common use among resource managers and land-use planners to cooperatively and consistently prioritize future restoration work. Results of the present survey will be given to the Deer Creek Watershed WRAS committee, which is developing a Watershed Restoration Action Strategy for the Deer Creek. Information on the Deer Creek Watershed Action Strategy can be found on the Department of Natural Resources' website (www.dnr.maryland.gov/watersheds/wras).

INTRODUCTION

The Maryland Department of Environment formed a partnership with Harford County to assess and improve environmental conditions in the Deer Creek Watershed. The main goal of this partnership is to develop and implement a Watershed Restoration Action Strategy (WRAS) for the Deer Creek.

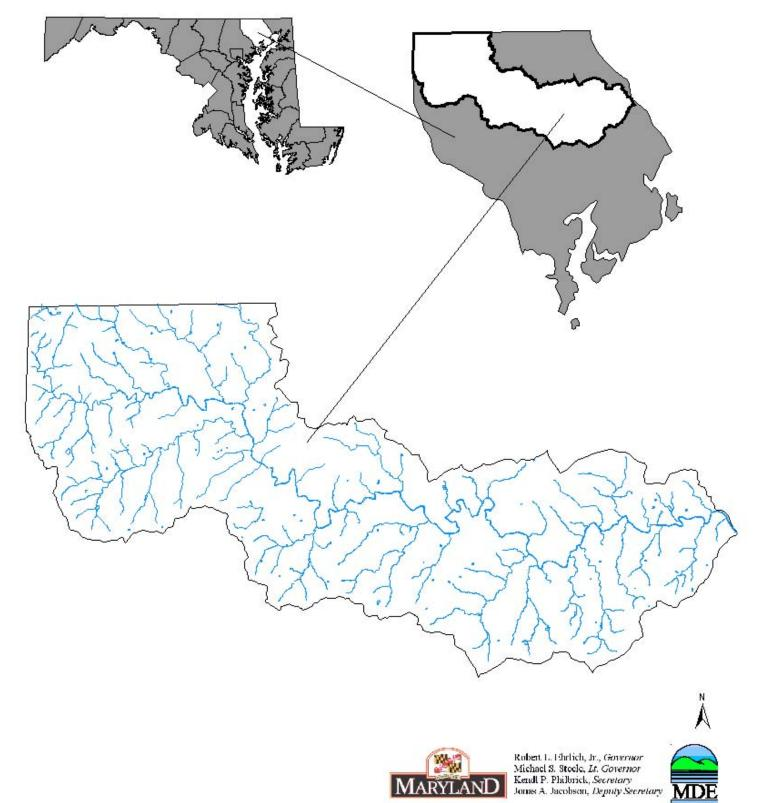
Located in southern Harford County, the watershed covers approximately 93,000 acres of land (145 square miles) in the Piedmont of Maryland (Figure 1). Figure 2 shows a digital orthophoto map of the watershed. Figure 3 shows the same watershed boundary superimposed on a 7.5 minute USGS topographic quadrangle maps. Figure 4a shows the areas of the watershed where the Stream Corridor Assessment was preformed. Figure 4b shows the Coolbranch Run Area streams.

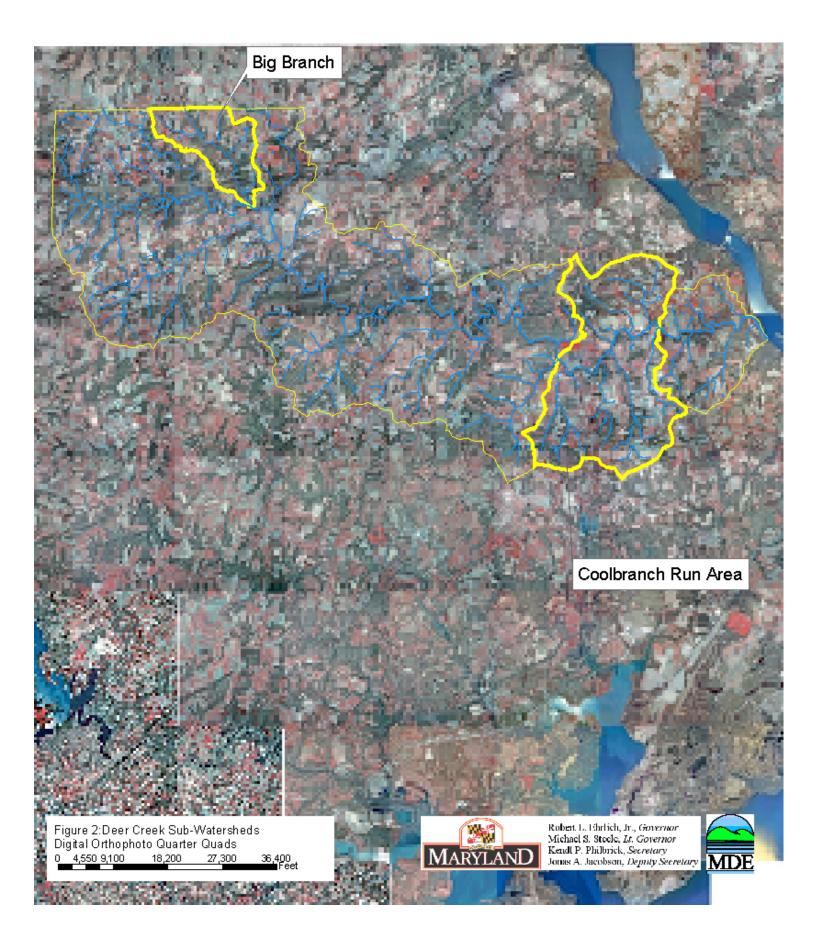
The first step in developing a Restoration Action Strategy for this watershed is to complete an overall assessment of the condition of the watershed and the streams it contains. This initial step was accomplished using three approaches. First, a watershed characterization was completed that compiles and analyzes existing water quality, land use, and living resource data about the watershed (Bruckler, Ellis, 2006). Secondly, a synoptic water quality survey, as well as surveys of the fish and macroinvertebrate communities, was conducted at selected stations throughout the Deer Creek sub-watersheds to provide information on the present condition of aquatic resources (Primrose, 2006). Lastly, a Stream Corridor Assessment (SCA) survey was completed for the watershed's' non-tidal stream network to provide specific information on the present location of potential environmental problems and restoration opportunities. This report details the results of the Deer Creek Stream Corridor Assessment Survey and highlights potential restoration opportunities within the watershed based on the survey.

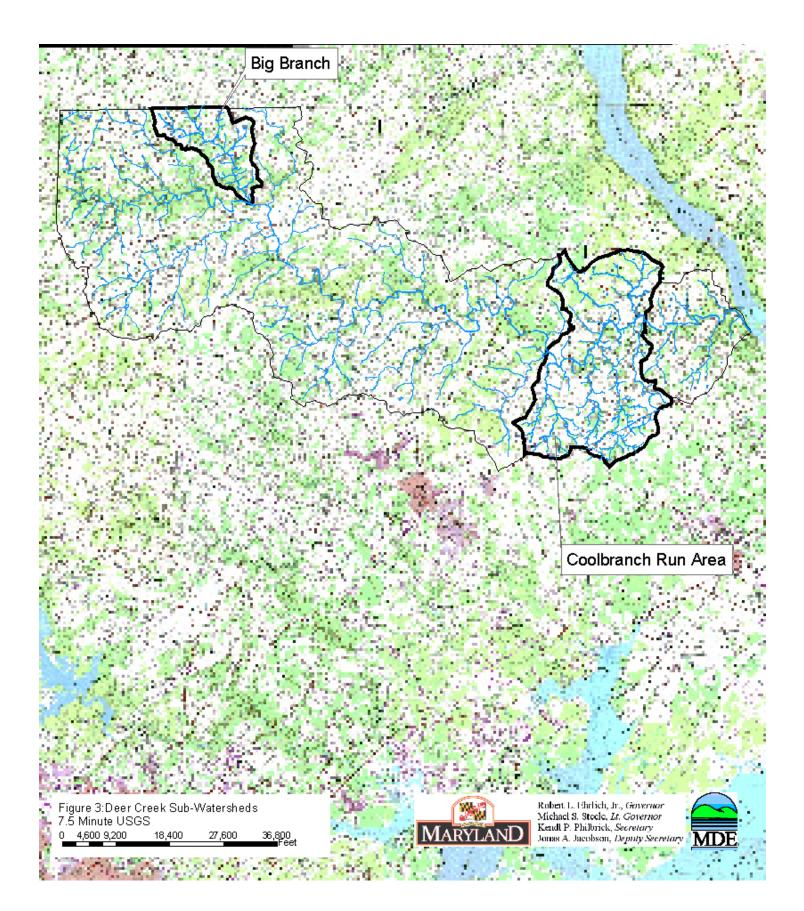
Survey teams walked approximately 58 miles of the 104 miles of streams in the Deer Creek Subwatershed stream network. The survey began March 2005 and was completed by June 2005. At each site during the survey, field crews collected descriptive data, recorded the location on field maps, and took a photograph to document each potential environmental problem observed. As an aid to prioritizing future restoration work, crews rated all problem sites on a scale of one to five in three categories: 1) how *severe* the problem is compared to others in its category; 2) how *correctable* the specific problem is using current restoration techniques; and 3) how *accessible* the site is for work crews and any machinery necessary to complete restoration work. In addition, field teams collect descriptive data for both in- and near-stream habitat conditions at representative sites spaced at approximately ¹/₂ to 1-mile intervals along the stream.

One of the main goals of the Deer Creek SCA survey is to compile a list of observable environmental problems in this watershed in order to most successfully target future restoration efforts. Once this list is compiled and distributed, county planners, resource managers, and others can initiate a dialog to cooperatively set the direction and goals for the watershed's' management and plan future restoration work at specific problem sites. All of the problems identified as part of the Deer Creek Stream Corridor Assessment survey can be addressed through existing State or Local government programs. To this end, the Maryland Department of Environment is working with Harford County to develop a Watershed Restoration Action Strategy (WRAS) of the Deer Creek Watershed. As part of this process, data collected during the SCA survey will be used to help define present environmental conditions and possible restoration opportunities in the watershed. This information, combined with the watershed characterization, synoptic water quality surveys, recent biological surveys, and local knowledge of the watershed will be used to develop a Watershed Restoration Action Strategy for the Deer Creek. The Watershed Restoration Action Strategy, in turn, will help guide future restoration efforts with the ultimate goals of restoring the area's natural resources and meeting State water quality standards.

Deer Creek Watershed Harford County, Maryland







Deer Creek Sub-Watersheds Surveyed Harford County, Maryland

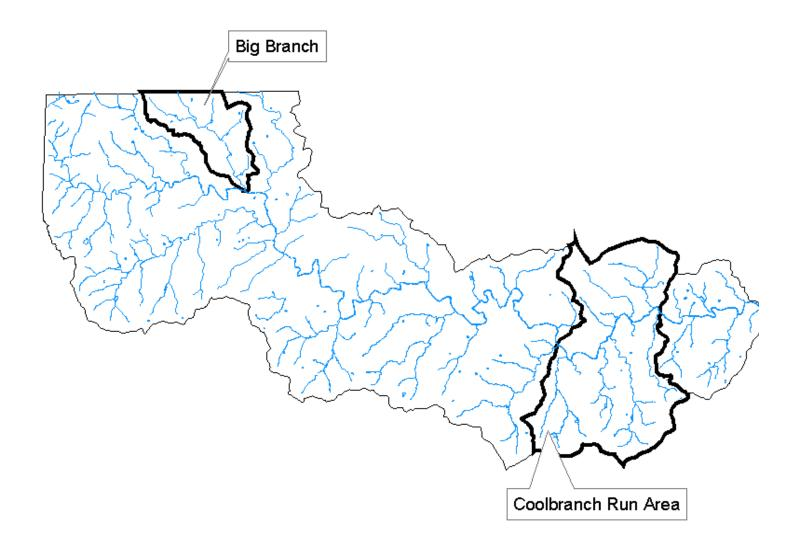


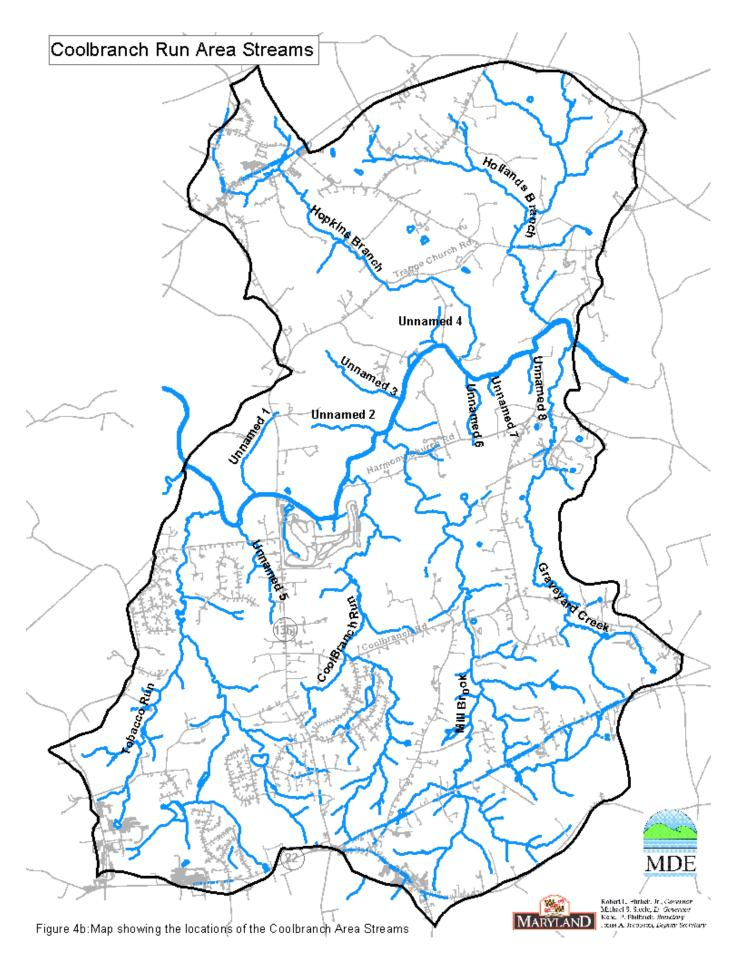


Figure 4a: Map showing the location of the Deer Creek Sub-Watersheds surveyed



Robert L. Ehrlich, Jr., Governor Michael S. Steele, Lt. Governor Kendl P. Philbrick, Secretary Jonas A. Jacobson, Deputy Secretary





METHODOLOGY

Goals of the SCA Survey

To help identify some of the common problems that affect streams in a rapid and cost effective manner, the Watershed Services Unit of the Maryland Department of Natural Resources developed the Stream Corridor Assessment (SCA) survey. The four main objectives of the survey are to provide:

- 1. A list of observable environmental problems present within a stream system and along its riparian corridor.
- 2. Sufficient data on each problem in order to make a preliminary determination of both the severity and correctability of each problem.
- 3. Sufficient data to prioritize restoration efforts.
- 4. A quick assessment of both in- and near-stream habitat conditions to make comparisons among the conditions of different stream segments.

The SCA survey provides a rapid method of examining and cataloguing the observable environmental problems within an entire drainage network to better target future monitoring, management and/or conservation efforts. This survey is not a detailed scientific survey, nor will it replace chemical and biological surveys in determining overall stream conditions and health. One advantage of the SCA survey over chemical and biological surveys is that the SCA survey can be done on a watershed basis both quickly and at relatively low cost.

Maryland's SCA survey is both a refinement and systematization of an old approach – the stream walk survey. Many of the common environmental problems affecting streams can be straightforward to identify by an individual walking along a stream. These include: excessive stream bank erosion, blockages to fish migration, stream segments without trees along their banks, or a sewage pipeline exposed by stream bank erosion leaking sewage into the stream. With a limited amount of training, most people can correctly identify these common environmental problems.

Over the years, many groups standardized a stream walk survey approach for their particular purpose or interest. Many earlier approaches, such as EPA's, "Streamwalk Manual" (EPA, 1992), Maryland Save our Stream's "Conducting a Stream Survey," (SOS, 1970) and Maryland Public Interest Research Foundation "Streamwalk Manual" (Hosmer, 1988), focused on utilizing citizen volunteers with little or no training. While these surveys can be a good guide for citizens interested in seeing their community's streams, the data collected during these surveys can vary significantly based on the background of the surveyor. In the *Maryland Save our Stream* "Stream Survey," for example, training for citizen groups includes giving guidance on how to organize a survey and a slide show explaining how to complete the field work. After approximately one hour of training, citizen volunteers are sent out in groups to walk designated stream segments. During the survey, volunteers usually walk their assigned stream segment in under a few hours and return their data sheets to the survey organizers for analysis. While these surveys can help make communities more aware of the problems present in their local stream,

citizen groups normally do not have the expertise or resources to properly analyze or fully interpret the collected information. In addition, the data collected from these surveys often only indicates that a potential environmental problem exists at a specific location, but it does not provide sufficient information to judge the severity of the problem.

Other visual stream surveys, such as the Natural Resources Conservation Service's "Stream Visual Assessment Protocols" (NRCS, 1998), are designed for use by trained professionals analyzing a very specific stream reach type, such as a stream passing through an individual farmer's property. While this survey can provide useful information on a specific stream segment, it is usually not carried out on a watershed basis.

The Maryland SCA survey bridges the gap between these two approaches. The survey is designed to be completed by a small group of well-trained individuals who walk the entire stream network in a watershed. While those working on the survey are usually not professional natural resource managers, they do receive several days of training in both stream ecology and SCA survey methods.

Field Training and Procedure

While almost any group of dedicated volunteers can be trained to do a SCA survey, the Maryland Conservation Corps (MCC) has proven to be an ideal group to do this work in Maryland. The Maryland Conservation Corps is part of the AmeriCorps Program, initiated to promote greater involvement of young volunteers in their communities and the environment. The MCC program is managed by DNR's Forest and Park Service. Volunteers with the MCC are 17-25 years old and can have educational backgrounds ranging from high school to graduate degrees. With the proper training and supervision, MCC volunteers are able to significantly contribute to the State's efforts to inventory and evaluate water quality and habitat problems from a watershed perspective. For more information on the Maryland Conservation Corps call their main office in Annapolis at (410) 260-8166 or visit their web site at: www.dnr.maryland.gov/mcc.

Prior to the start of Deer Creek SCA Survey, the members of the MCC received training in assessing both environmental problem sites and habitat conditions in and along Maryland streams. For problem sites, crewmembers learned how to identify common problems observable within the stream corridor, record problem locations on survey maps, and accurately complete data sheets for each specific problem type. For habitat conditions, the crew learned and practiced assessing stream health based on established criteria indicating both favorable conditions for macroinvertebrates and fish and healthy riparian habitat. These reference sites for habitat condition are located at approximately 1/2- to 1-mile intervals along the stream. In addition, the field crew reviewed a standard procedure for assigning site numbers based on the 3-digit map number, 1-digit team number, and 2-digit problem number for each problem and reference site during the survey. Lastly, in order to have a visual record of existing conditions at the time of the SCA survey, they received guidelines for taking photographs at all problem and reference sites.

Several weeks prior to the beginning of the survey, property owners along the stream reach received letters informing them of what the survey is and when it was to be completed. This letter also provided a phone number to call if individuals wanted more information and a

postcard stating if the crews would have permission to access the streams on their property. In addition, survey crews were not to cross fence lines or enter any areas that are marked "No Trespassing" unless they had specific permission from the property owner.

The MCC crew conducted field surveys of the Deer Creek Watershed from March 2005 to June 2005. The survey teams walked the river's drainage network, collecting information on potential environmental problems. Those commonly identified during the SCA Survey include: inadequate stream buffers, excessive bank erosion, channelized stream sections, fish migration blockages, in or near stream construction, trash dumping sites, unusual conditions, and pipe outfalls. During the survey, if a postcard giving permission was not received the survey team did not enter the property but may have written up a site if the could see it, for example an inadequate buffer. In addition, the survey recorded information on the general condition of instream and riparian habitats and the location of potential wetland creation sites.

More detailed information on the procedures used in the Maryland SCA survey can be found in, "Stream Corridor Assessment Survey – Survey Protocols" (Yetman, 2001). A copy of the survey protocols can found on DNR's web site at

<u>http://www.dnr.state.md.us/streams/stream_corridor.html</u>. Hard copies of the protocols also can be obtained by contacting the Watershed Services Unit of the Maryland Department of Natural Resources, Annapolis, MD.

Overall Ranking System

The SCA survey field crews evaluate and score all problems on a scale of 1 to 5 in three separate areas: problem severity, correctability, and accessibility. A major part of the crew's training on survey methods is devoted to properly rating the different problems identified during the survey. This ranking system developed from an earlier survey that found 453 potential environmental problems along 96 miles of stream of the Swan Creek Watershed in Harford County. The most frequently reported problem during the survey was stream bank erosion, reported at 179 different locations (Yetman et. al., 1996). Follow-up surveys found that while stream bank erosion was a common problem throughout the watershed, the severity of the erosion problem varied substantially among the sites and that the erosion problems at many sites were minor in severity. Based on this experience and its goal of helping to prioritize restoration work, the SCA survey rates the severity, correctibility, and access of each problem site.

While the ratings are subjective, they have proven to be very valuable in providing a starting point for more detailed follow-up evaluations. Once the SCA survey is completed, the collected data can be used by different resource professionals to help target future restoration efforts. A regional forester, for example, can use data collected on inadequate stream buffers to help plan future riparian buffer plantings, while the local fishery biologist can use the data on fish blockages to help target future fish passage projects. The inclusion of a rating system in the survey gives the resource professional an idea of which sites the field crew believed were the most severe, easiest to correct and easiest to access. This information combined with photographs of the site can help resource managers focus their own follow up evaluations and fieldwork at the most important sites.

A general description of the rating system is given below. More specific information on the criteria used to rate each problem category is provided in the *SCA* – *Survey Protocols* (Yetman,

2000). It is important to note that the rating system is designed to contrast problems within a specific problem category and is not intended to be applied across categories. When assigning a severity rating to a site with an inadequate stream buffer for example, the rating is only intended to compare the site to other in the State with inadequate stream buffers. A trash dumping site with a very severe rating may not necessarily be a more significant environmental problem than a stream bank erosion site that received a moderate severity rating.

The **severity** rating indicates how bad a specific problem is relative to others in the same problem category. It is often the most useful rating because it answers questions such as: where are the worst stream bank erosion sites in the watershed, or where is the largest section of stream with an inadequate buffer? The scoring is based on the overall impression of the survey team of the severity of the problem at the time of the survey, based on the established criteria for each problem category (Yetman, 2000).

- * A <u>very severe rating</u> of 1 is used to identify problems that have a direct and wide reaching impact on the stream's aquatic resources. Within a specific problem category, a very severe rating indicates that the problem is among the worst that the field teams have seen or would expect to see. Examples include a discharge from a pipe that was discoloring the water over a long stream reach (greater than 1000 feet) or a long section of stream (greater than 1000 feet) with high raw vertical banks that are unstable and eroding at a rapid rate.
- * A <u>moderate severity rating</u> of 3 identifies problems that have some adverse environmental impacts but the severity and/or length of affected stream is fairly limited. While a moderate severity rating would indicate that field crews did believe it was a significant problem, it also indicates that they have seen or would expect to see worse problems in the specific problem category. Examples include: a small fish blockage that is passable by strong swimming fish like trout, but a barrier to resident species such as sculpins or a site where several hundred feet of stream has an inadequate forest buffer.
- * A <u>minor severity rating</u> of 5 identifies problems that do not have a significant impact on stream and aquatic resources. A minor rating indicates that a problem is present, but compared to other problems in the same category it is considered minor. One example of a site with a minor rating is an outfall pipe from a storm water management structure that is not discharging during dry weather and does not have an erosion problem at the outfall or immediately downstream. Another example is a section of stream with stable banks that has a partial forest buffer less than 50 feet wide along both banks.

The **correctability** rating provides a relative measure on how easily the field teams believe the problem can be corrected. The correctability rating can be helpful in determining which problems can be easily dealt with when developing a restoration plan for a drainage basin. One restoration strategy, for example, would initially target the severest problems that are the easiest to fix. The correctability rating also can be useful in identifying simple projects that can be done by volunteers, as opposed to projects that require more significant planning and engineering efforts to complete.

* A <u>minor correctability rating</u> of 1 indicates problems that can be corrected quickly and easily using hand labor, with a minimal amount of planning. These types of projects

would usually not need any Federal, State or local government permits. It is a job that small group of volunteers (10 people or less) could fix in a day or two without using heavy equipment. Examples include removing debris from a blocked culvert pipe, removing less than two pickup truck loads of trash from an easily accessible area or planting trees along a short stretch of stream.

- * A <u>moderate correctability rating</u> of 3 indicates sites that may require a small piece of equipment, such as a backhoe, and some planning to correct the problem. This would not be the type of project that volunteers would usually do alone, although volunteers could assist in some aspects of the project, such as final landscaping. This type of project would usually require a week or more to complete. The project may require some local, State or Federal government notification or permits. However, environmental disturbance would be small and approval should be easy to obtain.
- * A <u>very difficult correctability rating</u> of 5 indicates problems that would require a large expensive effort to correct. These projects would usually require heavy equipment, significant amount of funding (\$100,000 or more), and construction could take a month or more. The amount of disturbance would be large and the project would need to obtain a variety of Federal, State and/or local permits. Examples include a potential restoration area where the stream has deeply incised several feet over a long distance (i.e., several thousand feet) or a fish blockage at a large dam.

The **accessibility** rating provides a relative measure of how difficult it is to reach a specific problem site. The rating is made at the site by the field survey team, using a survey map and field observations. While factors such as land ownership and surrounding land use can enter into the field judgments of accessibility, the rating assumes that access to the site could be obtained if requested from the property owner.

- * A <u>very easy accessibility rating</u> of 1 indicates sites that are readily accessible both by car and on foot. Examples include a problem in an open area inside a public park where there is sufficient room to park safely near the site.
- * A <u>moderate accessibility rating</u> of 3 indicates sites that are easily accessible by foot but not easily accessible by a vehicle. Examples would include a stream section that can be reached by crossing a large field or a site that is accessible only by 4-wheel drive vehicles.

* A <u>very difficult accessibility rating</u> of 5 is assigned to sites that are difficult to reach both on foot and by a vehicle. To reach the site it would be necessary to hike at least a mile, and if equipment were needed to do the restoration work, an access road would need to be built through rough terrain. Examples include a site where there are no roads or trails nearby.

Data Analysis and Presentation

Following the completion of the survey, the information was entered from the field data sheets into a Microsoft Access database and verified the accuracy of the data. Field crews organized the photographs taken during the survey. Members of the Department of Environment's Technical and Regulatory Services Administration incorporated the map location, recorded data, and digitized photographs into the ArcGIS computer software. The GIS project is an electronic database that integrates all the collected problem locations and descriptive data by site number, links photographs to each potential problem site, and produces the maps presented in this report. This data can then be used alongside of other digital geographic datasets available for features within the watershed. A final copy of the ArcView files was given to the Harford County Planning Department for their use in developing a Watershed Action Strategy for the Deer Creek Watershed.

RESULTS

The Stream Corridor Assessment Survey identified 213 potential environmental problem sites. At the time of the survey, the most frequently observed potential problem sites were erosion sites, reported at 77 sites. Other potential environmental problems recorded during the survey included: 65 inadequately forested stream buffers, 50 fish migration barriers, 9 pipe outfalls, 4 channel alterations, 4 trash dumping sites, 2 exposed pipes, and 2 unusual conditions. (Table 1). Opportunities exist to restore potential problem sites in all categories to increase fish and wildlife habitat, other natural resources, and resource services. Additionally, crews recorded descriptive habitat condition data at 28 representative sites.

Table 1 presents a summary of survey results, combining both sub-watersheds. Table 2 is a summary of the survey results from Big Branch. Table 3 is a summary of results from the Coolbranch Run Area. Table 4 is a summary by stream reach. Appendices A and B list the data collected during the survey. Appendix A provides a listing of information by site number and location, referenced by both tributary name and the X, Y coordinates using Maryland State Plane 83 meters. Information in this format is useful to determine what problems are present along a specific stream reach. In Appendix B, the data is presented by problem type and lists the collected descriptive data. Presenting the data by problem type allows the reader to see which problems are rated as most severe or easiest to correct within each category. Result categories are discussed further in order of those with the greatest number of sites to those with the least.

Potential Problems Identified	Number	Estimated Length	Very Severe	Severe	Moderate	Low Severity	Minor
Erosion Sites	77	77,228 ft (14.63 miles)	-	2	35	25	15
Inadequate Buffers	65	72,125 ft (13.66 miles)	13	5	17	9	21
Fish Barriers	50	N/A	-	-	5	9	36
Pipe Outfalls	9	N/A	-	-	6	1	2
Channel Alteration	4	240 ft (0.05 miles)	-	-	-	-	4
Trash Dumping	4	N/A	-	-	1	1	2
Exposed Pipes	2	50 ft (0.01 miles)	-	-	1	1	-
Unusual Conditions	2	N/A	-	-	2	-	-
Total	213		13	7	67	46	80
Comments	4						
Representative Sites	28						

Table 1. Summary of results from the Deer Creek SCA Survey.

Г

Table 2. Summary of results from the Big Branch Sub-watershed

Potential Problems Identified	Number	Estimated Length	2	Very Severe	Severe	Moderate	Low Severity	Minor
Erosion Sites	28	23,125 ft (4.38 miles)	-	1	l	10	10	7
Inadequate Buffers	12	18,375 ft (3.49 miles)	-	-		-	3	9
Fish Barriers	24		-	-		3	3	18
Pipe Outfalls	0		-	-		-	-	-
Channel Alteration	2	110 ft (0.02 miles)	-	-		-	-	2
Trash Dumping	1		-	-		-	-	1
Exposed Pipes	0		-	-		-	-	-
Unusual Conditions	0		-	-		-	-	-
Total	67		0	1	l	13	16	37
Comments	1							
Representative Sites	13							

Potential Problems Identified	Number	Estimated Length	Very Severe	Severe	Moderate	Low Severity	Minor
Erosion Sites	49	54,103 ft (10.25 miles)	-	1	25	15	8
Inadequate Buffers	43	55,050 ft (10.43 miles)	8	3	14	6	12
Fish Barriers	26		-	-	2	6	18
Pipe Outfalls	9		-	-	6	1	2
Channel Alteration	2	130 ft (0.025 miles)	-	-	-	-	2
Trash Dumping	3		-	-	1	1	1
Exposed Pipes	2	50 ft (0.009 miles)	-	-	1	1	-
Unusual Conditions	2		-	-	2	-	-
Total	136		8	4	51	30	43
Comments	3						
Representative Sites	15						

Table 3. Summary of results from the Coolbranch Run Area Sub-watershed.

Table 4. Summary of results by major stream reach.

Table 4. Summary		100 00 1				-	-		-	-	
Stream	Channel Alteration	Exposed Pipes	Erosion Sites	Fish Barriers	Inadequate Buffers	Pipe Outfalls	Representative Sites	Trash Dumping	Unusual Conditions	Comments	Total
Big Branch	2		28	24	22		13	1		1	91
CoolBranch Run		2	13	2	5	5				2	29
Deer Creek- Mainstem			1		3		2				6
Graveyard Creek			3	1	6		1				11
Hollands Branch			6	7	5	1	3				22
Hopkins Branch			3	3	2	1	2	1	1	1	14
Mill Brook			4		5		1				10
Tobacco Run	2		14	7	11	2	3	2			41
Unnamed Trib 1					1						1
Unnamed Trib 2			1	2	1						4
Unnamed Trib 3					1						1
Unnamed Trib 4				1	1						2
Unnamed Trib 5			2	2	1				1		6
Unnamed Trib 6			1	1	1		1				4
Unnamed Trib 7							1				1
Unnamed Trib 8			1				1				2

Erosion Sites

Erosion is a natural process necessary to maintain good aquatic habitat. Too much erosion, however, can have the opposite effect on the stream by destabilizing stream banks, destroying instream habitat, and causing significant sediment pollution problems downstream. Erosion problems occur when either a stream's hydrology and/or sediment supply are significantly altered. This often occurs below a specific alteration, such as a pipe outfall or road crossing, or when land use in a watershed changes. For example, as a watershed becomes more urbanized, forest and agricultural fields are developed into residential housing complexes and commercial properties. As a result, the amount of impervious surface, or land area where rainwater cannot seep into the groundwater directly, increases in a drainage basin. This causes the amount of runoff entering a stream to increase. Over time, a stream channel will adjust to the greater rain-induced flows by eroding the streambed and banks to raise water-carrying capacity. This channel readjustment can extend over decades, during which time excessive amounts of sediment from unstable eroding stream banks can have very detrimental impacts on a stream's aquatic resources.

In this survey, unstable eroding streams are defined as areas where the stream banks are almost vertical, and the vegetative roots along the stream are unable to hold the soil onto the banks. While survey teams are asked to visually assess whether the stream was down-cutting, widening, or headcutting at a specific site, the only way to evaluate the full significance of the erosion processes at a specific site is to do more detailed monitoring over time.

The SCA survey found 77 eroding stream banks over the length of 77,228 feet (14.63 miles) of stream. The severity and location of erosion sites is shown in Figure 5b, and 5c. Two sites are ranked as very severe (Figure 5a). These severe sites were Site 028103 and Site 073101.

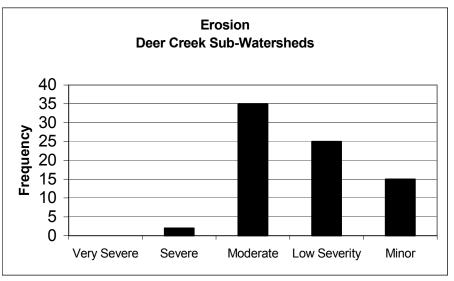


Figure 5a. Histograph showing the frequency of severity ratings given to erosion sites during the Deer Creek SCA survey.

Erosion Sites Big Branch

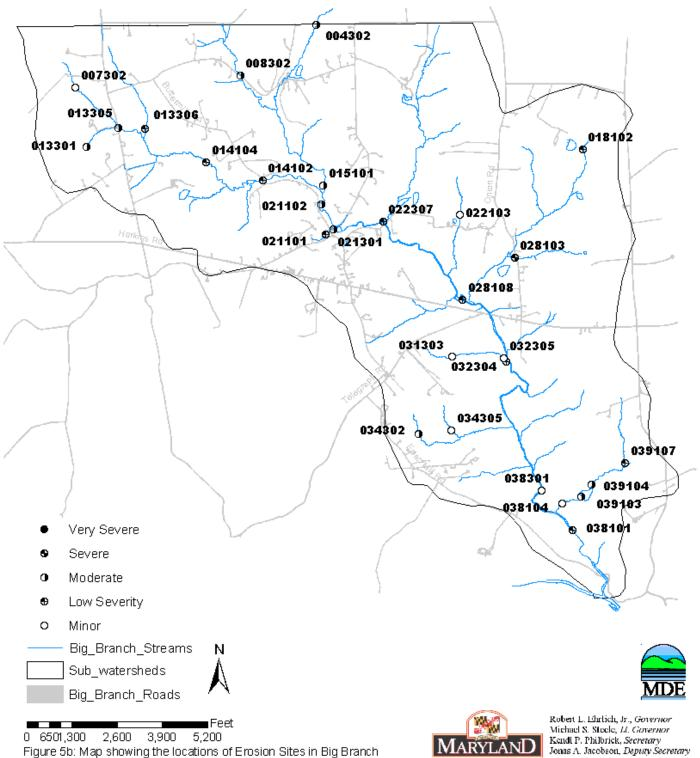
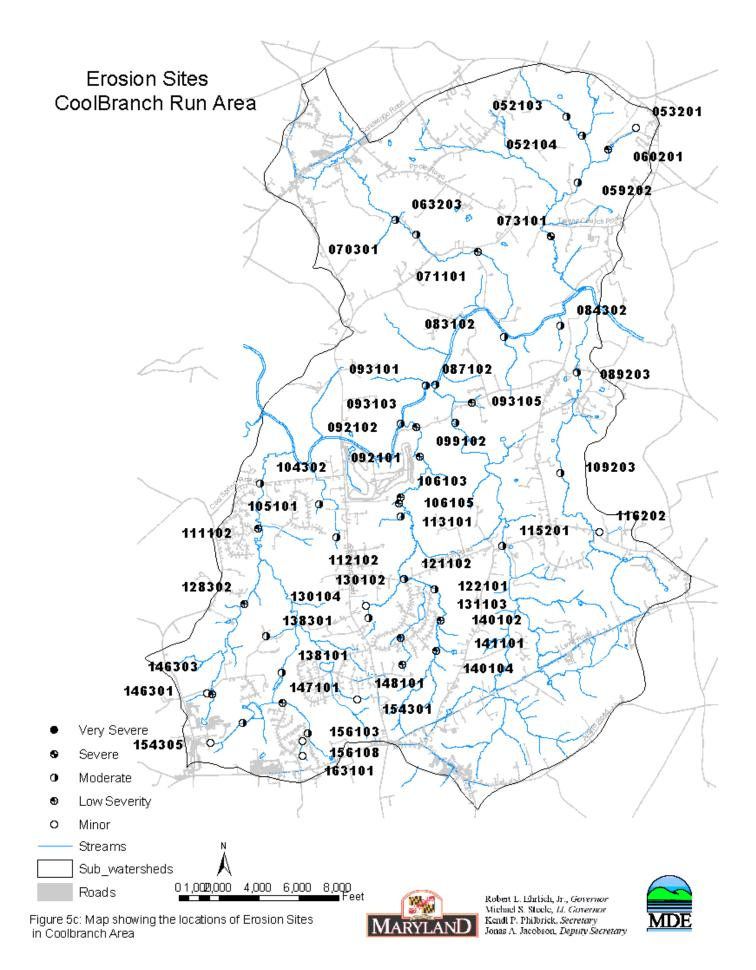


Figure 5b: Map showing the locations of Erosion Sites in Big Branch

20



Inadequate Buffers

Forests are the historically occurring ecosystem around Maryland streams and are very important for maintaining stream health in Maryland. Forested buffer areas along streams play a crucial role in increasing water quality, stabilizing stream banks, trapping sediment, mitigating floods, and providing the required habitat for all types of stream life, including fish. Tree roots capture and remove pollutants and excess nutrients from shallow flowing water, and their structure helps prevent erosion and slow down water flow, reducing sediment load and the risk of flooding. Shading from the tree canopy provides the cooler water temperatures necessary for most stream life, especially cold-water species like trout. In smaller streams such as those surveyed, terrestrial plant material falling into the stream is the primary source of plant food for stream life. Tree leaves provide seasonal, instant food for stream life, while fallen tree branches and trunks provide a more consistent, slow-release food source throughout the year. Tree roots and snags also provide necessary fish habitat. Maintaining healthy streams and forest buffers are important to reducing the nutrient and sediment loadings to the Chesapeake Bay.

While there is no single minimum standard for how wide a stream buffer should be in Maryland, for the purposes of this study a forest buffer is considered inadequate if it is less than 50 feet wide, measured from the edge of the stream. The severity of inadequate forest buffers is based on both the length and width of the site. Those sites over 1,000 feet long with no forest on either side of the stream rank as the most severe. Drainage ditches with little to no water in the entire ditch is considered less severe than a ditch with water. A fourth ranking, wetland potential, rates if there is a potential of creating a wetland. The rating is based on bank height and slope of the areas.

Survey crews identified 65 inadequate buffer sites with a total length of 72,125 feet (13.66 miles). The severity and location of inadequate buffer sites is shown in Figure 6b, and 6c. Eighteen of these sites are ranked as very severe or severe, while the other sites are moderate, of low severity, or minor (Figure 6a). Land use along the stream at inadequate buffer sites, were reported as mostly shrubs and small trees, lawn and pasture.

Any inadequate buffer site would benefit from the restoration of trees along both stream banks. For sites on agricultural land, farmers also may qualify for federal and state government financial incentives for allowing 50-foot forest buffers to grow on their farmland. Those sites that may have particular natural resource value are headwater streams, or those that form gaps in existing forested buffer areas.

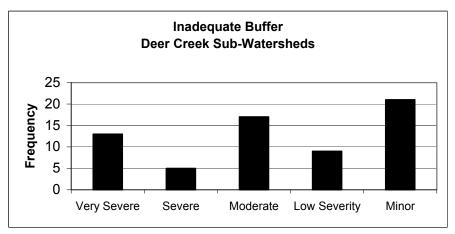


Figure 6a. Histograph showing the frequency of severity ratings given to inadequate buffer sites during the Deer Creek SCA survey.

Inadequate Buffers **Big Branch**

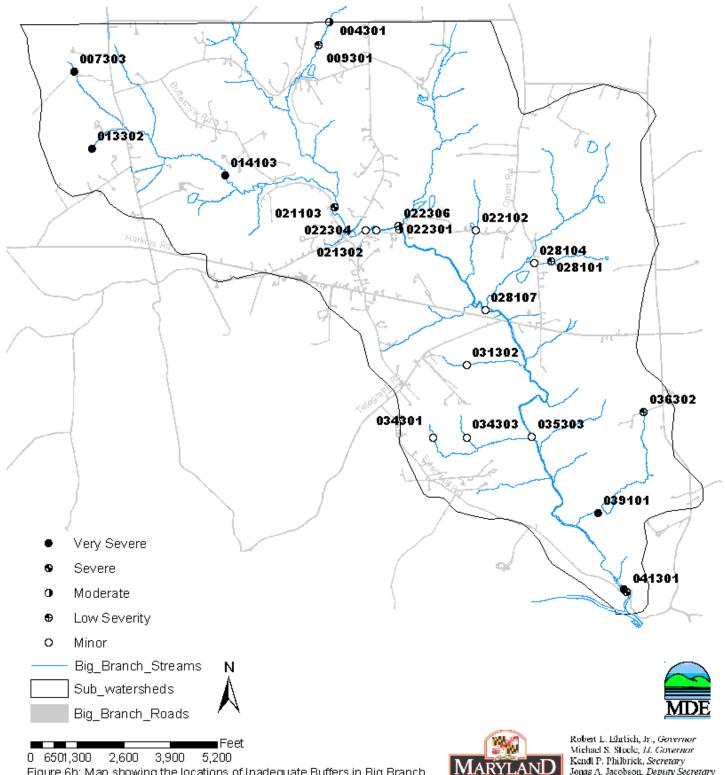
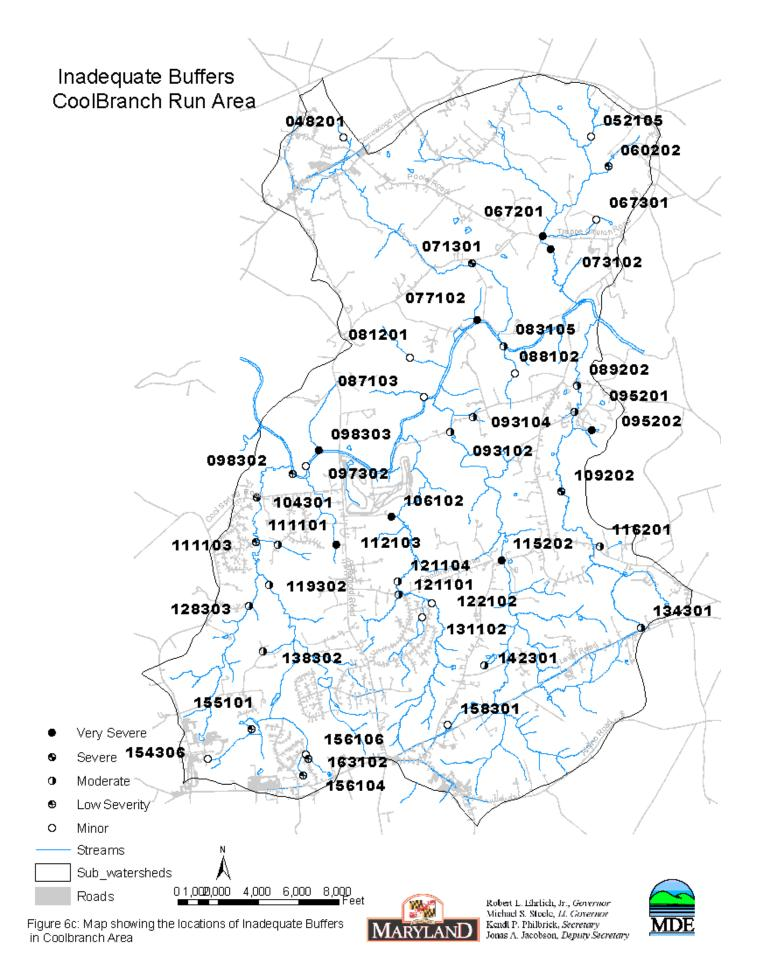


Figure 6b: Map showing the locations of Inadequate Buffers in Big Branch

Kendl P. Philbrick, Secretary Jonas A. Jacobson, Deputy Secretary



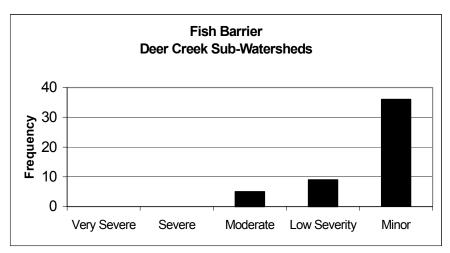
Fish Migration Barriers

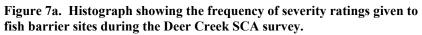
Fish migration barriers include anything in the stream that significantly interferes with the free, upstream movement of fish. Unimpeded fish passage is especially important for anadromous fish that live most of their lives in tidal waters but must migrate into non-tidal rivers and streams to spawn. Unobstructed upstream movement is also important for resident fish species, many of which also travel both up and down stream during different parts of their life cycle. In addition, without free fish passage, certain sections in a stream network become isolated from others. This becomes detrimental to species survival when a disturbance occurs in an isolated stretch of stream. A sediment discharge from a construction project, for example, or a sewage line break discharging into a small tributary can eliminate some or all of the fish species in an isolated stream stretch. With a fish blockage present, there is no avenue for fish to repopulate the inaccessible section. As a result, the disturbance will reduce diversity of the fish community in the area, and the remaining biological community may deviate from its natural balance and composition.

Fish blockages can be caused by man-made structures such as dams or road culverts and by natural features such as waterfalls or beaver dams. A structure becomes a blockage for fish if the stream water over or under it is too high, shallow, or fast. First, a vertical water drop such as a dam can be too high for fish to migrate over the obstacle. A vertical drop of 6 inches may cause a fish passage problem for some resident fish species, while anadromous fish can usually move through water drops of up to one foot, providing there is sufficient water flow and depth. Second, water too shallow for fish passage can occur in channelized stream sections or at road crossings, where the entire stream volume is spread over a large, flat area. Finally, a structure may be a fish blockage if the water is moving too fast through it for fish to swim through. This can occur at road crossings where the culvert pipe is placed at a steep angle, and the water moving through the pipe has a velocity higher than a fish's swimming ability.

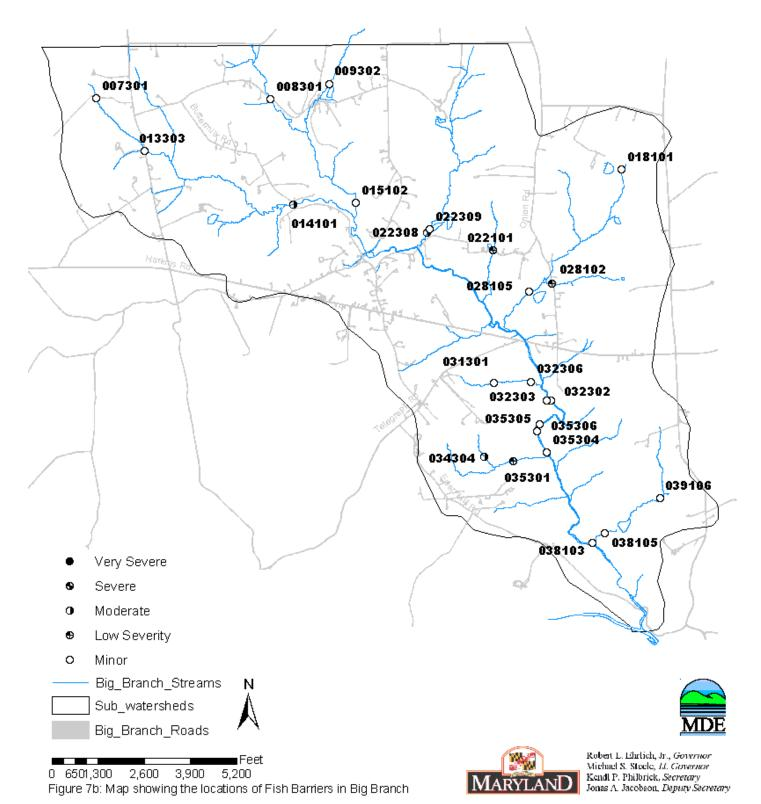
In restoration work, priority is given to removing fish barriers that will yield access to the greatest quality and quantity of upstream habitat per dollar spent. The mainstem is ideally kept as barrier-free as possible, allowing anadromous fish to migrate to spawn and a source of fish species for tributaries in the event of a disturbance. Restoration planning includes targeting barriers for removal that isolate entire tributaries, those that isolate significant portions of the upper tributary, and those that isolate quality fish habitat. The best restoration sites also are far from other existing fish barriers.

The Deer Creek SCA survey found 50 fish migration barriers. The locations of fish blockages are shown in Figure 7b and 7c. Fish barriers in this watershed are due natural falls (17), road crossings (15), beaver dams (2), and debris dams (12), instream ponds (2) and other causes (2). Five of these sites received a moderate rating. In Big Branch the barriers will be to resident fish, because of the dam at Eden Mill.

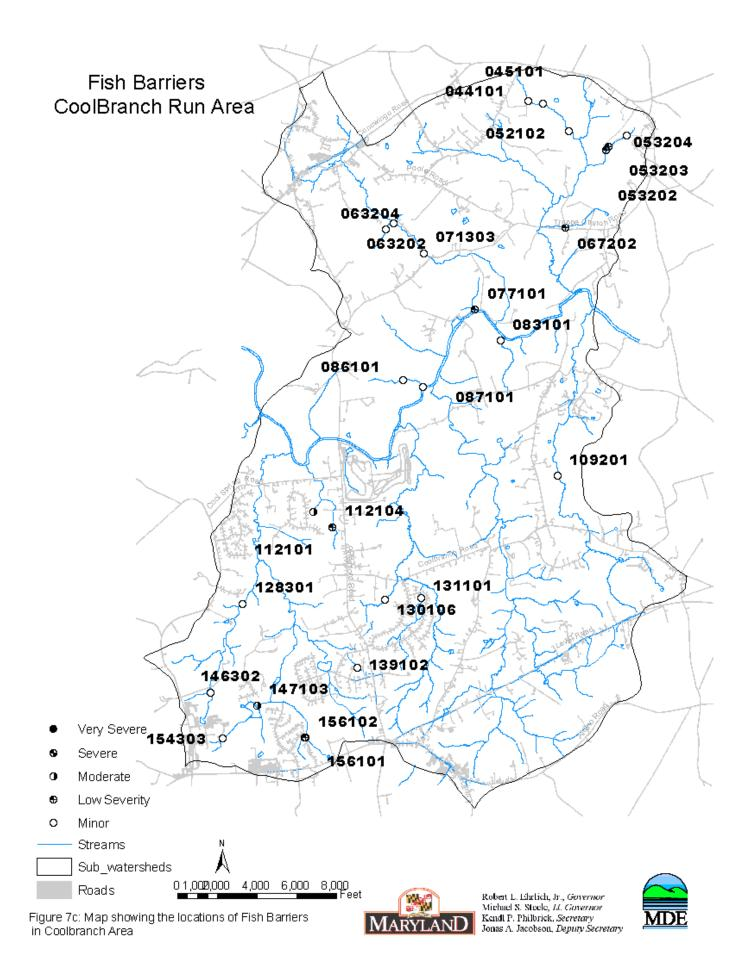




Fish Barriers Big Branch



28



Pipe Outfalls

Pipe outfalls include any pipes or small, constructed channels that discharge into the stream through the stream corridor. Pipe outfalls are considered a potential environmental problem in the survey because they can carry uncontrolled runoff and pollutants such as oil, heavy metals and nutrients to a stream system. The survey crew identified a total of 9 pipe outfalls. The severity and location of pipe outfall sites is shown in Figure 8b. All the pipe outfalls were located in the Coolbranch Run and Tobacco Run Sub-Watershed.

Six of the pipes had a discharge. All were clear with no odor. The pipes were rated as moderate. The remaining pipes did not have any discharge.

No immediate follow up actions were taken as part of this study to determine the source of the color coming from the pipe. In addition, we made no estimate of the amount of fluid released from the pipes.

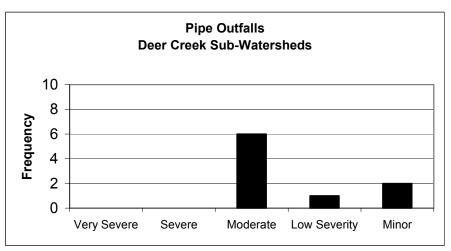
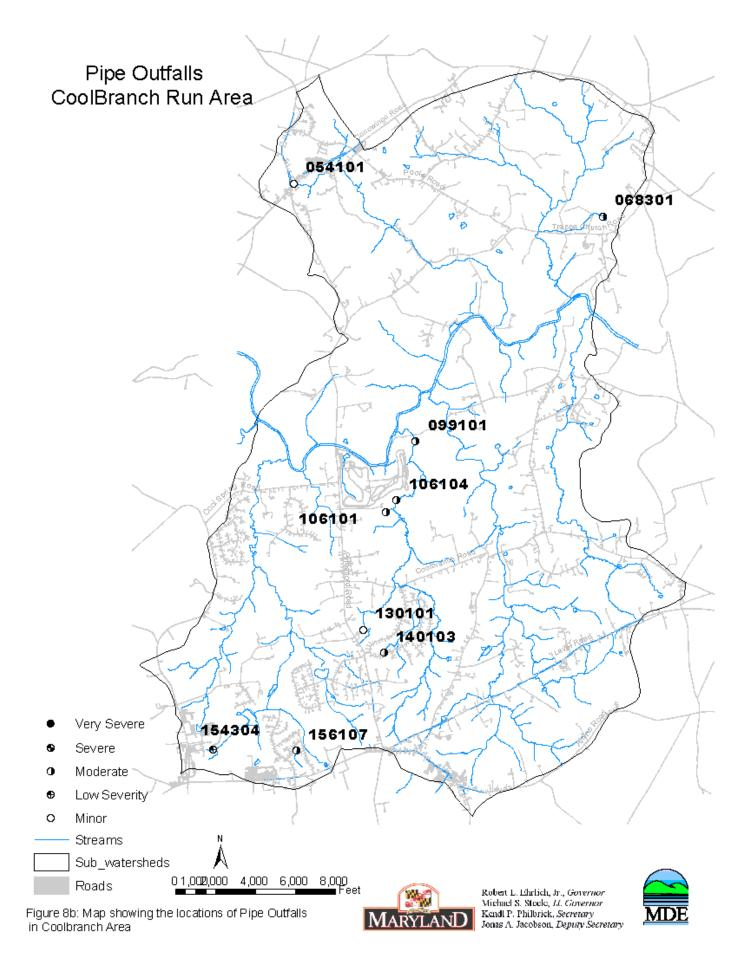


Figure 8a. Histograph showing the frequency of severity ratings given to pipe outfalls sites during the Deer Creek SCA survey.



Channel Alterations

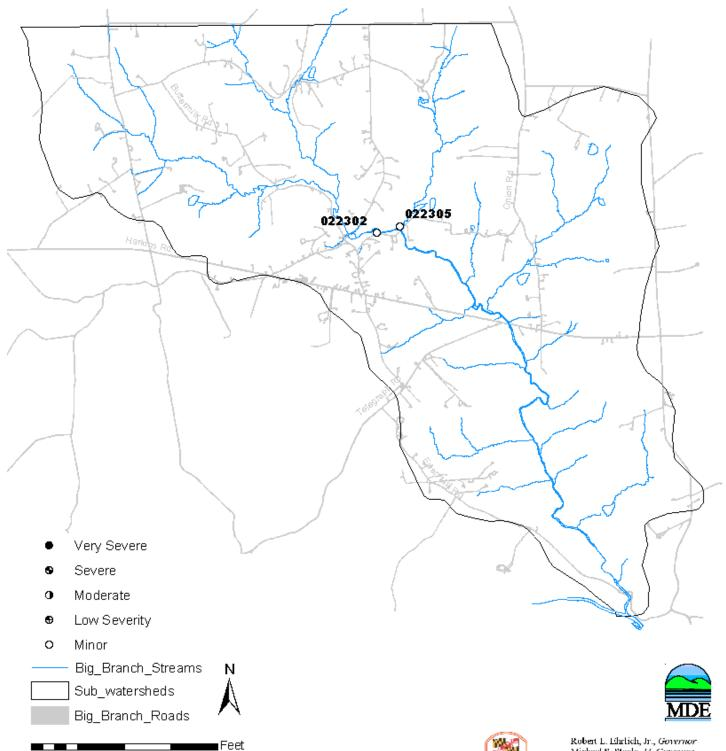
Channel alterations are sections where the stream's banks or channel are significantly altered from their naturally occurring structure or condition. These channelized streams are straightened, deepened, and/or the banks hardened using rock, gabion baskets or concrete over a significant length of stream (usually 100 feet or more). Most frequently, channels are altered to decrease the likelihood of flooding by increasing the stream velocity through an area, making stream channelization more common near development or roadways. On Maryland's Eastern Shore, earth channels also are created for drainage purposes.

For the purposes of this survey, there are two types of channel alternations *not* recorded. The first are tributaries where the entire stream branch is piped underground and storm drains replace the stream channel. While these stream sections are significantly altered, it is not possible to know precisely where this was done by walking the stream corridor. Secondly, crews do not specifically record road crossings unless a significant portion of the stream above or below the road is channelized.

Results of this survey show recognizably altered stream channels at 4 sites. The severity and location of channel alteration sites is shown in Figure 9a and 9b. The total length of stream affected by channelization is estimated to be 240 feet (0.05 miles). All the sites were rated as minor.

Restoring channel alteration sites can increase fish and wildlife habitat and may allow for more time for nutrient uptake in the waterway. In its simplest form, restoration for earth channels would include allowing vegetation and/or tree roots to stabilize the sediment along the channel, causing sinuosity to re-form naturally. This sinuosity may reform within the bed of the channelization or along its banks, depending on the site and the depth of the channel alteration.

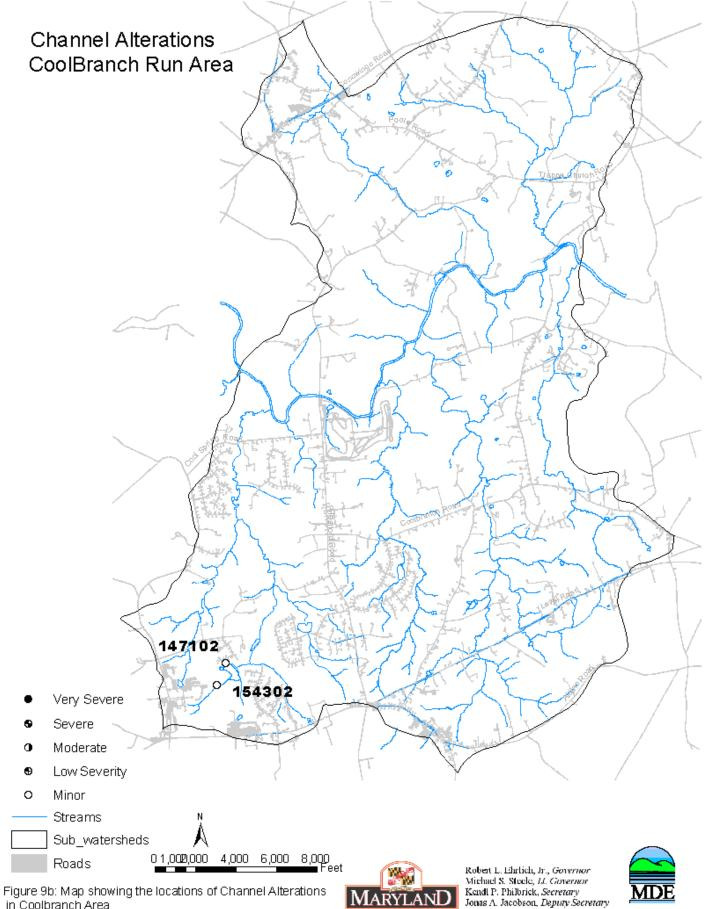
Channel Alterations Big Branch



0 6501,300 2,600 3,900 5,200 Figure 9a: Map showing the locations of Channel Alterations in Big Branch



Robert L. Ehrlich, Jr., Governor Michael S. Steele, IJ. Governor Kendl P. Philbrick, Secretary Jonas A. Jacobeon, Deputy Secretary



in Coolbranch Area

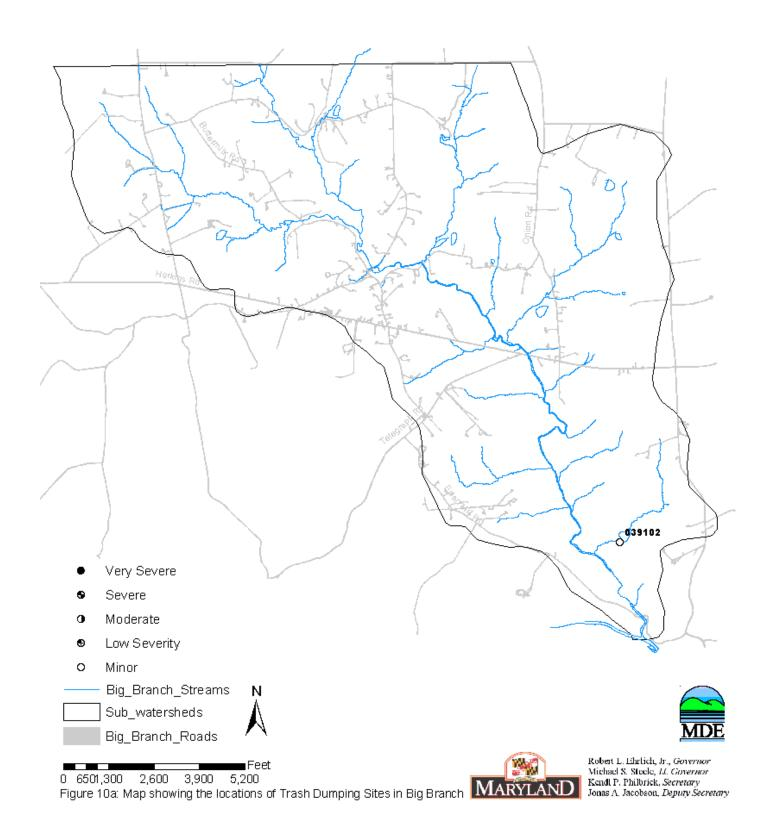


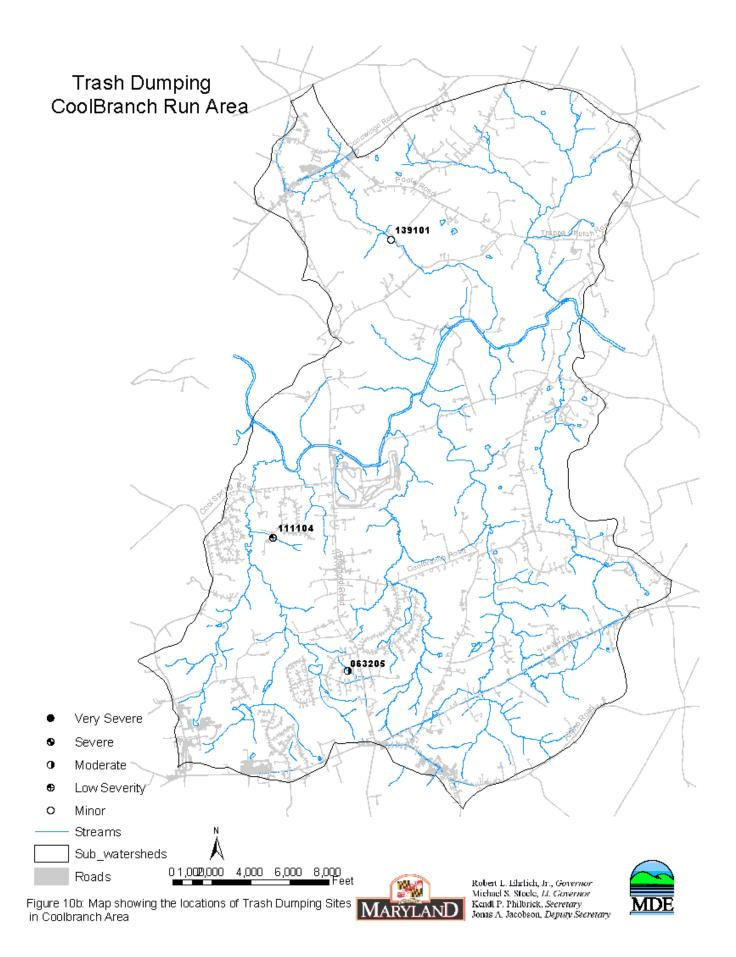
Trash Dumping

Trash dumping sites are places where large amounts of trash are inside the stream corridor; either as a site of deliberate dumping or as a place where trash tends to accumulate (often a result of storm drainage). Site severity rankings are based on size, contents of trash, and potential impact on the stream.

Survey crews found four trash dumping sites (Figure 10a, and 10b). Site 039102 was a dumping site for residential trash. It was given a minor severity rating. Site 063205 was residential trash. It was rated moderate in severity and had 5 truckloads if trash. Site 111104 was a dumping site for residential trash. It was given a low severity rating. Site 139101 had 1 truckload of metal barrels, and was given a minor severity rating.





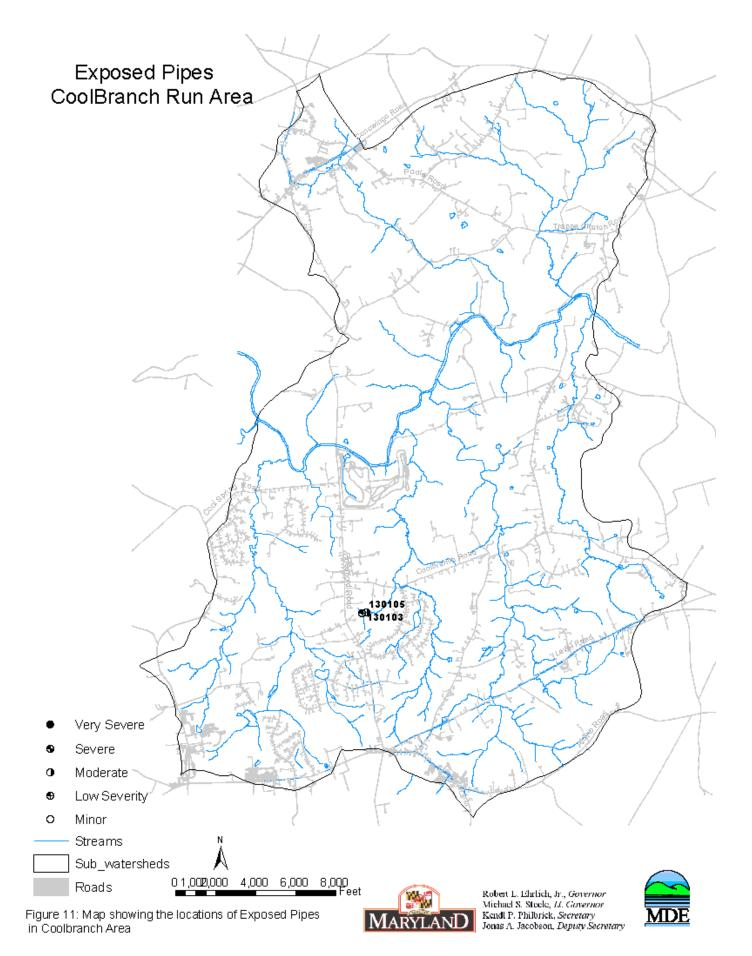


Exposed Pipes

Any pipes that are in the stream or along the stream's immediate banks that could be damaged by a high flow event are recorded as exposed pipes in the SCA survey. Exposed pipes include: 1) manhole stacks in or along the edge of the stream channel, 2) pipes that are exposed along the stream banks, 3) pipes that run under the stream bed and were exposed by stream down-cutting, and 4) pipes built over a stream that are low enough to be affected by frequent high storm flows. Exposed pipes do not include pipe outfalls, where only the open end of the pipe is exposed to the stream bed.

In urban areas, it is very common for pipelines and other utilities to be placed in the stream corridor. This is especially true for gravity sewage lines, which depend on the continuous downward slope of the pipeline to move sewage to a pumping station or treatment plant. Since streams flow through the lowest points of the local landscape, engineers often build sewage lines paralleling streams to collect sewage from adjacent neighborhoods. While the pipelines are stationary, streams migrate to different areas within the floodplain. Over time, this variance in stream location can expose previously buried pipelines, making them vulnerable to puncture by debris in the stream. Fluids in the pipelines can be discharged into the stream, causing a serious water quality problem.

Field crews observed 2 exposed pipes during the survey. One pipe was rated moderate in severity and the other was rated low severity. Locations of these sites are shown in Figure 11.

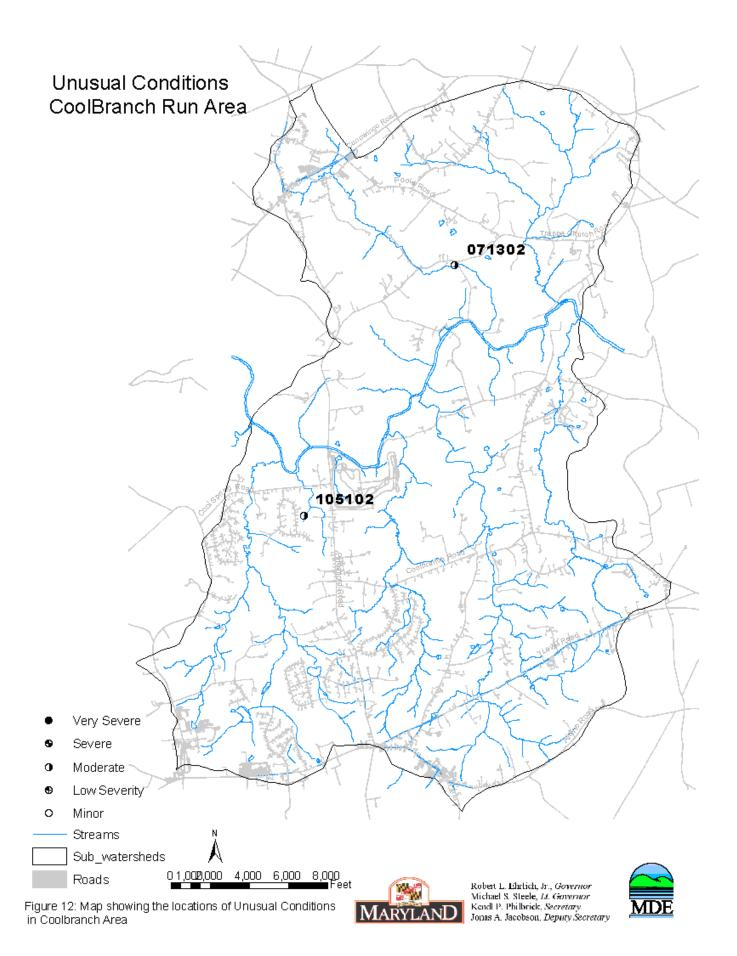


Unusual Conditions or Comments

Survey teams record unusual conditions or comments to note the location of anything out of the ordinary observed during the survey or to provide additional written comments on a specific problem site. The survey crew identified 2 unusual conditions and 4 comments. The severity and location of unusual condition sites is shown in Figure 12.

The first unusual condition was where there was a red iron colored area of the stream. The other site was where there was excess sediment downstream of were there were ATV tracks.

Comment sites include data on places where survey crews encountered a stream dried up, pond breach created heavily eroded and unstable banks, a drainage ditch, and at the Exposed pipe Site 130105, the pipe may no longer be in use.





Representative Sites

Representative sites are used to document the general condition of both in-stream habitat and the adjacent riparian corridor (including and up to 50 feet beyond the stream bank). The SCA survey's representative site evaluations are based on the habitat assessment procedures outlined in EPA's rapid bioassessment protocols (Plafkin, et. al., 1989), and they are very similar to the habitat evaluations of Maryland Save-Our-Stream's Heartbeat Program. At each representative site, the following 10 separate categories related to stream habitat health are evaluated:

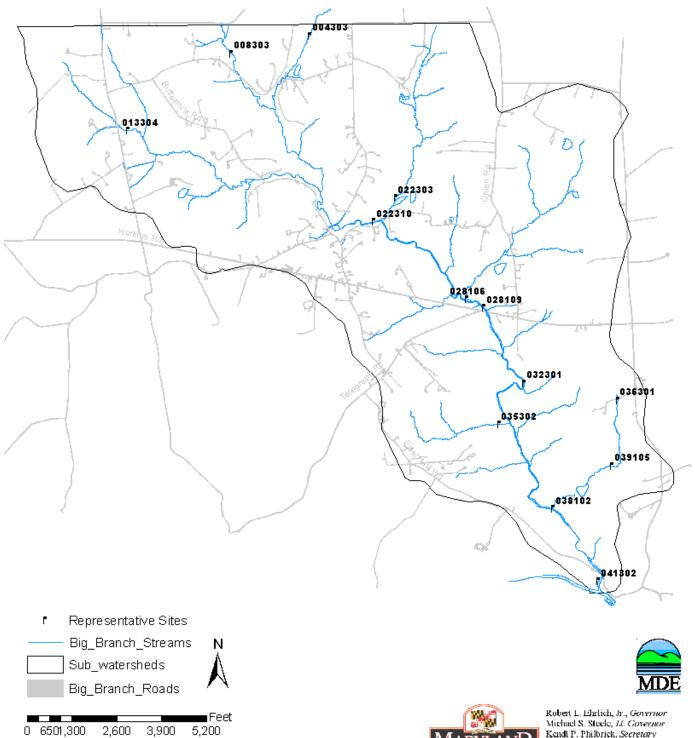
- * Attachment Sites for Macroinvertebrates
- * Shelter for Fish
- * Sediment Deposition
- * Channel Flow Status
- * Condition of Banks

- * Embeddedness
- * Channel Alteration
- * Velocity and Depth Regime
- * Bank Vegetation Protection
- * Riparian Vegetative Zone Width

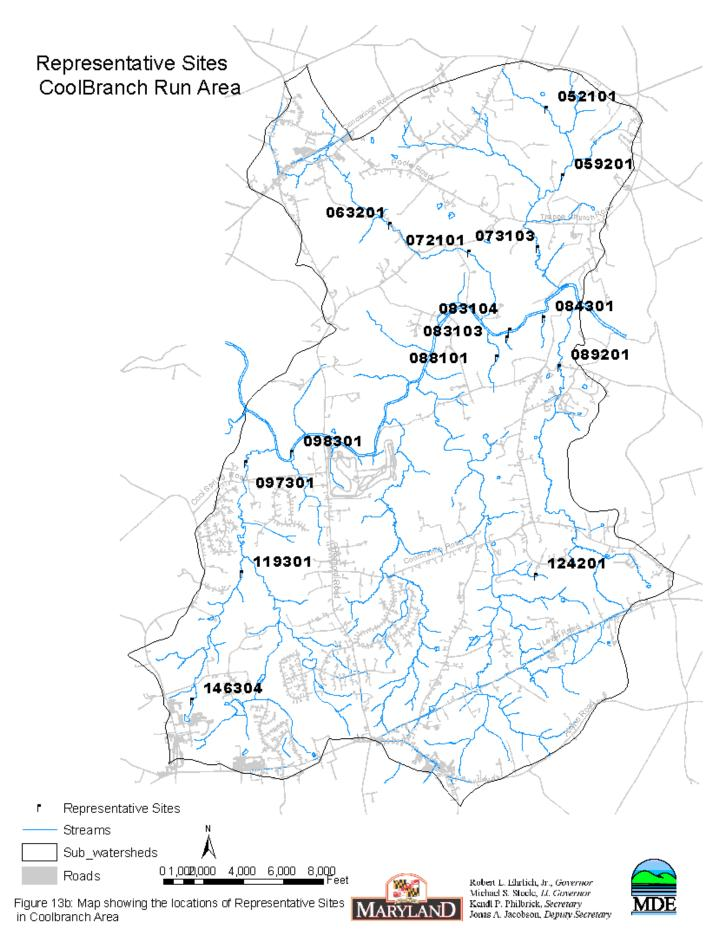
Under each category, field crews base a rating of optimal, suboptimal, marginal or poor on established grading criteria developed to reflect ideal wildlife habitat for rocky bottom streams. In addition to the habitat ratings, teams collect data on the stream's wetted width and pool depths at both runs and riffles at each representative site. Depth measurements are taken along the stream thalweg (main flow channel). At representative sites, field crews also indicate whether the bottom sediments are primarily silt, sand, gravel, cobble, boulder, or bedrock. Representative sites are located at approximately ¹/₂- to one-mile intervals along the stream. Survey crews evaluated 28 representative sites in the Deer Creek sub-watersheds.

Attachment sites for macroinvertebrates rated mostly optimal to suboptimal. Embeddedness was found to be mostly suboptimal. The bottom of some streams were covered in sand or silt. Shelter for fish was varied from stream to stream and even locations on the same stream. Channel Alteration rates the amount of man-made changes to the stream channel. Only three of the representative sites indicate that there was some alteration to the channel. There was some sediment deposition at the some of the representative sites but most were found to be optimal or suboptimal. The condition of the banks were rated to be mostly optimal or suboptimal. There were a few areas of erosion but these were small. For riparian vegetative zone width the sites were, the areas were forested. There were areas where the rating was marginal or poor.

Representative Sites Big Branch



Michael S. Steele, *H. Governor* Kendl P. Philbrick, *Secretary* Jonas A. Jacobson, *Deputy Secretary*



DISCUSSION

The results of the Deer Creek SCA survey list, summarize, and show the location of the observable environmental problems along the stream corridor network in this watershed. Each potential problem site has a corresponding ranking for severity, correctibility, and access and a photograph of the site. The data from this effort can be used to target future restoration efforts. After this list of potential problem sites is compiled and distributed, county planners, resource managers, and others can initiate a dialog to cooperatively set the direction and goals for the watersheds' management and plan future restoration work at specific problem sites. In addition, this data can be combined with other GIS data and local information to prioritize areas for restoration.

The GIS and attribute data for the sites described in the SCA survey can be combined with other existing GIS datasets to even further prioritize areas for restoration. Projects can be further targeted to restoring areas where rare or threatened species, gaps in continuous forest or the state's Green Infrastructure, or quality fish and wildlife habitat are found. In addition, sites can be prioritized for restoration based on their location in headwater areas, streams that deposit directly into the Chesapeake Bay, areas of specific local interest, or sites where the surrounding land use is particularly suited to restoration projects.

As mentioned earlier, the Maryland Department of Environment has formed a partnership with Harford County to develop a Watershed Restoration Action Strategy (WRAS) for the Deer Creek watershed. Results from this survey will be combined with other GIS data and local information about the area to help establish priorities for the types and location of restoration projects that will be pursued in the watershed in the future. The value of the present survey is its help in placing individual stream problems into their watershed context and its potential common use among resource managers and land-use planners to cooperatively and consistently prioritize future restoration work. Results of the present survey will be given to the Deer Creek Watershed WRAS committee, which is developing a Watershed Restoration Action Strategy for the Deer Creek. Information on the Watershed Action Strategy can be found on the Department of Natural Resources' website (www.dnr.maryland.gov/wras).

REFERENCES

Bruckler, R., Ellis, K. 2006. Deer Creek Watershed Characterization Maryland Department of Environment Baltimore MD.

Hosmer, A.W. 1988. MaryPIRG'S Streamwalk manual. Univ. of Maryland, College Park.

Maryland Clean Water Action Plan. 1998. Maryland Department of Natural Resources, Annapolis. MD. Web address is http://misdata/cwap/index.html

Maryland Department of Planning. Land use data. 2000.

Maryland Clean Water Action Plan. 1998. Maryland Department of Natural Resources, Annapolis. MD. Available at <u>http://www.dnr.maryland.gov/cwap/index.html</u>

Maryland Save Our Streams (SOS). 1970. Conducting a stream survey. Maryland Department of Natural Resource's Adopt-A-Stream Program. Annapolis, MD.

Natural Resources Conservation Service (NRCS). 1998. Stream visual assessment protocols. National Water and Climate Center Technical Note 99-1.

Plafken, J., M. T. Barbour, K. D. Porter, S. K. Gross and R. M. Hughes. 1989. Rapid bioassessment protocols for use in streams and rivers. U.S. Environmental Protection Agency (EPA), Office of Water, EPA/444/4-89-001.

Primrose, N. 2006.Report on Nutrient Synoptic Surveys in the Deer Creek Watershed Maryland Department of Environment Baltimore MD.

United States Environmental Protection Agency EPA (USEPA), 1992. Streamwalk Manual. Water Division Region 10, Seattle WA. EPA 910/9-92-004.

Yetman, K.T, 2001. *Stream corridor assessment survey – survey protocols*. Maryland Department of Natural Resources, Annapolis. MD.

Yetman, K. T., D. Bailey, C. Buckley, P. Sneeringer, M. Colosimo, L. Morrison and J. Bailey. 1996. *Swan Creek watershed assessment and restoration*. Proceedings Watershed '96. June 8 -12, 1996 Baltimore, MD. Prepared by Tetra Tech Inc. under contract to EPA.

ACKNOWLEDGEMENTS

Without the hard work and dedication of the Maryland Conservation Corps, this survey would not have been possible. The crew chief during the survey was Margit Pruett. The crewmembers were Matt Hansen, Marc Bubar, Sarah Kleven, Amy Ward and Ryan McGlaughlin.

Appendix A: Listing of sites by site number

Site	Problem	Severity	Correctability	Access	X-Coord	Y-Coord	Stream
004301	Inadequate Buffer	3	1	3	444299.79008	228182.69363	
004302	Erosion	3	3	3	444299.55054	228180.86695	Big Branch
004303	Representative Site				444250.84777	228082.05564	Big Branch
007301	Fish Barrier	5	3	1	442149.88266	227727.90307	Big Branch
007302	Erosion	5	2	2	442193.92527	227627.56162	Big Branch
007303	Inadequate Buffer	1	3	3	442137.47556	227761.81302	Big Branch
008301	Fish Barrier	5	1	1	443635.88282	227721.78360	Big Branch
008302	Erosion	3	3	3	443631.72038	227732.45119	Big Branch
008303	Representative Site				443559.79270	227924.52490	Big Branch
009301	Inadequate Buffer	4	1	2	444203.78882	227991.67380	Big Branch
009302	Fish Barrier	5	1	3	444136.40120	227850.14785	Big Branch
013301	Erosion	3	2	1	442288.51255	227108.02846	Big Branch
013302	Inadequate Buffer	1	3	1	442288.51255	227108.02846	Big Branch
013303	Fish Barrier	5	3	1	442557.49504	227272.64309	Big Branch
013304	Representative Site				442647.29796	227244.15654	Big Branch
013305	Erosion	3	3	3	442564.61134	227273.97016	Big Branch
013306	Erosion	4	2	3	442802.38340	227264.33332	
014101	Fish Barrier	3	4	1	443834.38792	226817.98873	Big Branch
	Erosion	4	3	3	443828.77132	226817.59357	Big Branch
014103	Inadequate Buffer	1	4	3	443419.61084	226883.04268	Big Branch
	Erosion	4	4	3	443335.32716	226972.51225	Big Branch
	Erosion	3	3	3	444357.52589	226770.92199	-
	Fish Barrier	5	2	3	444365.92047	226828.17324	Big Branch
018101	Fish Barrier	5	1	2	446636.17863	227118.79363	
018102	Erosion	4	3	2	446626.81145	227089.76322	
	Erosion	4	2	2	444380.71761	226339.38258	
021102	Erosion	3	3	2	444339.93085	226609.45079	Big Branch
021103	Inadequate Buffer	2	3	2	444339.52285	226609.87436	-
021301	Erosion	3	4	3	444446.92364	226386.84802	-
021302	Inadequate Buffer	5	1	1	444602.86561	226419.55711	Big Branch
022101	Fish Barrier	4	3	2	445541.61743	226426.92992	Big Branch
022102	Inadequate Buffer	5	3	2	445539.75215	226417.67856	Big Branch
022103	Erosion	5	3	2	445553.19996	226514.16202	Big Branch
022301	Inadequate Buffer	5	5	1	444699.26212	226417.52998	Big Branch
022302	Channel Alteration	5	5	1	444699.26212	226417.52998	Big Branch
022303	Representative Site				445008.90874	226649.90169	Big Branch
022304	Inadequate Buffer	3	4	1	444891.44540	226426.95466	Big Branch
022305	Channel Alteration	5	3	1	444889.91685	226469.97709	Big Branch
022306	Inadequate Buffer	3	3	1	444880.86032	226458.22756	Big Branch
022307	Erosion	4	3	2	444880.86032	226458.22756	Big Branch
022308	Fish Barrier	3	3	1	444977.27986	226575.51363	Big Branch
022309	Fish Barrier	5	1	1	444998.24815	226607.36452	Big Branch
022310	Representative Site				444816.22836	226437.52407	Big Branch
028101	Inadequate Buffer	4	3	2	446176.29310	226153.92494	Big Branch
028102	Fish Barrier	4	5	2	446039.48954	226140.05116	
028103	Erosion	2	4	4	446030.99441	226140.24319	
028104	Inadequate Buffer	5	3	2	446031.89871	226140.17864	Big Branch
	Fish Barrier	5	2	3	445847.33050	226068.21585	Big Branch
028106	Representative Site				445637.64703	225755.50600	
028107	Inadequate Buffer	5	2	3	445619.80571	225741.36260	-
028108	Erosion	4	3	3	445578.63590	225768.98891	Big Branch

Site	Problem	Severity	Correctability	Access	X-Coord	Y-Coord	Stream
028109	Representative Site				445786.72708	225679.29676	
031301	Fish Barrier	5	2	3	445542.39643	225291.16554	Big Branch
031302	Inadequate Buffer	5	2	1	445460.38366	225271.64240	Big Branch
	Erosion	5	2	1	445481.58002	225278.07875	Big Branch
032301	Representative Site				446139.11985	225015.17422	Big Branch
032302	Fish Barrier	5	2	4	446033.82174	225137.09048	Big Branch
032303	Fish Barrier	5	3	4	445992.96640	225137.58252	Big Branch
032304	Erosion	4	2	4	445958.35841	225230.32801	Big Branch
032305	Erosion	5	2	3	445938.38907	225257.83279	Big Branch
032306	Fish Barrier	5	3	4	445864.16465	225301.02059	Big Branch
034301	Inadequate Buffer	5	2	2	445175.93658	224659.01828	Big Branch
034302	Erosion	3	4	3	445194.98614	224597.04258	Big Branch
034303	Inadequate Buffer	5	1	2	445461.01759	224661.66302	Big Branch
	Fish Barrier	3	4	3	445465.18536	224654.35062	Big Branch
034305	Erosion	5	1	2	445480.33939	224630.55685	Big Branch
035301	Fish Barrier	4	2	2	445711.85472	224622.09957	Big Branch
035302	Representative Site				445918.80854	224650.07705	
035303	Inadequate Buffer	5	1	2	446014.32481	224665.61870	
035304	Fish Barrier	5	1	2	445997.96374	224692.76516	Big Branch
	Fish Barrier	5	2	4	445913.72884	224878.83889	Big Branch
035306	Fish Barrier	5	2	4	445935.87764	224935.61910	Big Branch
	Representative Site				446963.20619	224862.96425	Big Branch
	Inadequate Buffer	4	1	1	446962.74408	224875.13136	
	Erosion	4	3	4	446535.08125	223758.63933	-
	Representative Site				446396.04084	223903.34069	-
	Fish Barrier	5	2	4	446388.93438	223918.67665	-
038104	Erosion	5	2	4	446450.22731	223990.10409	Big Branch
038105	Fish Barrier	5	2	4	446491.09423	224003.17918	-
038301	Erosion	5	4	4	446267.29985	224101.38051	
039101	Inadequate Buffer	1	3	3	446573.98744	224018.16542	Big Branch
039102	Trash Dumping	5	2	3	446614.68821	224013.82270	-
039103	Comment				446614.68821	224013.82270	Big Branch
039103	Erosion	3	3	3	446615.18315	224046.96142	Big Branch
039104	Erosion	3	3	3	446705.57000	224157.51181	Big Branch
039105	Representative Site				446915.86207	224283.60716	Big Branch
039106	Fish Barrier	5	2	3	446965.60902	224302.22850	Big Branch
039107	Erosion	4	3	2	446997.99381	224342.32268	Big Branch
	Inadequate Buffer	1	2	1	446795.37833	223373.33114	Big Branch
	Inadequate Buffer	2	2	1	446815.83334	223353.28162	Big Branch
041302	Representative Site				446796.47785	223266.30565	Big Branch
044101	Fish Barrier	5	3	2	466490.73935	220231.27176	Hollands Branch
	Fish Barrier	5	1	3	466713.06199		Hollands Branch
	Inadequate Buffer	5	1	1	463650.00061		Hopkins Branch
052101	Representative Site				466971.46743		Hollands Branch
	Fish Barrier	5	3	3	467113.83474		Hollands Branch
052103	Erosion	3	2	3	467027.54130		Hollands Branch
052104	Erosion	3	3	3	467266.03495		Hollands Branch
	Inadequate Buffer	5	1	2	467396.75281		Hollands Branch
053201	Erosion	5	2	3	468084.97371		Hollands Branch
	Fish Barrier	5	1	1	468006.66189		Hollands Branch
053203	Fish Barrier	4	1	1	467730.23196		Hollands Branch

Site	Problem	Severity	Correctability	Access	X-Coord	Y-Coord Stream
053204	Fish Barrier	4	2	2	467691.90965	219475.96322 Hollands Branch
054101	Comment				462938.90859	219028.18404 Hopkins Branch
054101	Pipe Outfall	5	1	1	462939.11788	219028.43589 Hopkins Branch
059201	Representative Site				467218.94994	218968.67014 Hollands Branch
059202	Erosion	3	5	4	467193.28159	218935.26233 Hollands Branch
060201	Erosion	4	3	2	467658.38695	219432.99429 Hollands Branch
060202	Inadequate Buffer	4	3	4	467658.95522	219351.78583 Hollands Branch
063201	Representative Site		-		464593.04615	218227.34557 Hopkins Branch
063202	Fish Barrier	5	1	2	464421,96141	218355.33232 Hopkins Branch
063203	Erosion	3	2	2	464411.24904	218357.25791 Hopkins Branch
063204	Fish Barrier	5	2	2	464305.90267	218251.96328 Hopkins Branch
063205	Trash Dumping	3	3	3	463870.72310	211508.47712 Tobacco Run
067201	Inadequate Buffer	1	1	1	466671.39828	218301.12494 Hollands Branch
067202	Fish Barrier	4	3	1	467059.57460	218288.08482 Hollands Branch
067301	Inadequate Buffer	5	1	1	467481.85149	218550.94957 Hollands Branch
068301	Pipe Outfall	3	3	3	467655.12085	218527.13355 Hollands Branch
070301	Erosion	3	3	1	464729.57919	218143.68486 Hopkins Branch
070301	Erosion	4	2	3	465667.31277	217877.18468 Hopkins Branch
071301	Inadequate Buffer	2	2	1	465599.47896	217888.33233 Hopkins Branch
071301	Unusual Condition	3	5	1	465560.41987	217866.29864 Hopkins Branch
071302	Fish Barrier	5	1	1	464887.45059	217889.99460 Hopkins Branch
072101	Representative Site	5			465792.04268	217803.93013 Hopkins Branch
072101	Erosion	2	4	2	466780.54884	218108.47110 Hollands Branch
073101		1	3	2	466781.19913	218102.20560 Hollands Branch
	Inadequate Buffer	1	5	2	466844.18046	217876.59696 Hollands Branch
073103	Representative Site	4	3	2	465674.83647	217021.72943 Unnamed Trib 4
077101 077102	Fish Barrier	4	2	2	465673.27741	217021.72943 Onnamed Trib 4 217030.92692 Unnamed Trib 4
081201	Inadequate Buffer	5	1	2	464656.32075	216451.87260 Unnamed Trib 3
081201	Inadequate Buffer Fish Barrier	5	2	3	466072.09200	216543.72959 Unnamed Trib 6
083101		0 3	3	3	466075.04714	216579.63395 Unnamed Trib 6
083102	Erosion Representative Site	5	5	5	466373.00890	216490.71716 Unnamed Trib 7
083103	Representative Site Representative Site				466413.83765	216618.70284 Deer Creek
083104	Inadequate Buffer	3	2	2	466068.47089	216629.61201 Deer Creek
083103	Representative Site	5	2	2	466932.99452	216800.84386 Unnamed Trib 8
	Erosion	3	4	4	466931.21972	216745.03053 Unnamed Trib 8
086101	Fish Barrier	5	3	2	464573.04894	215941.79283 Unnamed Trib 2
		5	2	3	464875.30353	215828.35328 Unnamed Trib 2
087101	Fish Barrier	3	4	2	464873.47803	215835.31261 Unnamed Trib 2
087102	Erosion	5	3	2	464869.85979	215852.41623 Unnamed Trib 2
087103	Inadequate Buffer	5	3	2	466217.43784	216200.73656 Unnamed Trib 6
088101	Representative Site	5	2	3		
088102	Inadequate Buffer	Э	2	3	466242.60707	216219.69290 Unnamed Trib 6
089201	Representative Site	2	2	0	467169.12873	216056.18288 Graveyard Creek
089202	Inadequate Buffer	3	2	2	467182.30919	216030.45175 Graveyard Creek
089203	Erosion	3	3	2	467182.39837	216030.37325 Graveyard Creek
092101	Erosion	4	4	3	464737.99462	215202.23827 CoolBranch Run
092102	Erosion	3	4	3	464499.31787	215245.32701 Deer Creek
093101	Erosion	3	3	3	465019.62916	215845.45176 Mill Brook
093102	Inadequate Buffer	3	3	3	465263.54681	215328.56053 Mill Brook
093103	Erosion	3	4	3	465321.72978	215265.78809 Mill Brook
093104	Inadequate Buffer	3	3	2	465607.40374	215557.12024 Mill Brook
093105	Erosion	4	2	2	465584.67432	215571.31104 Mill Brook

08201 Inadequate Buffer 1 467141 51788 21582 4.3801 (Graveyard Creek 085020 Inadequate Buffer 1 3 1 46740 5.7233 215830 6.8239 Graveyard Creek 087010 Representative Site 1 462333 (Sole) 21459 Graveyard Creek 089301 Representative Site 463083 7708 214740.8523 (Dec Creek 089301 Representative Site 463083 7708 214740.8523 (Dec Creek 089301 Inadequate Buffer 5 2 3 463080.87342 214815.3082 (Dec Creek 089301 Representative Site 463083 77082 (21687.4115.1126) CoolBranch Run 104301 099101 Pipe Outfall 3 1 448428.2022 214337.8220 Tobacco Run 104302 Erosion 3 3 462342.8202 21474.76073 (CoolBranch Run 104302 Erosion 3 3 46347.1767 214002.86211 (CoolBranch Run 105102 Insadequate Buffer 1 2 2 44437.418778 21402.8737 (CoolBranch Run 106102 Frosion 4 <	Site	Problem	Severity	Correctability	Access	X-Coord	Y-Coord	Stream
095202 Inadequate Buffer 1 3 1 467409.5723 215360.64223 214593.2330 Tobaco Run 097302 Inadequate Buffer 4 3 3 46283.10504 214593.25600 Deer Creek 098301 Representative Site 45308.77508 214740.65223 Deor Creek 098301 Inadequate Buffer 5 2 3 463282.26617 215046.50254 Unnamed Trib 1 099102 Frosion 4 3 464324.262023 214337.82620 Tobaco Run 104301 Inadequate Buffer 2 3 462342.262023 214337.82620 Tobaco Run 104302 Frosion 3 3 462347.82622 21402.82611 CoolBranch Run 106101 Frosion 3 3 2 46437.97678 214002.82611 CoolBranch Run 106102 Pipe Outfall 3 3 2 464437.71678 21402.8271 CoolBranch Run 106102 Pipe Outfall 3 3 2 464438.77647								
097301 Representative Site 462383.10604 214593.31330 Tobacco Run 097302 Inadequate Buffer 4 3 462884.08706 214966.52560 Deor Creek 098301 Representative Site 463080.87744 214916.63882 Deor Creek 098303 Inadequate Buffer 5 2 3 463080.87744 216945.02544 Deor Creek 098303 Inadequate Buffer 1 3 464782.28820 214744.76073 <coolbranch run<="" td=""> 099101 Pice Outfall 3 1 446782.26822 214373.88200 Tobacco Run 104301 Inadequate Buffer 2 3 3 465249.62023 214397.88200 Tobacco Run 105101 Erosion 3 3 2 444347.71678 214015.20940 Unmamed Trib 5 105102 Inusual Condition 3 1 2 244379.0074 214035.32466 CoolBranch Run 106102 Frosion 4 2 3 464487.00833 214126.35103 CoolBranch Run <</coolbranch>			1	3	1	467409.57233		
097302 Inadequate Buffer 4 3 3 462884.08706 214696.52560 Deer Creek 098302 Inadequate Buffer 5 2 3 463088.77508 214740.65223 Deer Creek 098302 Inadequate Buffer 1 3 463282.88617 215045.5024 Deer Creek 098102 Ercsion 4 3 3 464782.28620 214747.47673 CoolBranch Run 099102 Ercsion 4 3 3 462342.62022 214337.86207 Tobacco Run 104302 Ercsion 3 3 462349.62023 214397.86207 Tobacco Run 105101 Ercsion 3 3 246327.4762 214005.20817 CoolBranch Run 106102 Inadequate Buffer 1 2 246437.007762 214005.20821 CoolBranch Run 106102 Inadequate Buffer 1 2 46437.0373.62621 CoolBranch Run 106104 Pipe Outfall 3 2 464487.0482 214126.537183 CoolBran	097301					462383.10504		-
08301 Representative Site 463008.77608 214740.68223 Deer Creek 084301 nadequate Buffer 5 2 3 46308.07344 214815.63882 Deer Creek 089301 nadequate Buffer 1 3 464302.58550 215087.14153 CoolBranch Run 099102 Erosion 4 3 464324.26202 214374.76073 CoolBranch Run 104301 nadequate Buffer 2 3 462342.62023 214397.88620 Tobacoc Run 104301 Inadequate Buffer 3 3 462342.62023 214397.88620 Tobacoc Run 105102 Inusual Condition 3 1 2 46437.71678 214015.20440 Unnamed Trib 5 106102 Inadequate Buffer 1 2 464347.01633 214126.53103 CoolBranch Run 106102 Inadequate Buffer 2 3 464487.00833 214126.53103 CoolBranch Run 106102 Inadequate Buffer 2 1 466344.0188 214424.05503 Granch Run <td></td> <td></td> <td>4</td> <td>3</td> <td>3</td> <td>462884.08706</td> <td>214696.52560</td> <td>Deer Creek</td>			4	3	3	462884.08706	214696.52560	Deer Creek
D98302 Inadequate Buffer 5 2 3 463080.87344 214815.63882 Deer Creek 099101 Pice Outfall 3 1 3 464322.8562 216346.60254 Unnamed Trib 1 099101 Pice Outfall 3 1 3 464322.8520 214337.82620 Tobacco Run 104302 Erosion 3 3 462324.62023 214337.82620 Tobacco Run 105101 Erosion 3 3 463249.62423 214015.20940 Unnamed Trib 5 106101 Erosion 3 3 2 464347.71678 214028.2482 CoolBranch Run 106102 Erosion 4 2 3 4644347.71678 214028.2482 CoolBranch Run 106103 Erosion 4 2 3 4644347.90333 214426.35708 CoolBranch Run 106104 Pipe Outfall 3 3 2 464514.80648 214187.04927 CoolBranch Run 106105 Erosion 4 2 466930.5						463088.77508	214740.65223	Deer Creek
098303 Inadequate Buffer 1 3 463282.86517 215046.50254 Unnamed Trib 1 099102 Erosion 4 3 1 464402.35350 215087.4152.0087.4152.0087.4153.0087.41453.0087.4153.0087.4153.0087.4153.0087.41453.0087.4153.0087.41453.0087.41453.0087.4153.0087.41453.0087.41453.0087.41453.0087.41453.0087.41453.0087.41453.0087.41453.0087.41453.4153.0087.41453.0087.41453.0087.41453.4145.4108.0087.41453.0087.41453.41453.0087.41453.41453.0087.41453.41453.0087.41453.41453.0087.41453.41453.0087.41453.41453.0087.41453.41453.0087.41453.41453.0087.41453.41453.0087.41453.41453.0087.41453.41453.0087.41453.41453.0087.41453.41453.0087.41453.41453.0087.41453.41453.0087.41453.41453.0087.41453.41453.0087.41453.41453.41453.41453.0087.41453.411111111.414542443.4145453.414543.4145453.414543.4145453.41453.41453			5	2	3	463080.87344	214815.63882	Deer Creek
099101 Pipe Outfail 3 1 3 464802.35350 215087.14153 CoolBranch Run 099101 Erosion 4 3 3 462422.6202 21474.7607 CoolBranch Run 104301 Inadequate Buffer 2 3 3 462342.62023 214337.82620 Tobacco Run 105101 Erosion 3 3 462342.62023 214337.82620 Tobacco Run 105102 Unsual Condition 3 1 2 46347.71678 214002.86211 CoolBranch Run 106102 Inadequate Buffer 1 2 464470.0033 21426.53103 CoolBranch Run 106103 Erosion 4 2 3 464614.80648 214187.04927 CoolBranch Run 106104 Pipe Outfail 3 3 2 466494.70083 214424.25878 Graveyard Creek 109202 Inadequate Buffer 2 1 3 466943.76942 214424.08508 Graveyard Creek 109202 Erosion 3 2			1	3	3	463282.86517	215046.50254	Unnamed Trib 1
099102 Erosion 4 3 3 464782.28820 214744.7607.32 ColBFranch Run 104301 Inadequate Buffer 2 3 3 462342.62023 214337.82620 Tobacoc Run 105101 Erosion 3 3 463246.6232 214015.2040/Unnamed Trib 5 105102 Unusual Condition 3 1 2 464347.71678 214028.2621 ColBFranch Run 106103 Ircsoin 4 2 464379.07704 214038.2486 ColBFranch Run 106103 Erosion 4 2 3 464487.00833 214126.53103 ColBFranch Run 106103 Erosion 4 2 3 466948.70942 214026.2797 ColBFranch Run 109201 Fish Barrier 5 2 1 466948.70942 214420.9590 Graveyard Creek 109202 Inadequate Buffer 1 3 466948.70942 214424.05950 Graveyard Creek 109203 Erosion 3 2 466948.70942 <			3	1	3	464802.35350		
104302 Erosion 3 3 462342.62023 214337.82620 Tobacco Run 105101 Erosion 3 3 463249.8223 214015.20940 Unnamed Trib 5 105102 Unusul Condition 3 1 2 463207.52341 213970.04404 Unnamed Trib 5 106101 Pipe Outfall 3 2 464487.00833 214126.53103 CoolBranch Run 106102 Erosion 4 2 3 464487.00833 214126.53103 CoolBranch Run 109201 Fish Barrier 5 2 1 466942.40218 214426.25788 Graveyard Creek 109202 Inadequate Buffer 4 1 3 466930.56602 214428.45741 Graveyard Creek 111102 Irosion 4 2 462315.9117 213642.42916 Doacco Run 111104 Irash Dumping 4 1 2 462316.9117 213642.42916 Tobacco Run 111104 Trash Dumping 4 1 2 463916.657			4	3	3	464782.26820	214744.76073	CoolBranch Run
104302 Erosion 3 3 462342.62022 214337.82620 Tobacco Run 105101 Erosion 3 3 463249.6223 214015.20940 Unnamed Trib 5 105102 Unusul Condition 3 1 2 463207.52341 213970.04040 Unnamed Trib 5 106101 Pipe Outfall 3 3 2 464437.90704 214038.2486 ColBranch Run 106103 Erosion 4 2 3 464447.00832 214126.53103 ColBranch Run 106104 Pipe Outfall 3 3 2 464453.87234 214426.26788 Graveyard Creek 109202 Iradequate Buffer 2 1 466942.40218 214426.26788 Graveyard Creek 109202 Erosion 3 2 462690.41916 21362.216.8477 213662.24168 Tobacco Run 111102 Irosion 4 2 2 462315.9117.213648.42910 Tobacco Run 111102 Frosion 3 2 463519.2807 <t< td=""><td>104301</td><td>Inadequate Buffer</td><td>2</td><td>3</td><td>3</td><td>462342.62023</td><td>214337.82620</td><td>Tobacco Run</td></t<>	104301	Inadequate Buffer	2	3	3	462342.62023	214337.82620	Tobacco Run
105101 Erosion 3 3 463249.62423 214015.20940 Unamed Trib 5 105102 Unusual Condition 3 1 2 463207.52241 213970.04040 Unamed Trib 5 106101 Pipe Outfall 3 3 2 46437.71675 214028.8216 CoolBranch Run 106102 Erosion 4 2 3 464487.0033 214125.73103 CoolBranch Run 106105 Erosion 4 2 3 464483.87234 214026.27397 CoolBranch Run 109202 Fish Barrier 5 2 1 466948.76642 214424.09568 Graveyard Creek 109203 Erosion 3 2 466231.5477 21368.42910 Tobacco Run 111101 Inadequate Buffer 4 1 3 462321.5477 21368.42910 Tobacco Run 111102 Erosion 4 2 2 462310.8675 21390.1108 Unamed Trib 5 112102 Fish Barrier 3 1 2 <td></td> <td></td> <td>3</td> <td></td> <td>3</td> <td>462342.62023</td> <td>214337.82620</td> <td>Tobacco Run</td>			3		3	462342.62023	214337.82620	Tobacco Run
105102 Unusual Condition 3 1 2 463207.52341 213970.04040 Unamed Trib 5 106101 Pipe Outfall 3 3 2 4643279.0770 214028.286211 CoolBranch Run 106102 Inadequate Buffer 1 2 2 4644379.0970 214028.23645 CoolBranch Run 106103 Erosion 4 2 3 464448 214126.53103 CoolBranch Run 106105 Erosion 4 2 3 466948.02118 214426.25788 Graveyard Creek 109201 Fish Barrier 5 2 1 466943.056602 214484.87541 Graveyard Creek 109202 Erosion 3 2 466321.59177 213642.9100 Tobacco Run 111101 Inadequate Buffer 3 2 4622016.8675 21390.1008 Unamed Trb 5 111101 Inadequate Buffer 3 2 462319.6677 21391.010 Tobacco Run 111102 Erosion 3 3 2			3	3	3	463249.62423	214015.20940	Unnamed Trib 5
106101 Pipe Outfall 3 3 2 464347.71678 214002.86211 CoolBranch Run 106102 Iradequate Buffer 1 2 2 464370.90704 214038.32486 CoolBranch Run 106103 Erosion 4 2 3 464447.00833 214126.53103 CoolBranch Run 106104 Pipe Outfall 3 3 2 464514.80648 214187.04927 CoolBranch Run 109202 Fish Barrier 5 2 1 466948.7942 214424.09509 Graveyard Creek 109202 Indequate Buffer 4 1 3 466331.54573 218424.0910 Tobacco Run 111102 Erosion 4 2 2 462315.91171 213648.42910 Tobacco Run 111103 Inadequate Buffer 3 1 2 462315.91771 21351.5473 21366.1108 Unnamed Trib 5 111101 Inadequate Buffer 1 2 462310.8177 21381.8503 Unnamed Trib 5 112102			3		2	463207.52341		
106102 inadequate Buffer 1 2 2 464379.09704 214038.32486 CoolBranch Run 106103 Erosion 4 2 3 464457.00833 214187.04927 CoolBranch Run 106105 Erosion 4 2 3 4644514.80648 211187.04927 CoolBranch Run 109201 Fish Barrier 5 2 1 466948.7234 214026.27377 CoolBranch Run 109203 Erosion 3 2 466930.56602 214424.09506 Graveyard Creek 11101 Inadequate Buffer 2 1 3 466930.56602 214488.47541 Graveyard Creek 111101 Inadequate Buffer 4 1 3 462321.54171 21364.2910 Tobacco Run 111102 Erosion 4 2 2 462360.41916 213623.2057 21351.54171 111104 Trash Dumping 4 1 2 463540.83108 213561.81804 Innamed Trb 5 112101 Fish Barrier 3 </td <td></td> <td></td> <td>3</td> <td>3</td> <td>2</td> <td>464347.71678</td> <td></td> <td></td>			3	3	2	464347.71678		
106103 Erosion 4 2 3 464487.00833 214126.53103 CoolBranch Run 106105 Erosion 4 2 3 464514.80648 214472.04927 CoolBranch Run 106105 Erosion 4 2 3 46643.87234 214026.27397 CoolBranch Run 109201 Fish Barrier 5 2 1 466943.76942 214426.85788 Graveyard Creek 109202 Inadequate Buffer 2 1 3 466930.56602 214488.47841 Graveyard Creek 11101 Inadequate Buffer 4 1 3 46231.591171 213642.291608 Tobacco Run 111102 Erosion 4 2 2 462800.41916 213697.92415 Tobacco Run 111104 Trash Dumping 4 1 2 463540.83108 213619.1804 Unnamed Trib 5 11200 Frosion 3 3 2 463540.83108 213618.1804 Unnamed Trib 5 112104 Fish Barrier			1	2	2	464379.09704	214038.32486	CoolBranch Run
106104 Pipe Outfall 3 3 2 464514.80648 214187.04927 CoolBranch Run 109201 Fish Barrier 5 2 1 466942.40218 2144028.27397 CoolBranch Run 109201 Fish Barrier 5 2 1 466942.40218 214422.09508 Graveyard Creek 109202 Erosion 3 2 3 466930.56602 214484.47541 Graveyard Creek 111101 Inadequate Buffer 4 1 3 462321.54573 213662.91608 Tobacco Run 111102 Erosion 4 2 2 462315.91171 213682.49108 Tobacco Run 111104 Trash Dumping 4 1 2 463196.65875 213908.11086 Unnamed Trib 5 112101 Fish Barrier 3 1 2 463513.28877 213818.4804 Unnamed Trib 5 112104 Fish Barrier 4 1 2 463489.44402 213677.0863 Unnamed Trib 5 113101 Erosion <td></td> <td>•</td> <td>4</td> <td></td> <td></td> <td></td> <td></td> <td></td>		•	4					
106105 Erosion 4 2 3 464463.87234 214026.27397 CoolBranch Run 109201 Fish Barrier 5 2 1 466942.40218 2144462.85786 Graveyard Creek 109202 Inadequate Buffer 2 1 3 466930.56602 214488.47541 Graveyard Creek 11101 Inadequate Buffer 4 2 2 462315.91171 213648.42910 Tobacco Run 111102 Erosion 4 2 2 462305.91171 213684.32910 Tobacco Run 111104 Inash Dumping 4 1 2 462315.91171 213684.32910 Tobacco Run 112101 Fish Barrier 3 1 2 46319.6827 213897.92415 Tobacco Run 112102 Erosion 3 3 2 46319.6827 213806.3036 Unamed Trib 5 112104 Fish Barrier 1 1 2 463489.44402 213877.5036 Unamed Trib 5 112105 Inadequate Buffer			3			464514.80648		
109201 Fish Barrier 5 2 1 466942.40218 214462.85788 Graveyard Creek 109203 Erosion 3 2 3 466930.56602 214424.09509 Graveyard Creek 11101 Inadequate Buffer 4 1 3 4462315.91171 213642.91608 Tobacco Run 111102 Erosion 4 2 462305.91171 213648.42910 Tobacco Run 111104 Trash Dumping 4 1 2 462707.85308 213907.92415 Tobacco Run 112101 Fish Barrier 3 1 2 463196.65875 213908.11086 Unnamed Trib 5 112102 Erosion 3 3 2 463349.4402 213677.08636 Unnamed Trib 5 112103 Inadequate Buffer 1 2 463489.44402 213677.08636 Unnamed Trib 5 112104 Fish Barrier 4 1 2 463489.4442 213677.08636 Unnamed Trib 5 113001 Erosion 3 3							214026.27397	CoolBranch Run
109202 Inadequate Buffer 2 1 3 466948.76942 214424.09509 Graveyard Creek 109203 Erosion 3 2 3 466930.56602 214488.47541 Graveyard Creek 111101 Inadequate Buffer 4 1 3 462321.54573 214488.42910 Tobacco Run 111102 Erosion 4 2 2 4622615.91171 213648.42910 Tobacco Run 111103 Inadequate Buffer 3 2 2 462310.65875 213008.11066 Unnamed Trib 5 112103 Inadequate Buffer 1 2 463513.28877 213515.57103 Unnamed Trib 5 112103 Inadequate Buffer 1 2 463489.34402 213677.08636 Unnamed Trib 5 112104 Fish Barrier 4 1 2 463489.44402 213677.08636 Unnamed Trib 5 1132104 Fish Barrier 4 1 2 463489.44402 213677.08636 Unnamed Trib 5 113201 Inadequate Buffer								
109203 Erosion 3 2 3 466930.56602 214488.4754 Graveyard Creek 111101 Inadequate Buffer 4 1 3 462321.54573 21362.91608 Tobacco Run 111102 Erosion 4 2 462600.41916 21362.91608 Tobacco Run 111103 Inadequate Buffer 3 2 2 462600.41916 213627.92215 Tobacco Run 111104 Trash Dumping 4 1 2 463196.65875 213908.11086 Unnamed Trib 5 112101 Fish Barrier 3 1 2 463540.83108 213615.57103 Unnamed Trib 5 112104 Fish Barrier 4 1 2 46349.34402 21387.708636 Unnamed Trib 5 113101 Erosion 3 3 464493.93187 21381.65035 Mill Brook 115201 Inadequate Buffer 1 1 466045.75547 21381.65035 Mill Brook 115202 Inadequate Buffer 3 1 467522			2		3			,
111101 Inadequate Buffer 4 1 3 462321.54573 213662.91608 Tobacco Run 111102 Erosion 4 2 2 462315.91171 213648.42910 Tobacco Run 111104 Trash Dumping 4 1 2 462600.41916 213623.20952 Tobacco Run 111104 Trash Dumping 4 1 2 463196.66875 213908.11086 Unnamed Trib 5 112102 Erosion 3 3 2 463540.83108 213618.18804 Unnamed Trib 5 112104 Fish Barrier 4 1 2 46349.4402 213677.08636 Unnamed Trib 5 1132104 Fish Barrier 4 1 2 46349.4402 213877.08636 Unnamed Trib 5 1132104 Fish Barrier 3 3 2 466045.75547 21381.55035 Mill Brook 115202 Inadequate Buffer 1 1 466045.75547 21381.65035 Mill Brook 115202 Inadequate Buffer 3 <td></td> <td></td> <td></td> <td></td> <td></td> <td></td> <td></td> <td>-</td>								-
111102 Erosion 4 2 462315.9117 213648.42910 Tobacco Run 111103 Inadequate Buffer 3 2 2 462600.41916 213623.20952 Tobacco Run 111104 Trash Dumping 4 1 2 462707.85308 213597.92415 Tobacco Run 112101 Fish Barrier 3 1 2 463513.28877 213515.57103 Unnamed Trib 5 112103 Inadequate Buffer 1 2 2 463540.83108 213618.18804 Unnamed Trib 5 112104 Fish Barrier 4 1 2 463489.44402 213677.08636 Unnamed Trib 5 112104 Fish Barrier 4 1 2 463489.44402 213677.08636 Unnamed Trib 5 112101 Erosion 3 3 2 466045.75547 213381.65035 Mill Brook 115202 Inadequate Buffer 1 1 467522.50546 213596.31601 Graveyard Creek 118201 Inadequate Buffer 3					3			
111103 Inadequate Buffer 3 2 2 462660.41916 213623.20952 Tobacco Run 111104 Trash Dumping 4 1 2 462707.85308 213597.92415 Tobacco Run 112101 Fish Barrier 3 1 2 463196.65875 213908.11086 Unnamed Trib 5 112102 Erosion 3 3 2 463513.28877 213515.57103 Unnamed Trib 5 112104 Fish Barrier 4 1 2 463489.4402 213677.06636 Unnamed Trib 5 112104 Fish Barrier 4 1 2 463489.4402 213677.06636 Unnamed Trib 5 113101 Erosion 3 3 464489.39187 213381.65035 Mill Brook 115201 Erosion 3 1 1 466045.75547 213381.65035 Mill Brook 115202 Inadequate Buffer 3 1 467522.50546 213596.31601 Graveyard Creek 119302 Inadequate Buffer 3 3 <td></td> <td></td> <td>4</td> <td></td> <td></td> <td></td> <td>213648.42910</td> <td>Tobacco Run</td>			4				213648.42910	Tobacco Run
111104 Trash Dumping 4 1 2 462707.85308 213597.92415 Tobacco Run 112101 Fish Barrier 3 1 2 463196.65875 213908.11086 Unnamed Trib 5 112102 Erosion 3 3 2 463540.83108 213615.57103 Unnamed Trib 5 112103 Inadequate Buffer 1 2 2 463489.44402 213677.08636 Unnamed Trib 5 112104 Fish Barrier 4 1 2 463489.39187 213830.42584 CoolBranch Run 115201 Erosion 3 3 2 466045.75547 213381.65035 Mill Brook 115201 Inadequate Buffer 1 1 467522.50546 213596.31601 Graveyard Creek 119302 Inadequate Buffer 3 1 467222.50546 213596.31601 Graveyard Creek 119302 Inadequate Buffer 3 3 462528.86973 213011.85640 Tobacco Run 121101 Inadequate Buffer 3 2			3		2			
112101 Fish Barrier 3 1 2 463196.65875 213908.11086 Unnamed Trib 5 112102 Erosion 3 3 2 463513.28877 213515.57103 Unnamed Trib 5 112104 Fish Barrier 1 2 2 463540.83108 213618.18804 Unnamed Trib 5 112104 Fish Barrier 4 1 2 463489.4402 213677.08636 Unnamed Trib 5 113101 Erosion 3 3 464489.4402 213877.08636 Unnamed Trib 5 113101 Erosion 3 3 2 466045.75547 213816.5035 Mill Brook 115201 Inadequate Buffer 1 1 466752.50546 213596.31601 Graveyard Creek 118202 Erosion 5 3 1 467522.50546 213596.31601 Graveyard Creek 119302 Inadequate Buffer 3 2 2 4644302.87755 212901.21543 Tobacco Run 121101 Inadequate Buffer 3 2<								
112102 Erosion 3 3 2 463513.28877 213515.57103 Unnamed Trib 5 112103 Inadequate Buffer 1 2 2 463540.83108 213618.18804 Unnamed Trib 5 112104 Fish Barrier 4 1 2 463489.44402 213677.08636 Unnamed Trib 5 113101 Erosion 3 3 464489.39187 213830.42584 CoolBranch Run 115201 Erosion 3 3 2 466045.75547 213381.65035 Mill Brook 115202 Inadequate Buffer 1 1 1 466045.75547 213381.65035 Mill Brook 116202 Erosion 5 3 1 467522.50546 213596.31601 Graveyard Creek 119301 Representative Site 462322.87755 212901.21543 Tobacco Run 121101 Inadequate Buffer 3 2 2 464480.91043 212859.15433 CoolBranch Run 121102 Erosion 3 3 2 <td></td> <td></td> <td>3</td> <td></td> <td></td> <td></td> <td></td> <td></td>			3					
112103 Inadequate Buffer 1 2 2 463540.83108 213618.18804 Unnamed Trib 5 112104 Fish Barrier 4 1 2 463489.44402 213677.08636 Unnamed Trib 5 113101 Erosion 3 3 3 464489.39187 213830.42584 CoolBranch Run 115201 Erosion 3 3 2 466045.75547 213381.65035 Mill Brook 115202 Inadequate Buffer 1 1 467522.50546 213596.31601 Graveyard Creek 116202 Erosion 5 3 1 467522.50546 213596.31601 Graveyard Creek 119302 Inadequate Buffer 3 3 462525.86973 213011.85640 Tobacco Run 121101 Inadequate Buffer 3 2 2 464480.91043 212859.15433 CoolBranch Run 121102 Erosion 3 3 2 464550.71498 212874.05007 CoolBranch Run 121102 Inadequate Buffer 3			3	3	2	463513.28877	213515.57103	Unnamed Trib 5
112104 Fish Barrier 4 1 2 463489.44402 213677.08636 Unnamed Trib 5 113101 Erosion 3 3 464489.39187 213830.42584 CoolBranch Run 115201 Erosion 3 3 2 466045.75547 213381.65035 Mill Brook 115202 Inadequate Buffer 1 1 466045.75547 213381.65035 Mill Brook 116201 Inadequate Buffer 3 1 1 466045.75547 213381.65035 Mill Brook 116202 Erosion 5 3 1 467522.50546 213596.31601 Graveyard Creek 119302 Inadequate Buffer 3 3 462525.86973 213011.85640 Tobacco Run 121101 Inadequate Buffer 3 2 464480.91043 212859.15433 CoolBranch Run 121102 Erosion 3 3 2 464550.71498 212874.0507 CoolBranch Run 122101 Erosion 3 3 2 4664987.35			1	2	2	463540.83108		
113101 Erosion 3 3 3 464489.39187 213830.42584 CoolBranch Run 115201 Erosion 3 3 2 466045.75547 213381.65035 Mill Brook 115202 Inadequate Buffer 1 1 466045.75547 213381.65035 Mill Brook 116201 Inadequate Buffer 3 1 467522.50546 213596.31601 Graveyard Creek 116202 Erosion 5 3 1 467522.50546 213596.31601 Graveyard Creek 119302 Inadequate Buffer 3 3 462528.86973 213011.85640 Tobacco Run 121101 Inadequate Buffer 3 2 2 464480.91043 212859.15433 CoolBranch Run 121102 Erosion 3 3 2 2 464472.48586 213057.97469 CoolBranch Run 122102 Inadequate Buffer 3 2 2 464472.48586 213057.97469 CoolBranch Run 122101 Erosion 3 <td< td=""><td></td><td></td><td>4</td><td>1</td><td></td><td>463489.44402</td><td></td><td></td></td<>			4	1		463489.44402		
115201 Erosion 3 3 2 466045.75547 213381.65035 Mill Brook 115202 Inadequate Buffer 1 1 1 466045.75547 213381.65035 Mill Brook 116201 Inadequate Buffer 3 1 1 4667522.50546 213596.31601 Graveyard Creek 116202 Erosion 5 3 1 467522.50546 213596.31601 Graveyard Creek 119302 Inadequate Buffer 3 3 462525.86973 213011.85640 Tobacco Run 119101 Inadequate Buffer 3 2 2 464480.91043 212859.15433 CoolBranch Run 121102 Erosion 3 3 2 2 464450.71498 212874.05007 CoolBranch Run 122101 Inadequate Buffer 3 2 2 464472.48586 213057.97469 CoolBranch Run 122101 Inadequate Buffer 5 2 3 466810.278562 212869.50330 Mill Brook 128301 <			3	3	3	464489.39187		
115202 Inadequate Buffer 1 1 1 466045.75547 213381.65035 Mill Brook 116201 Inadequate Buffer 3 1 1 467522.50546 213596.31601 Graveyard Creek 116202 Erosion 5 3 1 467522.50546 213596.31601 Graveyard Creek 119301 Representative Site 462322.87755 212901.21543 Tobacco Run 119302 Inadequate Buffer 3 3 462525.86973 213011.85640 Tobacco Run 121101 Inadequate Buffer 3 2 2 464480.91043 212859.15433 CoolBranch Run 121102 Erosion 3 3 2 464550.71498 212874.05007 CoolBranch Run 122101 Inadequate Buffer 3 2 2 464472.48586 213057.97469 CoolBranch Run 122101 Erosion 3 3 2 466810.27856 212869.50330 Mill Brook 128301 Fish Barrier 5 1 3 <td></td> <td></td> <td>3</td> <td>3</td> <td>2</td> <td>466045.75547</td> <td>213381.65035</td> <td>Mill Brook</td>			3	3	2	466045.75547	213381.65035	Mill Brook
116201 Inadequate Buffer 3 1 1 467522.50546 213596.31601 Graveyard Creek 116202 Erosion 5 3 1 467522.50546 213596.31601 Graveyard Creek 119301 Representative Site 462322.87755 212901.21543 Tobacco Run 119302 Inadequate Buffer 3 3 462525.86973 213011.85640 Tobacco Run 121101 Inadequate Buffer 3 2 2 464480.91043 212859.15433 CoolBranch Run 121102 Erosion 3 3 2 464550.71498 212874.05007 CoolBranch Run 122101 Inadequate Buffer 3 2 2 464472.48586 213057.97469 CoolBranch Run 122101 Erosion 3 3 2 465015.00831 212723.60677 CoolBranch Run 122102 Inadequate Buffer 5 2 3 466910.27856 212899.78344 Tobacco Run 128301 Fish Barrier 5 1 <td< td=""><td></td><td>Inadequate Buffer</td><td>1</td><td>1</td><td>1</td><td>466045.75547</td><td>213381.65035</td><td>Mill Brook</td></td<>		Inadequate Buffer	1	1	1	466045.75547	213381.65035	Mill Brook
116202 Erosion 5 3 1 467522.50546 213596.31601 Graveyard Creek 119301 Representative Site 462322.87755 212901.21543 Tobacco Run 119302 Inadequate Buffer 3 3 462525.86973 213011.85640 Tobacco Run 121101 Inadequate Buffer 3 2 464480.91043 212859.15433 CoolBranch Run 121102 Erosion 3 3 2 464450.71498 212874.05007 CoolBranch Run 121104 Inadequate Buffer 3 2 2 464472.48586 213057.97469 CoolBranch Run 122101 Erosion 3 3 2 4645015.00831 212723.60677 CoolBranch Run 122102 Inadequate Buffer 5 2 3 465015.00831 212734.43919 CoolBranch Run 124201 Representative Site 466810.27856 212899.7330 Mill Brook 128302 Frish Barrier 5 1 3 462113.75061 212499.78344	116201		3	1	1	467522.50546	213596.31601	Graveyard Creek
119301 Representative Site 462322.87755 212901.21543 Tobacco Run 119302 Inadequate Buffer 3 3 462525.86973 213011.85640 Tobacco Run 121101 Inadequate Buffer 3 2 2 464480.91043 212859.15433 CoolBranch Run 121102 Erosion 3 3 2 464550.71498 212874.05007 CoolBranch Run 121104 Inadequate Buffer 3 2 2 464472.48586 213057.97469 CoolBranch Run 122101 Erosion 3 3 2 465015.00831 212723.60677 CoolBranch Run 122102 Inadequate Buffer 5 2 3 464987.35762 212734.43919 CoolBranch Run 124201 Representative Site 466810.27856 212869.50330 Mill Brook 128301 Fish Barrier 5 1 3 462113.75061 212499.78344 Tobacco Run 128303 Inadequate Buffer 3 1 3 462108.50842<	116202	Erosion		3	1	467522.50546	213596.31601	Graveyard Creek
121101 Inadequate Buffer 3 2 2 464480.91043 212859.15433 CoolBranch Run 121102 Erosion 3 3 2 4644550.71498 212874.05007 CoolBranch Run 121104 Inadequate Buffer 3 2 464472.48586 213057.97469 CoolBranch Run 122101 Erosion 3 3 2 465015.00831 212723.60677 CoolBranch Run 122102 Inadequate Buffer 5 2 3 464987.35762 212734.43919 CoolBranch Run 124201 Representative Site 466810.27856 212869.50330 Mill Brook 128301 Fish Barrier 5 1 3 462113.75061 212499.78344 Tobacco Run 128302 Erosion 4 3 3 462108.50842 212494.65237 Tobacco Run 128303 Inadequate Buffer 3 1 3 462215.33481 212686.96739 Tobacco Run 130101 Pipe Outfall 5 1 3	119301	Representative Site				462322.87755		
121101 Inadequate Buffer 3 2 2 464480.91043 212859.15433 CoolBranch Run 121102 Erosion 3 3 2 464550.71498 212874.05007 CoolBranch Run 121104 Inadequate Buffer 3 2 2 464472.48586 213057.97469 CoolBranch Run 122101 Erosion 3 3 2 465015.00831 212723.60677 CoolBranch Run 122102 Inadequate Buffer 5 2 3 464987.35762 212734.43919 CoolBranch Run 124201 Representative Site 466810.27856 212869.50330 Mill Brook 128301 Fish Barrier 5 1 3 462113.75061 212499.78344 Tobacco Run 128302 Erosion 4 3 3 4622108.50842 212494.65237 Tobacco Run 128303 Inadequate Buffer 3 1 3 462215.33481 212686.96739 Tobacco Run 130101 Pipe Outfall 5 1 3 464006.18922 212204.24081 CoolBranch Run	119302	Inadequate Buffer	3	3	3	462525.86973	213011.85640	Tobacco Run
121104 Inadequate Buffer 3 2 2 464472.48586 213057.97469 CoolBranch Run 122101 Erosion 3 3 2 465015.00831 212723.60677 CoolBranch Run 122102 Inadequate Buffer 5 2 3 464987.35762 212734.43919 CoolBranch Run 124201 Representative Site 466810.27856 212869.50330 Mill Brook 128301 Fish Barrier 5 1 3 462113.75061 212499.78344 Tobacco Run 128302 Erosion 4 3 3 462108.50842 212204.24081 CoolBranch Run 128303 Inadequate Buffer 3 1 3 462215.33481 212686.96739 Tobacco Run 130101 Pipe Outfall 5 1 3 464006.18922 212204.24081 CoolBranch Run 130102 Erosion 3 4 3 464005.91769 212278.31157 CoolBranch Run 130103 Exposed Pipe 4 3	121101		3	2	2	464480.91043	212859.15433	CoolBranch Run
122101 Erosion 3 3 2 465015.00831 212723.60677 CoolBranch Run 122102 Inadequate Buffer 5 2 3 464987.35762 212734.43919 CoolBranch Run 124201 Representative Site 466810.27856 212869.50330 Mill Brook 128301 Fish Barrier 5 1 3 462113.75061 212499.78344 Tobacco Run 128302 Erosion 4 3 3 462108.50842 212494.65237 Tobacco Run 128303 Inadequate Buffer 3 1 3 462215.33481 212686.96739 Tobacco Run 130101 Pipe Outfall 5 1 3 464006.18922 212204.24081 CoolBranch Run 130102 Erosion 3 4 3 464005.91769 212278.31157 CoolBranch Run 130103 Exposed Pipe 4 3 2 463982.36744 212468.53472 CoolBranch Run 130104 Erosion 5 3 2	121102	Erosion	3	3	2	464550.71498	212874.05007	CoolBranch Run
122101 Erosion 3 3 2 465015.00831 212723.60677 CoolBranch Run 122102 Inadequate Buffer 5 2 3 464987.35762 212734.43919 CoolBranch Run 124201 Representative Site 466810.27856 212869.50330 Mill Brook 128301 Fish Barrier 5 1 3 462113.75061 212499.78344 Tobacco Run 128302 Erosion 4 3 3 462108.50842 212494.65237 Tobacco Run 128303 Inadequate Buffer 3 1 3 462108.50842 212204.24081 CoolBranch Run 128303 Inadequate Buffer 3 1 3 462215.33481 212686.96739 Tobacco Run 130101 Pipe Outfall 5 1 3 464006.18922 212204.24081 CoolBranch Run 130102 Erosion 3 4 3 464005.91769 212278.31157 CoolBranch Run 130103 Exposed Pipe 4 3 2 463982.36744 212465.83334 CoolBranch Run 130104		Inadequate Buffer	3	2	2	464472.48586	213057.97469	CoolBranch Run
124201 Representative Site 466810.27856 212869.50330 Mill Brook 128301 Fish Barrier 5 1 3 462113.75061 212499.78344 Tobacco Run 128302 Erosion 4 3 3 462108.50842 212494.65237 Tobacco Run 128303 Inadequate Buffer 3 1 3 462215.33481 212686.96739 Tobacco Run 128303 Inadequate Buffer 3 1 3 462006.18922 212204.24081 CoolBranch Run 130101 Pipe Outfall 5 1 3 464005.91769 212278.31157 CoolBranch Run 130102 Erosion 3 4 3 2 463982.36744 212468.53472 CoolBranch Run 130104 Erosion 5 3 2 463963.03197 212465.83334 CoolBranch Run 130105 Comment 464038.97981 212486.14647 CoolBranch Run	122101		3	3	2	465015.00831	212723.60677	CoolBranch Run
124201 Representative Site 466810.27856 212869.50330 Mill Brook 128301 Fish Barrier 5 1 3 462113.75061 212499.78344 Tobacco Run 128302 Erosion 4 3 3 462108.50842 212494.65237 Tobacco Run 128303 Inadequate Buffer 3 1 3 462215.33481 212686.96739 Tobacco Run 130101 Pipe Outfall 5 1 3 464006.18922 212204.24081 CoolBranch Run 130102 Erosion 3 4 3 464005.91769 212278.31157 CoolBranch Run 130103 Exposed Pipe 4 3 2 463982.36744 212468.53472 CoolBranch Run 130104 Erosion 5 3 2 463963.03197 212465.83334 CoolBranch Run 130105 Comment 464038.97981 212486.14647 CoolBranch Run	122102	Inadequate Buffer	5	2	3	464987.35762	212734.43919	CoolBranch Run
128302 Erosion 4 3 3 462108.50842 212494.65237 Tobacco Run 128303 Inadequate Buffer 3 1 3 462215.33481 212686.96739 Tobacco Run 130101 Pipe Outfall 5 1 3 464006.18922 212204.24081 CoolBranch Run 130102 Erosion 3 4 3 464005.91769 212278.31157 CoolBranch Run 130103 Exposed Pipe 4 3 2 463982.36744 212468.53472 CoolBranch Run 130104 Erosion 5 3 2 463963.03197 212465.83334 CoolBranch Run 130105 Comment 464038.97981 212486.14647 CoolBranch Run	124201					466810.27856	212869.50330	Mill Brook
128302 Erosion 4 3 3 462108.50842 212494.65237 Tobacco Run 128303 Inadequate Buffer 3 1 3 462215.33481 212686.96739 Tobacco Run 130101 Pipe Outfall 5 1 3 464006.18922 212204.24081 CoolBranch Run 130102 Erosion 3 4 3 464005.91769 212278.31157 CoolBranch Run 130103 Exposed Pipe 4 3 2 463982.36744 212468.53472 CoolBranch Run 130104 Erosion 5 3 2 463963.03197 212465.83334 CoolBranch Run 130105 Comment 464038.97981 212486.14647 CoolBranch Run	128301	Fish Barrier	5	1	3	462113.75061	212499.78344	Tobacco Run
128303 Inadequate Buffer 3 1 3 462215.33481 212686.96739 Tobacco Run 130101 Pipe Outfall 5 1 3 464006.18922 212204.24081 CoolBranch Run 130102 Erosion 3 4 3 464005.91769 212278.31157 CoolBranch Run 130103 Exposed Pipe 4 3 2 463982.36744 212468.53472 CoolBranch Run 130104 Erosion 5 3 2 463963.03197 212465.83334 CoolBranch Run 130105 Comment 464038.97981 212486.14647 CoolBranch Run				3	3	462108.50842	212494.65237	Tobacco Run
130101 Pipe Outfall 5 1 3 464006.18922 212204.24081 CoolBranch Run 130102 Erosion 3 4 3 464005.91769 212278.31157 CoolBranch Run 130103 Exposed Pipe 4 3 2 463982.36744 212468.53472 CoolBranch Run 130104 Erosion 5 3 2 463963.03197 212465.83334 CoolBranch Run 130105 Comment 464038.97981 212486.14647 CoolBranch Run			3		3	462215.33481	212686.96739	Tobacco Run
130102 Erosion 3 4 3 464005.91769 212278.31157 CoolBranch Run 130103 Exposed Pipe 4 3 2 463982.36744 212468.53472 CoolBranch Run 130104 Erosion 5 3 2 463963.03197 212465.83334 CoolBranch Run 130105 Comment 464038.97981 212486.14647 CoolBranch Run		· · ·	5	1	3	464006.18922	212204.24081	CoolBranch Run
130103 Exposed Pipe 4 3 2 463982.36744 212468.53472 CoolBranch Run 130104 Erosion 5 3 2 463963.03197 212465.83334 CoolBranch Run 130105 Comment 464038.97981 212486.14647 CoolBranch Run				4	3	464005.91769	212278.31157	CoolBranch Run
130104 Erosion 5 3 2 463963.03197 212465.83334 CoolBranch Run 130105 Comment 464038.97981 212486.14647 CoolBranch Run			4	3	2	463982.36744	212468.53472	CoolBranch Run
130105 Comment 464038.97981 212486.14647 CoolBranch Run			5			463963.03197	212465.83334	CoolBranch Run
						464038.97981	212486.14647	CoolBranch Run
		Exposed Pipe	3	2	2	464038.97981	212486.14647	CoolBranch Run

Site	Problem	Severity	Correctability	Access	X-Coord	Y-Coord	Stream
130106	Fish Barrier	5	3	2	464294.79275	212565.34610	CoolBranch Run
131101	Fish Barrier	5	3	2	464848.38272	212586.18345	CoolBranch Run
131102	Inadequate Buffer	5	1	2	464842.05100	212513.71511	CoolBranch Run
131103	Erosion	4	3	2	465104.01481	212247.11914	CoolBranch Run
134301	Inadequate Buffer	3	1	3	468149.40509	212367.53465	Graveyard Creek
138101	Erosion	3	4	3	462679.30395	211466.12667	Tobacco Run
138301	Erosion	3	3	2	462434.19396	212002.39310	Tobacco Run
138302	Inadequate Buffer	3	3	3	462434.19396	212002.39310	Tobacco Run
139101	Trash Dumping	5	1	4	464542.24754	218251.27046	Hopkins Branch
139102	Fish Barrier	5	3	2	463872.26588	211507.94643	Tobacco Run
140101	Comment				463956.12432	212009.26414	CoolBranch Run
140102	Erosion	4	3	2	464490.14900	211982.56929	CoolBranch Run
140103	Pipe Outfall	3	3	1	464318.83679	211855.54231	CoolBranch Run
140104	Erosion	4	3	3	464526.19003	211571.95926	CoolBranch Run
141101	Erosion	4	3	3	465036.83593	211775.35014	CoolBranch Run
142301	Inadequate Buffer	3	1	1	465780.84814	211795.12949	Mill Brook
146301	Erosion	5	3	2	461541.72955	211123.79527	Tobacco Run
146302	Fish Barrier	5	1	1	461618.85995	211131.76949	Tobacco Run
146303	Erosion	4	2	2	461620.39286	211119.98615	Tobacco Run
146304	Representative Site				461564.08973	210959.30231	Tobacco Run
147101	Erosion	4	3	3	462696.41100	210982.60825	Tobacco Run
147102	Channel Alteration	5	3	2	462179.49144	211008.75054	Tobacco Run
147103	Fish Barrier	3	5	2	462334.70919	210936.34955	Tobacco Run
148101	Erosion	5	3	2	463836.06908	211041.09809	Tobacco Run
154301	Erosion	3	4	2	462079.53639	210673.18987	Tobacco Run
154302	Channel Alteration	5	2	3	462039.20172	210669.55455	Tobacco Run
154303	Fish Barrier	5	2	2	461800.17964	210421.09143	Tobacco Run
154304	Pipe Outfall	4	3	2	461712.96940	210372.35084	Tobacco Run
154305	Erosion	5	2	1	461590.55951	210377.39406	Tobacco Run
154306	Inadequate Buffer	5	1	1	461590.55951	210377.39406	Tobacco Run
155101	Inadequate Buffer	4	2	2	462252.72900	210825.45040	Tobacco Run
156101	Fish Barrier	5	4	1	463062.04962	210442.06656	Tobacco Run
156102	Fish Barrier	4	4	2	463081.25870	210435.98368	Tobacco Run
156103	Erosion	3	3	2	463078.98876	210525.70697	Tobacco Run
156104	Inadequate Buffer	5	2	2	463073.62727	210444.82273	Tobacco Run
156106	Inadequate Buffer	4	2	3	463124.11048	210371.97603	Tobacco Run
156107	Pipe Outfall	3	2	2	462980.79729	210354.47910	Tobacco Run
156108	Erosion	5	3	2	463002.15425	210400.60614	Tobacco Run
158301	Inadequate Buffer	5	1	3	465228.48341	210886.87680	Mill Brook
163101	Erosion	5	3	2	462995.71476	210172.46438	Tobacco Run
163102	Inadequate Buffer	4	2	2	463039.25868	210128.55751	Tobacco Run

Appendix B: Listing of sites by problem category

Infrastructure Threatened? Positile Cause Landuseright <u>correctability</u> Landuseleft Length(H) Heighten Problem Severity Access 14pe Site Widening 2800 No 2 Bend at steep slope Pasture Trees 4 4 Erosion 028103 073101 Widening Bend at steep slope 2000 Pasture Pasture No 2 4 2 Erosion 2000 No 004302 Widening Unknown 3 Forest Trees 3 3 3 Erosion Widening 700 Forest No 3 3 3 008302 Unknown 3 Trees Erosion 1000 No 3 013301 Downcutting Livestock 3 Pasture Pasture 2 1 Erosion 1500 3 Forest No 3 3 3 Widening Unknown Lawn Erosion 013305 015101 Widening 700 3 Forest Crop field No 3 3 3 Unknown Erosion Widening 700 4 Multiflora Rose No 3 3 2 Erosion 021102 Bend at steep slope Multiflora Rose Widening 3000 3 Forest Forest Yes Neal Road 3 4 3 Erosion 021301 Unknown 3200 3 Forest Forest No 3 3 Widening Bend at steep slope 4 Erosion 034302 350 3 6 Crop field Pasture No 3 3 Erosion 039103 Downcutting Land use change 039104 Widening Bend at steep slope 1400 3 Trees Forest No 3 3 3 Erosion 2000 3 2 Forest No 2 3 Erosion 052103 Downcutting Bend at steep slope Forest 2000 No 3 052104 Downcutting Bend at steep slope 1.5 Forest Forest 3 3 Erosion 3 Erosion 059202 Widening Bend at steep slope 100 25 Forest Forest No 5 4 2000 No 3 2 2 Erosion 063203 Widening Bend at steep slope Forest Forest 50 20 Forest No 3 070301 Downcutting Bend at steep slope Forest 3 1 Erosion 083102 100 10 Forest Forest No 3 3 3 Erosion Widening Bend at steep slope 084302 Widening Bend at steep slope 1500 Forest Forest No 3 4 4 Erosion 087102 1000 No 3 4 2 Erosion Downcutting upstream 5 Pasture Pasture 2250 No 3 2 089203 Widening Bend at steep slope Lawn Lawn 3 Erosion 092102 Widening Bend at steep slope 1900 5 Forest Forest No 3 4 3 Erosion Pasture 093101 Widening Bend at steep slope 1250 Pasture No 3 3 3 Erosion Bend at steep slope 1500 Widening Crop field Trees No 3 4 3 093103 Erosion 5750 No 3 3 3 Erosion 104302 Unknown Unknown Pasture Pasture 105101 Widening Bend at steep slope 600 Forest Forest No 3 3 3 Erosion 500 3 2 3 109203 Headcutting Bend at steep slope Pasture Pasture No Erosion Widening 1750 3 3 2 Forest Forest No Erosion 112102 Livestock Widening Bend at steep slope 900 Forest Forest No 3 3 3 Erosion 113101 2 Widening 1500 5 Trees No 3 3 115201 Bend at steep slope awn Erosion 3 2 121102 Downcutting Unknown 1500 Lawn awn No 3 Erosion

Infrastructure Threatened? POSSIBLE CAUSE Landuseright Landuselett Length(H) Heighten Problem Severity 14pe Site Widening 1000 No Bend at steep slope 4 Forest Forest Erosion 122101 130102 Widening Unknown 2250 3 Forest Forest No Erosion 700 No 138101 Widening Unknown 3 Forest Forest Erosion Widening 1800 No 138301 Unknown 3 Lawn Trees Erosion 2250 No 154301 Downcutting Below road crossing 5 Forest Forest Erosion 800 3 Forest No 156103 Widening Bend at steep slope Forest Erosion 300 013306 Widening Unknown 4 Trees Trees No Erosion Widening 400 No Erosion 014102 Unknown 3 Forest Forest Widening 500 5 Lawn Crop field No Erosion 014104 Unknown 250 No Widening Bend at steep slope 4 Pasture Trees Erosion 018102 300 Widening 3 Forest No Erosion 021101 Bend at steep slope Forest 022307 Widening Unknown 1500 2 Paved Multiflora Rose Yes Neal Rd Erosion 75 Bend at steep slope Pasture No Erosion 028108 Widening Trees 032304 No Widening Unknown 100 4.5 Forest Forest Erosion 250 Erosion 038101 Widening Bend at steep slope Forest Forest No Downcutting 200 No Erosion 039107 Land use change Forest Forest 250 No 060201 Downcutting Unknown Forest Forest Erosion 071101 Widening Unknown 1000 Forest No Erosion 2 Forest 092101 Widening Bend at steep slope 900 2 Forest Forest No Erosion

3 2 4 2 4 2 4 3 2 3 3 4 2 4 4 4 3 4 3 2 4 4 3 2 4 2 3 4 4 3 093105 700 No 4 2 2 Erosion Widening Bend at steep slope 2 Pasture Trees 1200 No 4 099102 Widening Unknown 2 Forest Forest 3 3 Erosion 106103 Widening Livestock 500 Pasture Pasture No 4 2 3 Erosion Pasture 106105 Widening Unknown 500 Pasture No 4 2 3 Erosion 400 2 Widening Lawn No 4 2 111102 Bend at steep slope Lawn Erosion 4000 No 3 3 Erosion 128302 Unknown Bend at steep slope Forest Forest 4 Widening Bend at steep slope 300 3 Forest Forest No 4 3 2 131103 Erosion 800 2 Widening Bend at steep slope 2 Forest Forest No 4 3 Erosion 140102 750 3 3 Bend at steep slope Forest Forest No 4 Erosion 140104 Headcutting Widening Bend at steep slope 600 Forest Forest No 4 3 3 Erosion 141101 478 2 Widening Forest Forest No 4 2 146303 Bend at steep slope Erosion 3 147101 Widening Bend at steep slope 500 Trees Trees No 4 3 Erosion

Conectability

3

4

4

3

4

3

2

3

4

3

3

3

3

3

3

4

4

4

Access

2

3

3

2

2

2

3

3

3

Erosion

Problem	Ste	1300	Possible Cause	Lengt	URD HE	Johnth Lanuseen		Int	astucue Thea	50 CE ⁰⁵	in Cou	ectability Access
Erosion	007302	Widening	Bend at steep slope	250	4	Trees	Pasture	No		5	2	2
Erosion	022103	Widening	Unknown	400	1.5	Trees	Trees	No		5	3	2
Erosion	031303	Widening	Unknown	200	3	Trees	Trees	No		5	2	1
Erosion	032305	Downcutting	Unknown	200	2	Forest	Forest	No		5	2	3
Erosion	034305	Widening	Unknown	300	1	Forest	Forest	No		5	1	2
Erosion	038104	Widening	Bend at steep slope	500	4	Forest	Forest	No		5	2	4
Erosion	038301	Widening	Bend at steep slope	50	3.5	Forest	Forest	No		5	4	4
Erosion	053201	Widening	Bend at steep slope	25	4	Forest	Forest	No		5	2	3
Erosion	116202	Unknown	Livestock	500	4	Pasture	Pasture	No		5	3	1
Erosion	130104	Widening	Unknown	250	3	Forest	Forest	No		5	3	2
Erosion	146301	Downcutting	Bend at steep slope	250	1.5	Forest	Forest	No		5	3	2
Erosion	148101	Widening	Bend at steep slope	250	5	Forest	Forest	No		5	3	2
Erosion	154305	Downcutting	Bend at steep slope	650	4	Lawn	Lawn	No		5	2	1
Erosion	156108	Widening	Bend at steep slope	250	3	Trees	Trees	No		5	3	2
Erosion	163101	Downcutting	Unknown	100	2	Trees	Trees	No		5	3	2

					/						abished				
Probem	Site	s sit	Je ⁵ Unst	aded with	the state	anneight er	other and	and and a service of	and set of the	Pecenti	Lisablered Livesock	Geve	in cone	ctability Acce	55 Netland
Inadequate Buffer	007303	Both	Both	0	0	3000	3500	Shrubs & small trees	Pasture	No	Cattle	1	3	3	4
Inadequate Buffer	013302	Both	Both	0	0	1000	1000	Pasture	Pasture	No	Cattle	1	3	1	5
Inadequate Buffer	014103	Both	Both	0	0	4000	4000	Pasture	Pasture	No	Horses	1	4	3	3
Inadequate Buffer	039101	Both	Both	0	0	1400	1400	Shrubs & small trees	Shrubs & small trees	No	No	1	3	3	4
Inadequate Buffer	041101	Both	Both	0	0	1400	1400	Pasture	Forest	No	No	1	2	1	3
Inadequate Buffer	067201	Both	Both	0	0	3000	3000	Lawn	Lawn	No	No	1	1	1	2
Inadequate Buffer	073102	Both	Both	0	0	3000	1250	Pasture	Pasture	No	Cattle	1	3	2	4
Inadequate Buffer	077102	Both	Both	0	0	2000	2000	Pasture	Pasture	Yes	Cattle	1	2	2	3
Inadequate Buffer	095202	Both	Both	0	0	1000	1000	Lawn	Lawn	No	No	1	3	1	3
Inadequate Buffer	098303	Both	Both	0	0	4500	4750	Crop field	Crop field	No	No	1	3	3	3
Inadequate Buffer	106102	Both	Both	0	0	1500	1500	Pasture	Pasture	No	goats and cows	1	2	2	3
Inadequate Buffer	112103	Both	Both	0	0	1500	1500	Lawn	Lawn	Yes	Cattle	1	2	2	2
Inadequate Buffer	115202	Both	Both	0	0	800	1500	Shrubs & small trees	Lawn	No	Horses	1	1	1	3
Inadequate Buffer	021103	Both	Both	0	0	600	600	Lawn	Lawn	No	No	2	3	2	4
Inadequate Buffer	041301	Both	Both	0	15	600	600	Crop field	Shrubs & small trees	No	No	2	2	1	2
Inadequate Buffer	071301	Both	Both	0	0	700	700	Lawn	Lawn	No	No	2	2	1	2
Inadequate Buffer	104301	Both	Both	20	5	3500	3500	Pasture	Pasture	No	Cattle	2	3	3	3
Inadequate Buffer	109202	Both	Both	0	0	750	750	Lawn	Lawn	No	No	2	1	3	3
Inadequate Buffer	004301	Right	Right		0		500	Forest	Shrubs & small trees	No	No	3	1	3	3
Inadequate Buffer	022304	Both	Both	0	0	400	400	Lawn	Pasture	No	No	3	4	1	4
Inadequate Buffer	022306	Left	Both	5		1500		Paved	Multiflora Rose	No	No	3	3	1	4
Inadequate Buffer	083105	Both	Neither	5	10	1000	2100	Paved	Shrubs & small trees	No	No	3	2	2	4
Inadequate Buffer	089202	Both	Both	0	10	1000	1700	Lawn	Lawn	No	No	3	2	2	3
Inadequate Buffer	093102	Left	Left	0		750		Crop field	Forest	No	No	3	3	3	4
Inadequate Buffer	093104	Left	Left	0		300		Pasture	Forest	No	No	3	3	2	4
Inadequate Buffer	095201	Both	Both	0	0	500	500	Lawn	Lawn	No	No	3	1	1	3
Inadequate Buffer	111103	Both	Both	0	10	500	500	Lawn	Lawn	No	No	3	2	2	3
Inadequate Buffer	116201	Both	Both	0	0	500	500	Pasture	Pasture	No	Cattle	3	1	1	3
Inadequate Buffer	119302	Both	Both	0	10	900	200	Shrubs & small trees	Lawn	Yes	No	3	3	3	3
Inadequate Buffer	121101	Both	Both	0	0	1000	500	Lawn	Lawn	No	No	3	2	2	3
Inadequate Buffer	121104	Right	Right		0		750	Shrubs & small trees	Lawn	No	No	3	2	2	4
Inadequate Buffer	128303	Both	Both	0	0	2000	200	Shrubs & small trees	Crop field	Yes	No	3	1	3	3
Inadequate Buffer	134301	Both	Both	0	20	1000	2250	Pasture	Lawn	No	Cattle	3	1	3	2
Inadequate Buffer	138302	Left	Left	0		1000		Lawn	Forest	No	No	3	3	3	3

	/			<u>`</u>	alti	Int	e) mitt	ofter let	Right	. /	Established	/		riita	
Problem	Site	s sit	Je ⁵ Un ⁵	adec Ni	atril entri	JHRIOTHE	other and	and set in the set of	LanduseRight	Recently	E BURE LIVESDOX	Seve	ind Could	ectability Acce	55 Netland
Inadequate Buffer	142301	Both	Both	0	0	600	600	Lawn	Lawn	No	No	3	1	1	2
Inadequate Buffer	009301	Both	Both	0	20	900	900	Shrubs & small trees	Shrubs & small trees	No	No	4	1	2	3
Inadequate Buffer	028101	Both	Both	0	0	300	150	Lawn	Lawn	No	No	4	3	2	4
Inadequate Buffer	036302	Both	Neither	15	15	175	175	Crop field	Crop field	No	No	4	1	1	4
Inadequate Buffer	060202	Both	Neither	20	20	6000	6000	Crop field	Crop field	No	No	4	3	4	4
Inadequate Buffer	097302	Both	Both	20	5	2500	2500	Crop field	Pasture	No	Cattle	4	3	3	4
Inadequate Buffer	111101	Both	Both	10	10	500	500	Lawn	Lawn	No	No	4	1	3	3
Inadequate Buffer	155101	Both	Both	0	0	1500	1500	Lawn	Lawn	No	No	4	2	2	2
Inadequate Buffer	156106	Left	Left	0		200		Lawn	Forest	No	No	4	2	3	4
Inadequate Buffer	163102	Both	Both	0	0	200	200	Pasture	Pasture	No	No	4	2	2	1
Inadequate Buffer	021302	Left	Left	5		500		Lawn	Forest	No	No	5	1	1	4
Inadequate Buffer	022102	Both	Both	0	0	50	50	Lawn	Lawn	No	No	5	3	2	2
Inadequate Buffer	022301	Right	Neither		15		250	Forest	Paved	No	No	5	5	1	5
Inadequate Buffer	028104	Both	Neither	10	10	300	100	Shrubs & small trees	Shrubs & small trees	Yes	No	5	3	2	5
Inadequate Buffer	028107	Left	Left	0		200		Pasture	Forest	No	No	5	2	3	4
Inadequate Buffer	031302	Both	Both	20	20	100	100	Shrubs & small trees	Shrubs & small trees	No	No	5	2	1	2
Inadequate Buffer	034301	Both	Both	10	10	300	300	Multiflora Rose	Multiflora Rose	No	No	5	2	2	2
Inadequate Buffer	034303	Both	Both	0	0	100	100	Power Lines	Power Lines	No	No	5	1	2	2
Inadequate Buffer	035303	Both	Both	0	0	300	300	Power Lines	Power Lines	No	No	5	1	2	4
Inadequate Buffer	048201	Both	Neither	0	0	250	250	Lawn	Lawn	No	No	5	1	1	1
Inadequate Buffer	052105	Both	Neither	5	10	300	150	Pasture	Pasture	Yes	No	5	1	2	3
Inadequate Buffer	067301	Both	Neither	40	10	600	600	Lawn	Crop field	Yes	No	5	1	1	2
Inadequate Buffer	081201	Right	Right		10		500	Forest	Pasture	Yes	Cattle	5	1	2	4
Inadequate Buffer	087103	Both	Both	40	20	1750	1750	Pasture	Pasture	No	Cattle	5	3	2	4
Inadequate Buffer	088102	Left	Left	0		300		Pasture	Forest	No	No	5	2	3	2
Inadequate Buffer	098302	Left	Both	10		1500		Crop field	Forest	No	No	5	2	3	3
Inadequate Buffer	122102	Both	Both	0	5	200	200	Lawn	Pasture	No	Horses	5	2	3	4
Inadequate Buffer	131102	Right	Right		0		150	Shrubs & small trees	Lawn	No	No	5	1	2	4
Inadequate Buffer	154306	Both	Both	10	20	650	650	Lawn	Lawn	No	No	5	1	1	3
Inadequate Buffer	156104	Right	Right		0		100	Lawn	Lawn	No	No	5	2	2	2
Inadequate Buffer	158301	Right	Neither		10		300	Forest	Lawn	No	No	5	1	3	4

·		_,,	,			,		, ,	,
Problem	Gile	Biotke	B ^e TH ^{pe}	Reason	Droph	n Depth	in seve	th conecta	ACCESS
Fish Barrier	014101	Total	Road crossing	Too high	12		3	4	1
Fish Barrier	022308	Total	Road crossing	Too high	6		3	3	1
Fish Barrier	034304	Total	Road crossing	Too high	12		3	4	3
Fish Barrier	112101	Total	Gradient Change	Too high	24		3	1	2
Fish Barrier	147103	Total	Instream pond	Too high	12		3	5	2
Fish Barrier	022101	Total	Sand Bags	Too high	12		4	3	2
Fish Barrier	028102	Total	Road crossing	Too high	8		4	5	2
Fish Barrier	035301	Total	Road crossing	Too shallow		1	4	2	2
Fish Barrier	053203	Total	Road crossing	Too high	10		4	1	1
Fish Barrier	053204	Total	Instream pond	Too high	18		4	2	2
Fish Barrier	067202	Total	Road crossing	Too high	12		4	3	1
Fish Barrier	077101	Total	Road crossing	Too high	12		4	3	2
Fish Barrier	112104	Temporary	Debris dam	Too high	36		4	1	2
Fish Barrier	156102	Total	Road crossing	Too high	30		4	4	2
Fish Barrier	007301	Total	Road crossing	Too high	5		5	3	1
Fish Barrier	008301	Temporary	Debris dam	Too high	18		5	1	1
Fish Barrier	009302	Partial	Natural falls	Too high	14		5	1	3
Fish Barrier	013303	Total	Road crossing	Too high	14		5	3	1
Fish Barrier	015102	Temporary	Beaver dam	Too high	40		5	2	3
Fish Barrier	018101	Temporary	Debris dam	Too high	8		5	1	2
Fish Barrier	022309	Temporary	Debris dam	Too high	30		5	1	1
Fish Barrier	028105	Temporary	Debris dam	Too high	12		5	2	3
Fish Barrier	031301	Partial	Natural falls	Too high	36		5	2	3
Fish Barrier	032302	Partial	Natural falls	Too high	24		5	2	4
Fish Barrier	032303	Partial	Natural falls	Too high	24		5	3	4
Fish Barrier	032306	Partial	Natural falls	Too high	24		5	3	4
Fish Barrier	035304	Temporary	Debris dam	Too high	18		5	1	2
Fish Barrier	035305	Partial	Natural falls	Too high	6		5	2	4
Fish Barrier	035306	Partial	Natural falls	Too high	18		5	2	4
Fish Barrier	038103	Total	Natural falls	Too high	8		5	2	4
Fish Barrier	038105	Total	Natural falls	Too high	6		5	2	4
Fish Barrier	039106	Total	Natural falls	Too high	12		5	2	3
Fish Barrier	044101	Total	Road crossing	Too high	6		5	3	2
Fish Barrier	045101	Temporary	Debris dam	Too high	24		5	1	3

Problem	Sile	Biotes	5 ^e 11 ^{pe}	Pesson	Droph	In Depth	in sever	th correcta	Access
Fish Barrier	052102	Total	Natural falls	Too high	18		5	3	3
Fish Barrier	053202	Total	Road crossing	Too high	6		5	1	1
Fish Barrier	063202	Temporary	Debris dam	Too high	18		5	1	2
Fish Barrier	063204	Total	Natural falls	Too high	48		5	2	2
Fish Barrier	071303	Partial	Natural falls	Too high	12		5	1	1
Fish Barrier	083101	Temporary	Debris dam	Too high	12		5	2	3
Fish Barrier	086101	Total	Natural falls	Too high	24		5	3	2
Fish Barrier	087101	Total	Natural falls	Too high	12		5	2	3
Fish Barrier	109201	Temporary	Beaver dam	Too high	60		5	2	1
Fish Barrier	128301	Temporary	Debris dam	Too shallow		2	5	1	3
Fish Barrier	130106	Total	Natural falls	Too high	20		5	3	2
Fish Barrier	131101	Total	Natural falls	Too high	12		5	3	2
Fish Barrier	139102	Total	Road crossing	Too high	8		5	3	2
Fish Barrier	146302	Temporary	Debris dam	Too high	24		5	1	1
Fish Barrier	154303	Temporary	Debris dam	Too high	18		5	2	2
Fish Barrier	156101	Total	Road crossing	Too high	8		5	4	1

Problem	Site	outenTW	R ^e PR ^e TH ^e	Location	PIPE Diameter	Un Chamely	juth Dische	ile Cò	0 ¹ 00	of severit	d coned	ability Access
Pipe Outfall	068301	Pond Drainage	Smooth Metal Pipe	Head of stream	12		Yes	Clear	None	3	3	3
Pipe Outfall	099101	Agricultural	Smooth Metal Pipe	Right bank	8		Yes	Clear	None	3	1	3
Pipe Outfall	106101	Pond Drainage	Earth Channel	Head of stream		24	Yes	Clear	None	3	3	2
Pipe Outfall	106104	Agricultural	Plastic	Left bank	4		Yes	Clear	None	3	3	2
Pipe Outfall	140103	Stormwater	Concrete Pipe	Head of stream	18		Yes	Clear	None	3	3	1
Pipe Outfall	156107	Stormwater	Plastic	Right bank	6		Yes	Clear	None	3	2	2
Pipe Outfall	154304	Unknown	Smooth Metal Pipe	Left bank	4		No			4	3	2
Pipe Outfall	054101	Stormwater	Earth Channel	Head of stream		36	No			5	1	1
Pipe Outfall	130101	Unknown	Plastic	Head of stream			No			5	1	3

Problem	Sile	THRE	Botto	NNUTRIN LENGT	M th Peter	nia Flow Sedif	entation vegit	Channel Post	crossing Lengt	, Above (H)	Below ^(P1) Sever	ity cone	dability Access
Channel Alteration	022302	Rip-rap	60	30	Yes	No	No	No			5	5	1
Channel Alteration	022305	Rip-rap	36	80	Yes	No	No	No			5	3	1
Channel Alteration	147102	Concrete	24	100	Yes	Yes	Yes	No			5	3	2
Channel Alteration	154302	Rip-rap	45	30	Yes	No	No	No			5	2	3

Trash Dumping

Problem	Sile	THRE	THEN	outer me	seure Exern	et'	ject? Owner	ype Owner W	ane seve	in con	ectability Access
Trash Dumping	063205	Residential	5		Single Site	Yes	Private		3	3	3
Trash Dumping	111104	Residential	1		Large Area	Yes	Private		4	1	2
Trash Dumping	039102	Residential	2		Single Site	No	Private		5	2	3
Trash Dumping	139101	Metal Barrels	1		Single Site	Yes	Private		5	1	4

Exposed Pipes

Problem	Site	Location of Pipe	THE	Dianete	(in) Length	(ft) Purpe	5 ⁵⁸ Di ⁵	anaros Col	l ^{ot} Oc	of seve	th conectat	ACCESS
Exposed Pipe	130105	Exposed across bottom	smooth metal	4	30	unknown	No			3	2	2
Exposed Pipe	130103	Above stream	smooth metal	5	20	unknown	No			4	3	2

Probern	Site	Date	Describe	Description	Potential Cause	Geve	in cone	Access
Unusual Condition	071302	05/03/2005	Water Color/Clarity	Red Iron-colored discharge	Runoff from barn uphill	3	5	1
Unusual Condition	105102	05/06/2005	Sediment	Excessive Sediment Deposition downstream	ATV Tracks and children's play area/fort, also some trash	3	1	2
Comment	039103	03/17/2005		Pond breach created heavily eroded and unstable banks.				
Comment	054101	05/11/2005		Drainage ditch				
Comment	130105			130105 Exposed Pipe may not be in use				
Comment	140101	05/04/2005		Stream is dried up, no water movement				

Appendix C: Results from second round of fieldwork

RESULTS -SECOND ROUND OF FIELDWORK

The Stream Corridor Assessment survey teams identified 92 potential environmental problem sites. At the time of the survey, the most frequently observed potential problem sites were erosion sites, reported at 32 sites. Other potential environmental problems recorded during the survey included: 25 inadequately forested stream buffers, 17 fish migration barriers, 7 pipe outfalls, 2 channel alterations, 2 trash dumping sites, 1 exposed pipes, and 6 unusual conditions. Additionally, crews recorded descriptive habitat condition data at 11 representative sites.

Table 5 presents a summary of survey results. Table 6 is a summary by stream reach.

Table 5. Summary of results from the second round of fieldwork for the Deer Creek Survey.

Potential Problems Identified	Number	Estimated Length	Very Severe	Severe	Moderate	Low Severity	Minor
Erosion	32	23,740 feet (4.5 miles)			20	9	3
Inadequate Buffer	25	36,000 feet (6.8 miles)	11	3	6	1	4
Fish Barrier	17				3	2	12
Pipe Outfall	7				2		5
Unusual Condition	6				2	3	1
Channel Alteration	2	350 feet			1		1
Trash Dumping	2						2
Exposed Pipe	1	2 feet					1
Total	92		11	3	34	15	29
Comments	1						
Representative Sites	11						

Stream Segment	Channel Alteration	Exposed Pipes	Erosion	Fish Barriers	Inadequate Buffers	Pipe Outfalls	Representative Sites	Trash Dumping	Unusual Conditions	Comments	Total
Cherry Hill Rd trib	1		8	2	11	2			1		25
Elbow Branch	1	1	4	3	3	3	2		1		18
Little Deer Creek			11	4	7	1	5	2	3	1	34
Trib Near Jackson Branch			6	7	3		1		1		18
Rock Hollow			3	1	1	1	3				9

Table 6. Summary of results from the second round of fieldwork by major stream reach.

Erosion Sites

The survey found 32 eroding stream banks over the length of 23,740 feet (4.5 miles) of stream. The severity and location of erosion sites is shown in Figure 14b, and 14c.

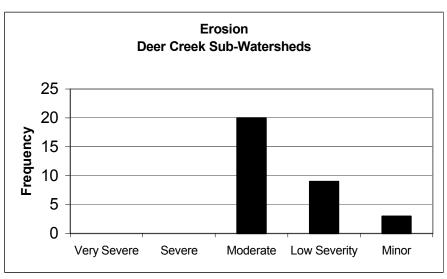


Figure 14a. Histograph showing the frequency of severity ratings given to erosion sites during the Deer Creek SCA survey.

Erosion Sites

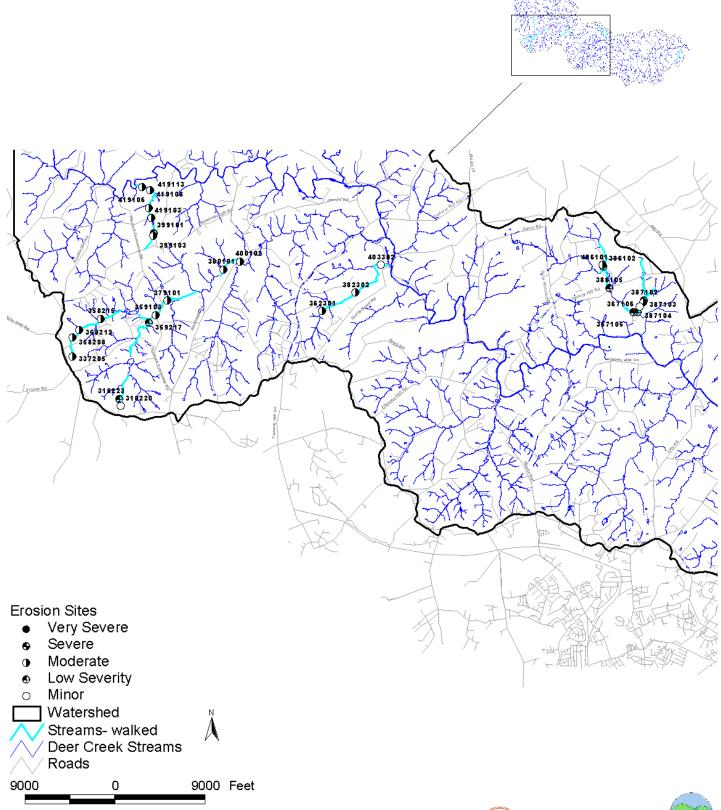
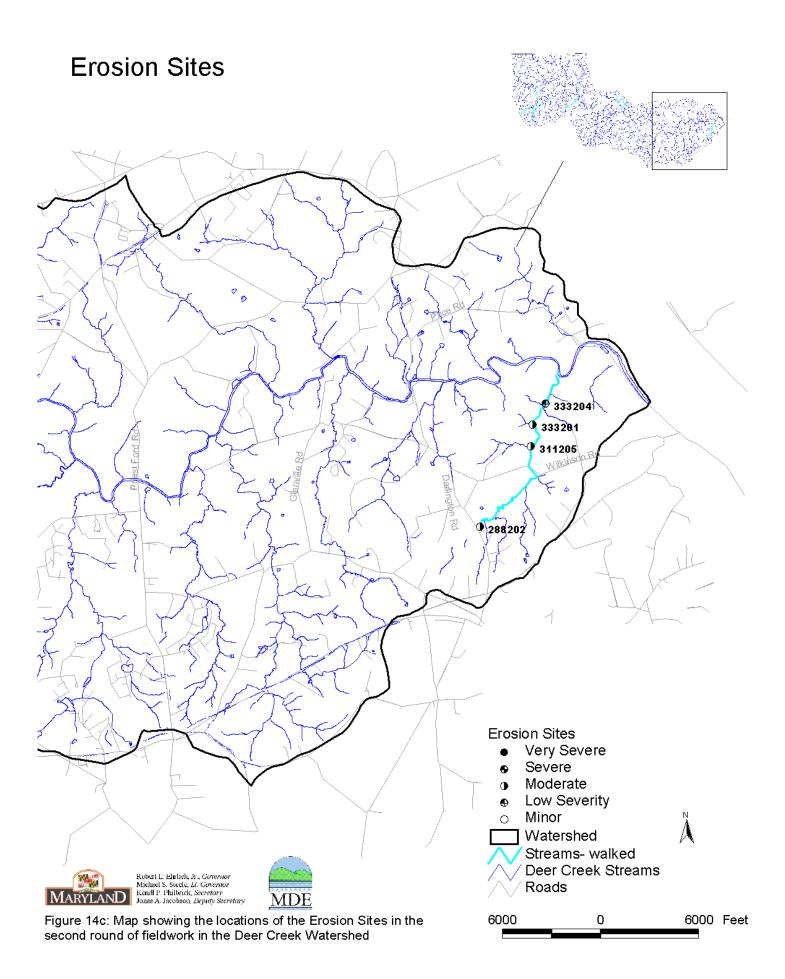


Figure 14b: Map showing the locations of the Erosion Sites in the second round of fieldwork in the Deer Creek Watershed



Covernor Governor cretary puty Secretary MDE



Inadequate Buffers

Survey crews identified 25 inadequate buffer sites with a total length of 36,000 feet (6.8 miles). The severity and location of inadequate buffer sites is shown in Figure 15b, and 15c. Fourteen of these sites are ranked as very severe or severe, while the other sites are moderate, of low severity, or minor (Figure 15a). Land use along the stream at inadequate buffer sites, were reported as mostly shrubs and small trees, lawn and pasture.

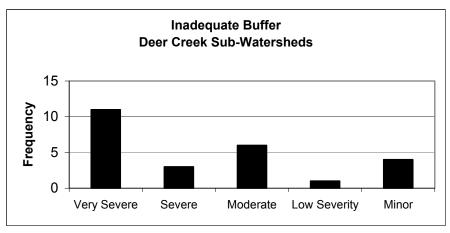


Figure 15a. Histograph showing the frequency of severity ratings given to inadequate buffer sites during the Deer Creek SCA survey.

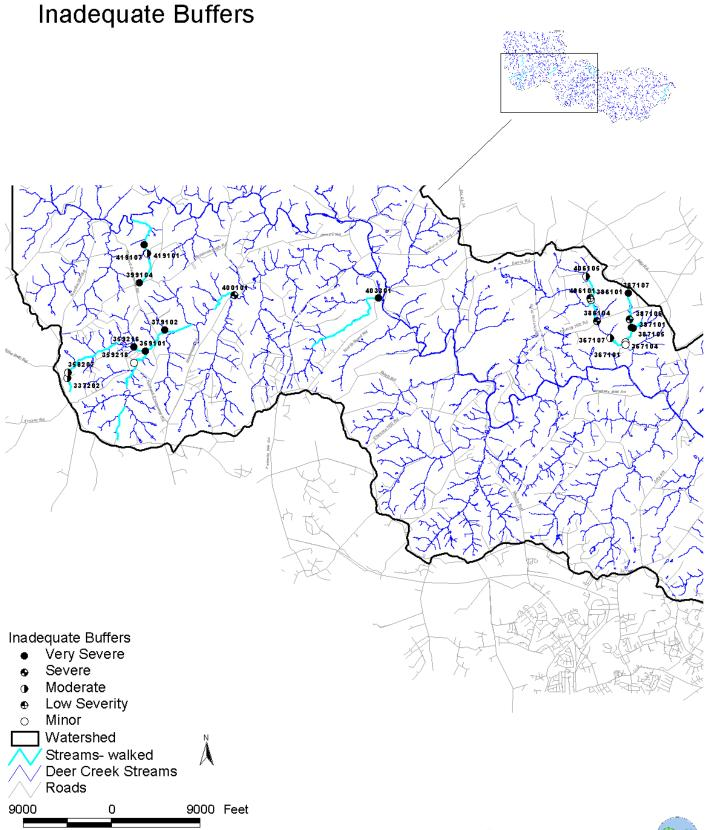
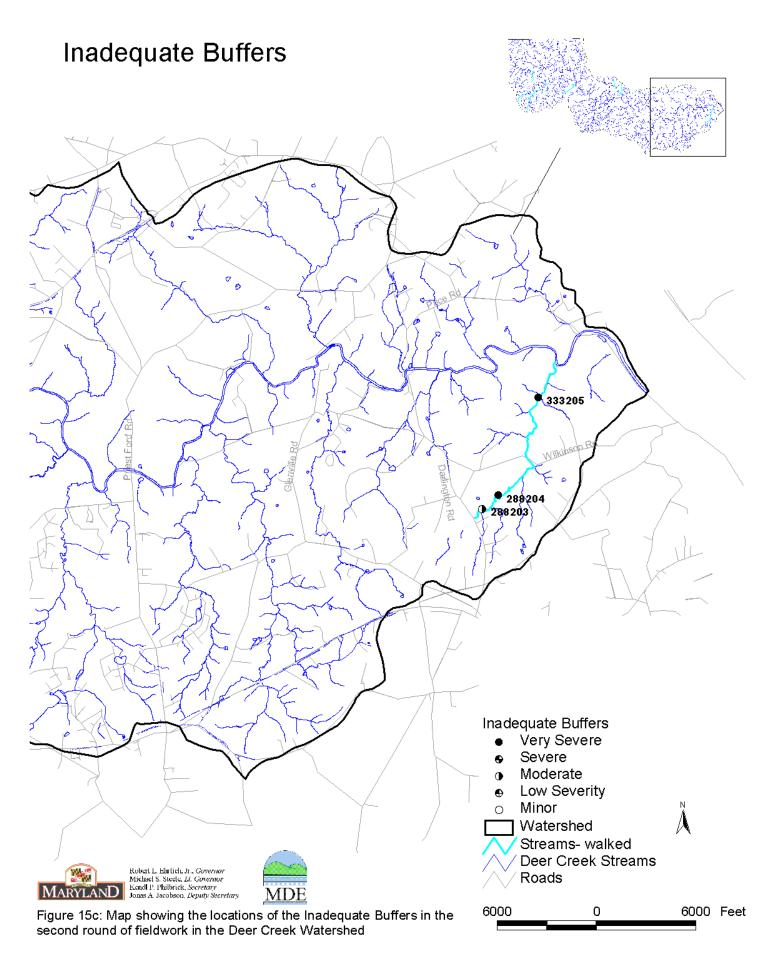


Figure 15b: Map showing the locations of the Inadequate Buffers in the second round of fieldwork in the Deer Creek Watershed







Fish Migration Barriers

The survey identified 17 fish migration barriers. The locations of fish blockages are shown in Figure 16b and 16c. Fish barriers in this watershed are due natural falls (4), road crossings (3), debris dams (8), and instream ponds (1). Three of these sites received a moderate rating.

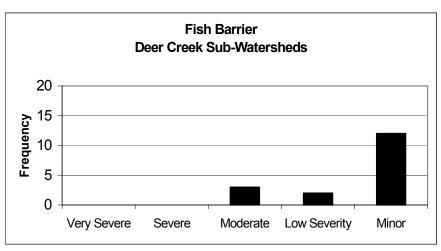


Figure 16a. Histograph showing the frequency of severity ratings given to fish barrier sites during the Deer Creek SCA survey.

Fish Barriers

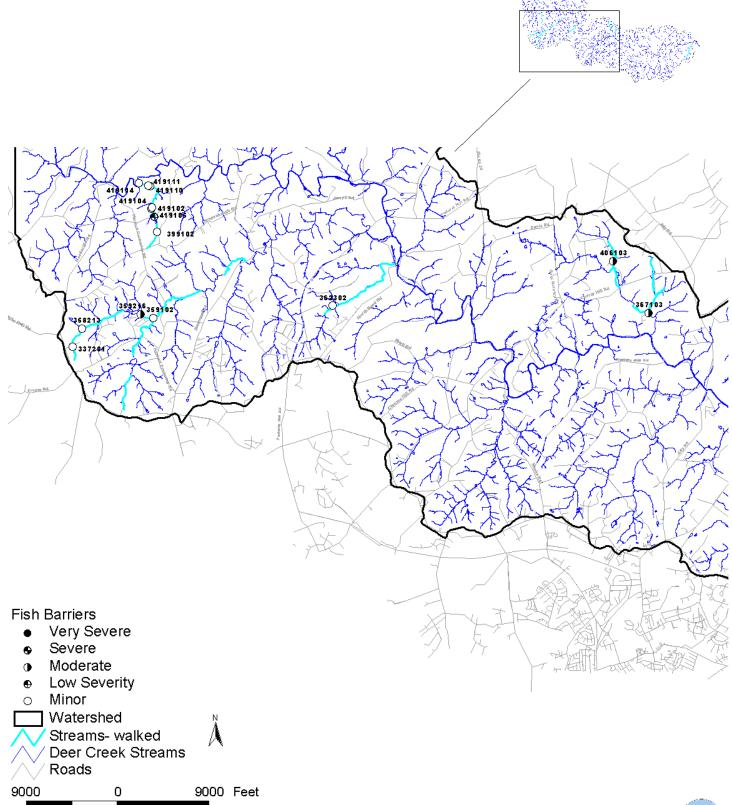
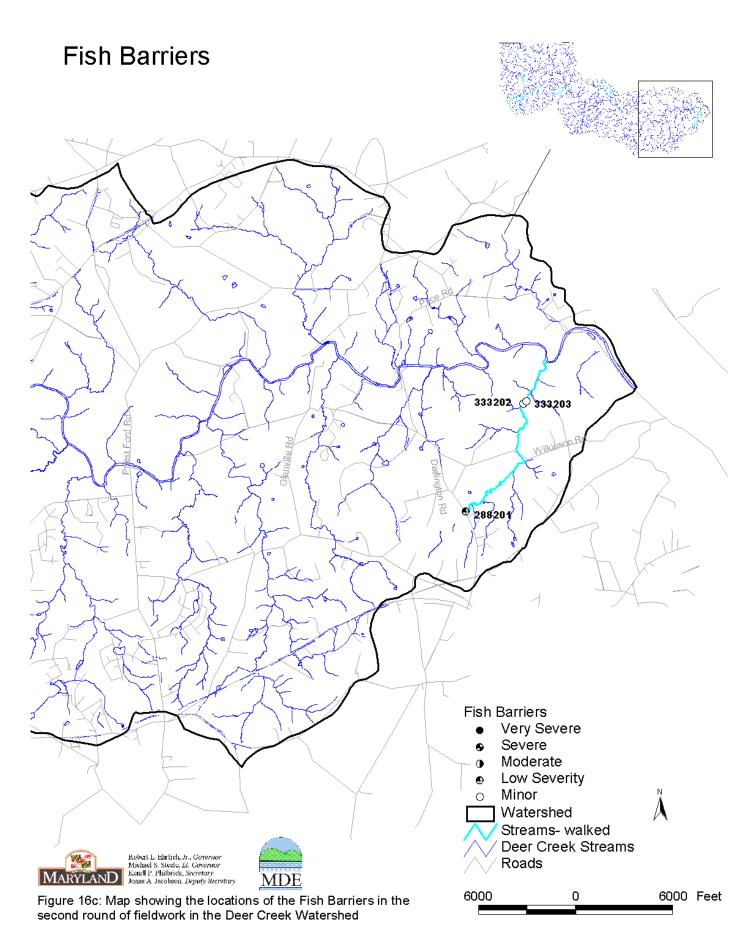


Figure 16b: Map showing the locations of the Fish Barriers in the second round of fieldwork in the Deer Creek Watershed







Pipe Outfalls

The survey crew identified a total of 7 pipe outfalls. The severity and location of pipe outfall sites is shown in Figure 17b and 17c. Two of the pipes had a discharge. Both were clear with no odor. The pipes were rated as moderate. The remaining pipes did not have any discharge.

No immediate follow up actions were taken as part of this study to determine the source of the color coming from the pipe. In addition, we made no estimate of the amount of fluid released from the pipes.

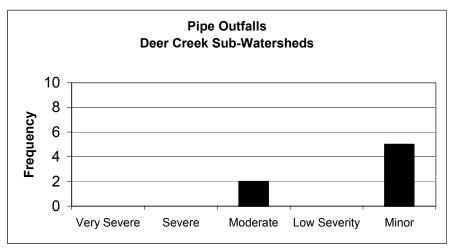


Figure 17a. Histograph showing the frequency of severity ratings given to pipe outfalls sites during the Deer Creek SCA survey.

Pipe Outfalls

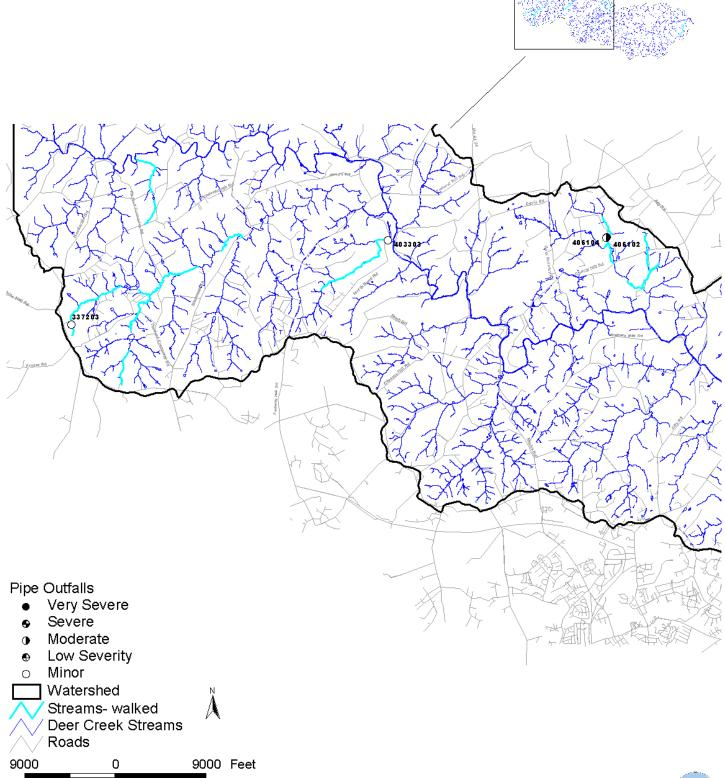
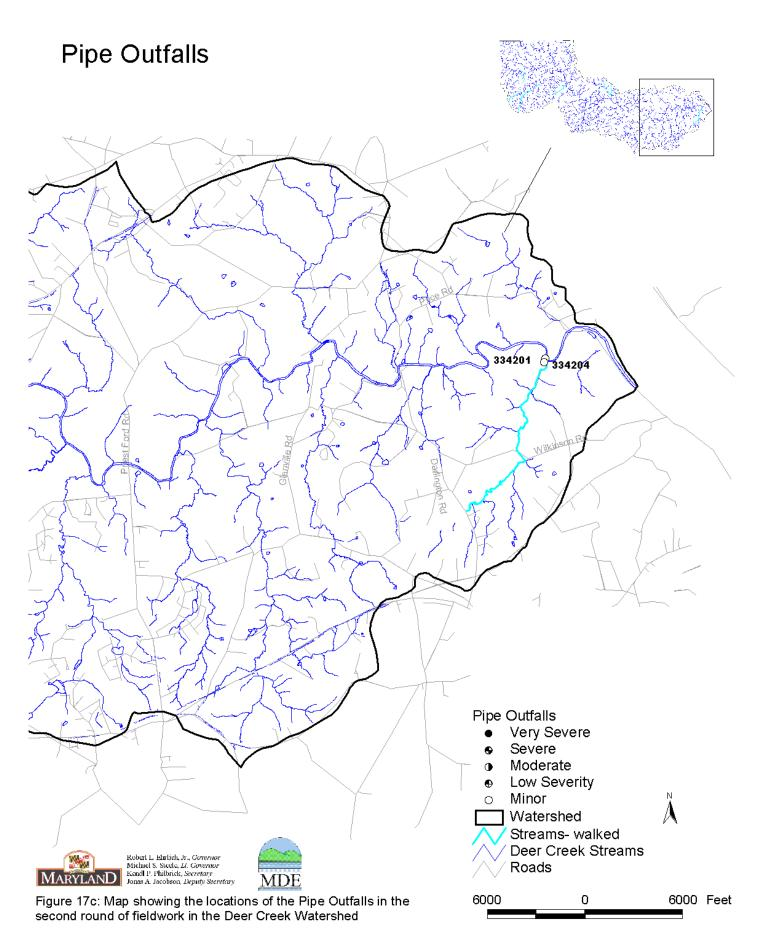


Figure 17b: Map showing the locations of the Pipe Outfalls in the second round of fieldwork in the Deer Creek Watershed







Unusual Conditions or Comments

The survey crew identified 6 unusual conditions and 1 comment. The severity and location of unusual condition sites is shown in Figure 18b. Two unusual conditions were where there were tractor/truck stream crossings. One of which was indicated to have some sediment issues. Site 399105 was reported to have excessive algae. Site 358211 was an area where the stream has been piped. Site 386103 is a place where sand bags have been places in the stream to enhance a stone weir to create a pond. Site 337204 is an area where rocks have been placed as bank stabilization.

The comment site indicated an area where wood had been dumped in the steam.

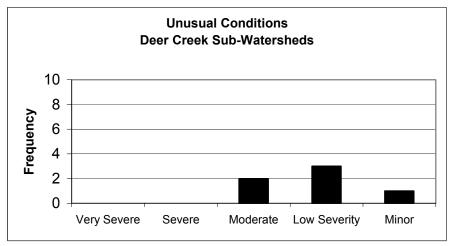


Figure 18a. Histograph showing the frequency of severity ratings given to unusual condition sites during the Deer Creek SCA survey.

Unusual Conditions

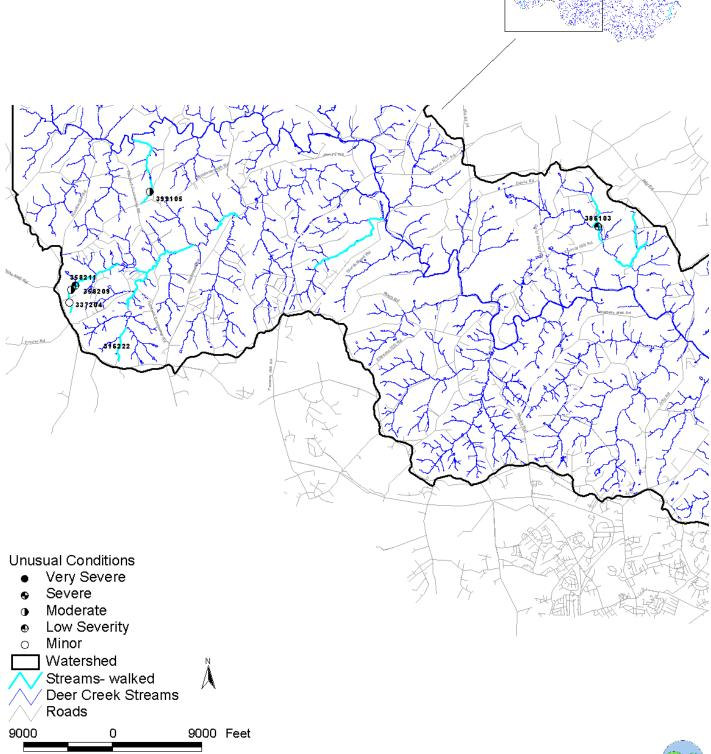
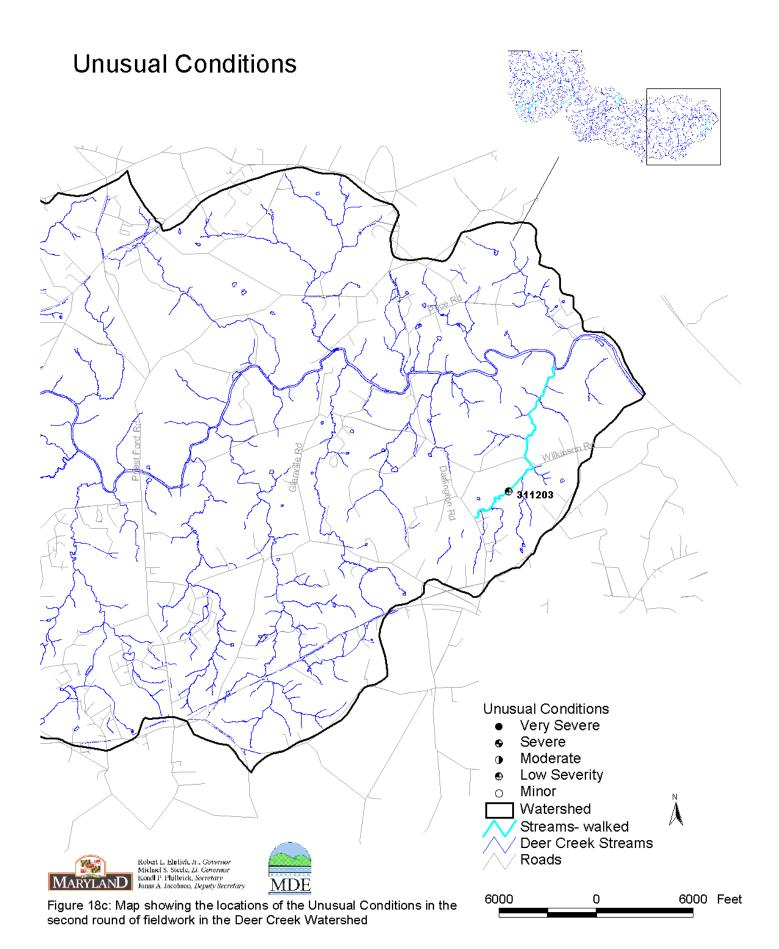


Figure 18b: Map showing the locations of the Unusual Conditions in the second round of fieldwork in the Deer Creek Watershed





Channel Alterations

Results of this survey show recognizably altered stream channels at 2 sites. The severity and location of channel alteration sites is shown in Figure 19a and 19b. The total length of stream affected by channelization is estimated to be 350 feet.

Restoring channel alteration sites can increase fish and wildlife habitat and may allow for more time for nutrient uptake in the waterway. In its simplest form, restoration for earth channels would include allowing vegetation and/or tree roots to stabilize the sediment along the channel, causing sinuosity to re-form naturally. This sinuosity may reform within the bed of the channelization or along its banks, depending on the site and the depth of the channel alteration.

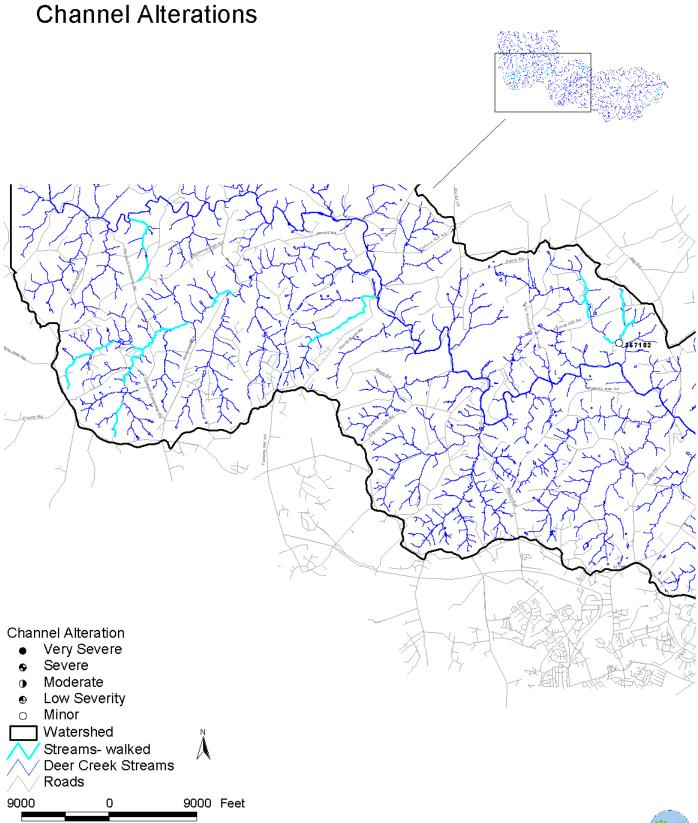
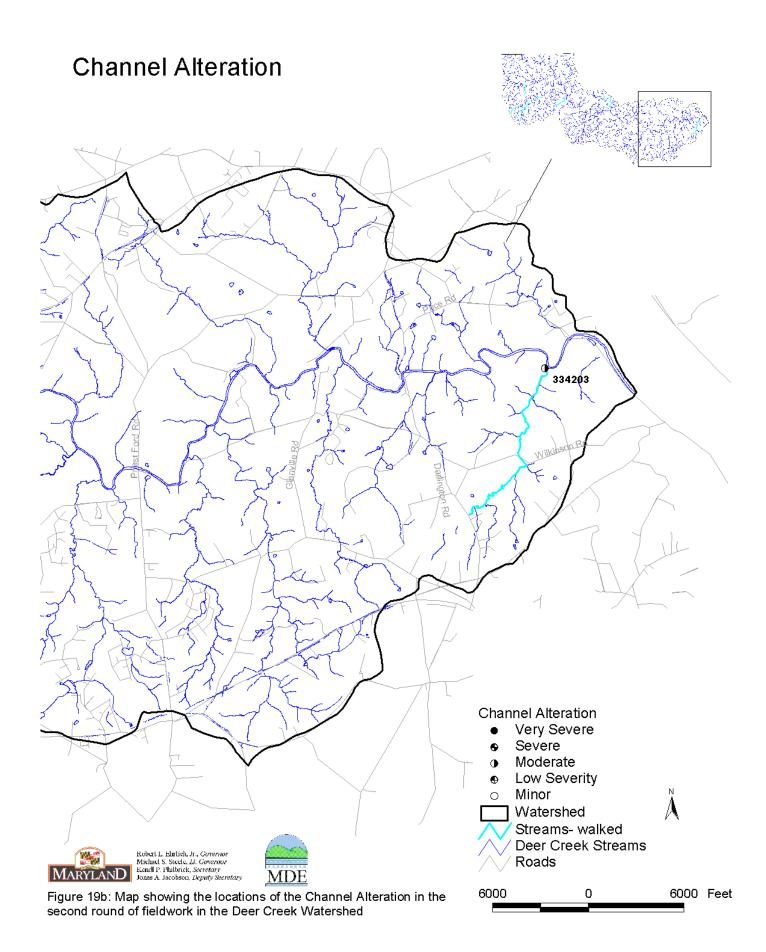


Figure 19a: Map showing the locations of the Channel Alterations in the second round of fieldwork in the Deer Creek Watershed







Trash Dumping

Survey crews found two trash dumping sites (Figure 20). At Site 316221 some construction trash had been dumped. At Site 337206 fencing had been dumped. Both sites were given minor severity ratings.

Trash Dumping

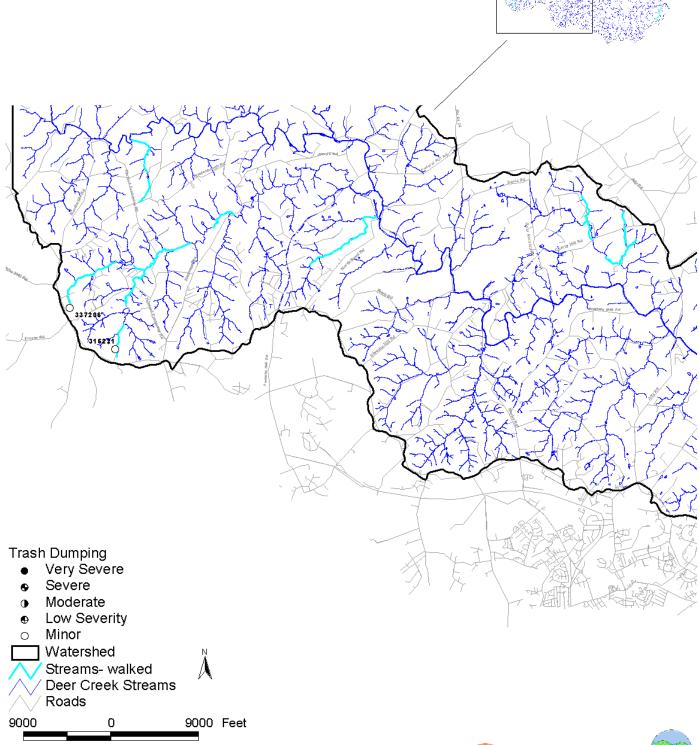
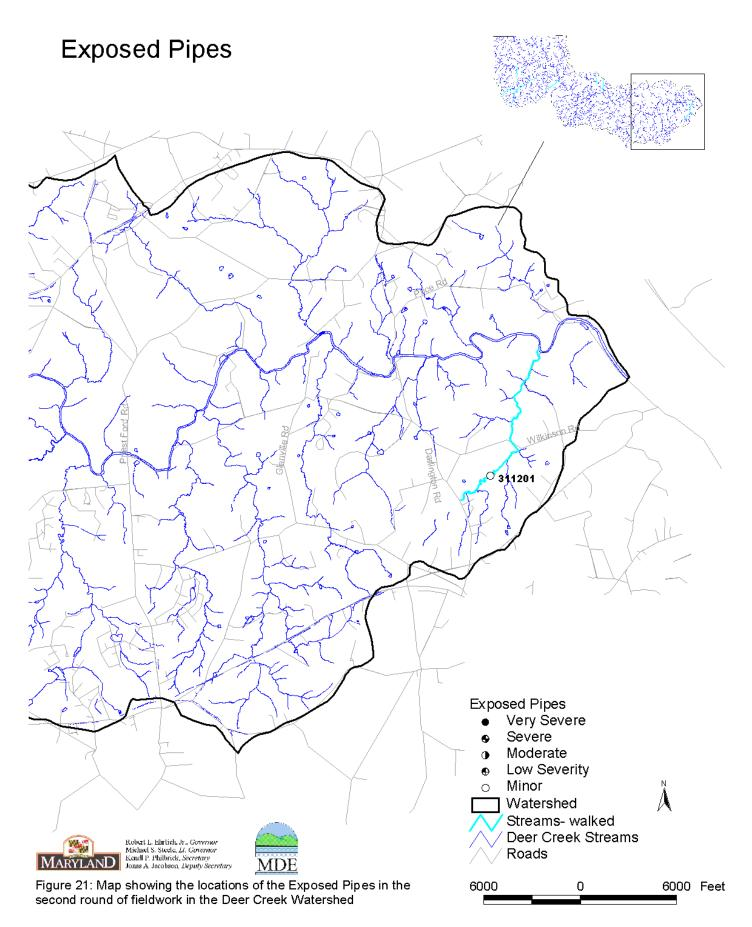


Figure 20: Map showing the locations of the Trash Dumping in the second round of fieldwork in the Deer Creek Watershed



Exposed Pipes

Field crews observed one exposed pipe during the survey. The one pipe was rated minor in severity. The pipe was reported to not have any discharge at the time of the survey. Location of this site is shown in Figure 21.



Representative Sites

Survey crews evaluated 11 representative sites in the Deer Creek streams. Attachment sites for macroinvertebrates rated mostly optimal to suboptimal. Embeddedness was found to be mostly suboptimal. The bottom of some streams were covered in sand or silt. Shelter for fish was varied from stream to stream. Channel Alteration rates the amount of man-made changes to the stream channel. Five of the representative sites indicate that there was some alteration to the channel. There was some sediment deposition at the some of the representative sites. The condition of the banks were rated to be mostly marginal or suboptimal. There were some areas of erosion. For riparian vegetative zone width the sites were rated to be mainly optimal or suboptimal. This indicates in the some spots where the representative sites were, the areas were forested. There were areas where the rating was marginal or poor.

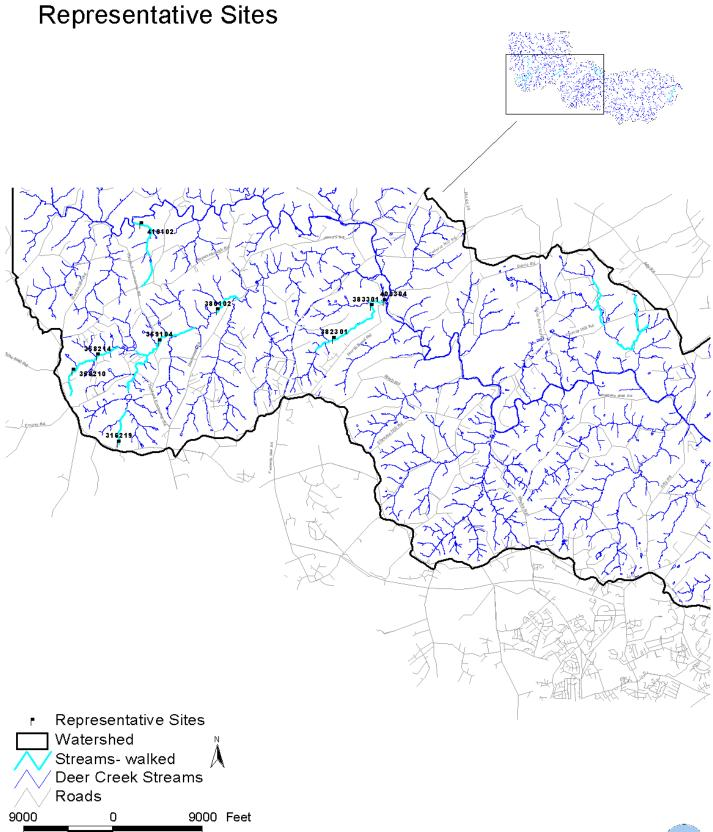
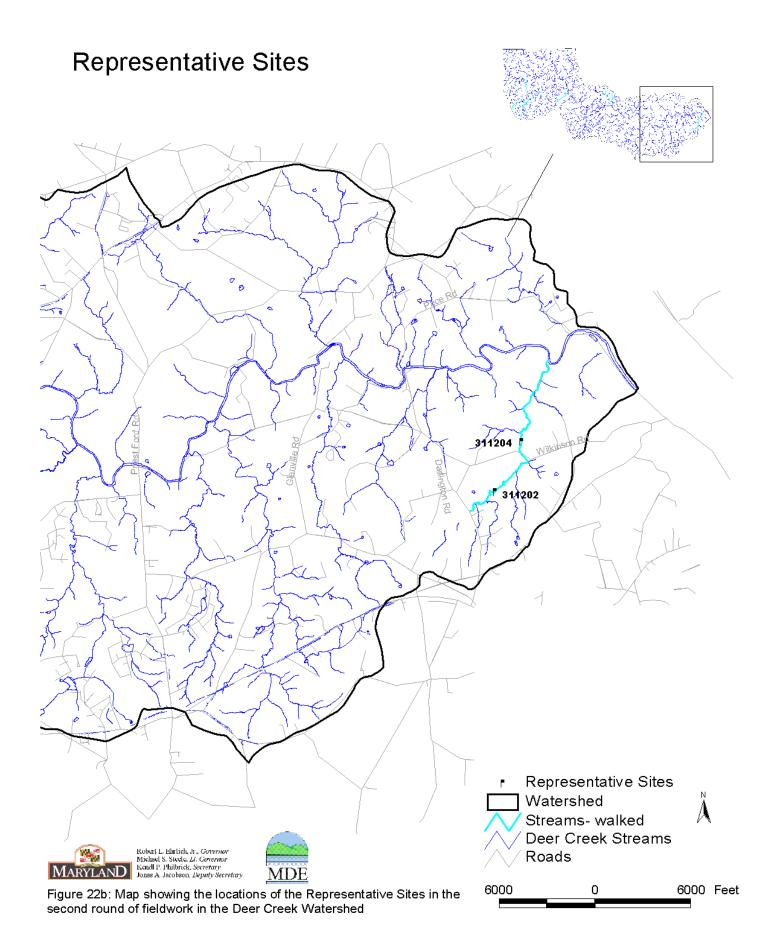


Figure 22a: Map showing the locations of the Representative Sites in the second round of fieldwork in the Deer Creek Watershed







Listing of Sites by Site Number for the second round of fieldwork

511201 Exposed Pipe 5 1 3 47038.00122 214411.28582 Elbow Branch 334203 Channel Alteration 3 4 1 471318.35966 216930.12283 Elbow Branch 286702 Fish Barrier 4 4 469804.89937 211418.81395 Elbow Branch 288202 Frosion 3 1 469902.4481.12418.81395 Elbow Branch 288202 Inadequate Buffer 1 3 470307.0042 214543.1432.45801 Elbow Branch 288204 Inadequate Buffer 1 3 470328.21021 214514.3432.45801 Elbow Branch 211202 Representative Site - 470329.21021 214591.43624 Elbow Branch 311205 Linoson 3 4 4 470855.56318 215660.74612 Elbow Branch 311205 Erosion 5 3 2 440081.85669 216990.68530 Utile Deer Creek 316219 Representative Site - 40032.5256 21598.56314 Elbow Branch	Site	Problem	Severity	Correctability	Access	X_COORD	Y COORD	STREAM
334203 Channel Alteration 3 4 1 47/318.35966 216930.12283 Elkow Branch 386/102 Channel Alteration 5 3 1 455775.07300 216428.13985 Chenry Hill 288201 Fish Barrier 4 4 1 469966.49901 214148.81201 Elkow Branch 288202 Erosion 3 3 47006.63221 214356.30470 Elkow Branch 288203 Inadequate Buffer 1 3 3 470307.00442 214564.30470 Elkow Branch 311203 Insusal Condition 4 4 3 470502.0773 214454.10477 Elkow Branch 311204 Representative Site - 470085.56318 216600.74612 Elkow Branch 311205 Erosion 5 3 2 400083.93214 21644.24699 Utile Deer Creek 316221 Trash Dumping 5 2 2 40048.8664 216506.0331 Little Deer Creek 316222 Erosion 3 4	-							
288201 Fish Barrier 4 4 1 468864.89937 214149.81386 Elbow Branch 288202 Errosion 3 3 1 469906.24831 214163.42021 Elbow Branch 288203 Inadequate Buffer 1 3 470016.5521 214312.55801 Elbow Branch 288204 Inadequate Buffer 1 3 470016.5521 214454.4024 Elbow Branch 311204 Representative Site 470642.95211 214549.4024 Elbow Branch 311205 Frosion 3 4 470842.95211 214549.4024 Elbow Branch 316220 Errosion 5 3 2 440083.03214 214543.42649 Little Deer Creek 316221 Trosion 3 4 470885.05850 Little Deer Creek 316222 Comment 440038.05809 216648.90852 Little Deer Creek 33200 Fish Barrier 5 3 470894.91741 21621.01851 Elbow Branch 332020 Fish Barrier 5	334203		3	4	1	471318.35966	216930.12283	Elbow Branch
288201 Fish Barrier 4 4 1 469864.88937 214149.1398 Ebow Branch 288202 Erosion 3 3 1 469906.24831 214163.62021 Ebow Branch 288203 Inadequate Buffer 1 3 470016.5321 214154.30470 Ebow Branch 288204 Inadequate Buffer 1 3 470307.00442 214564.30470 Ebow Branch 211202 Representative Site 470323.01062 21451.34924 Ebow Branch 311204 Representative Site 470842.95211 214645.14057 Ebow Branch 311205 Frosion 3 4 4 47085.65611 21560.74812 Ebow Branch 311205 Frosion 5 3 2 44004.36660 216590.05830 Little Deer Creek 316221 Trash Dumping 5 2 2 44004.36660 216590.6530 Little Deer Creek 33202 Fish Barrier 5 3 4 470939.97741 216163.4557 Ebow Branch	367102	Channel Alteration	5	3	1	455775.07909	219248.19395	Cherry Hill
288202 Erosion 3 3 1 466906.24831 214163.62021 Elbow Branch 288204 Inadequate Buffer 3 2 3 470016.03621 214312.5601 Elbow Branch 311202 Representative Site 470329.31096 214513.43624 Elbow Branch 311203 Junusual Condition 4 4 3 47050.07042 214563.430470 Elbow Branch 311203 Representative Site 470842.95211 214645.14057 Elbow Branch 316210 Erosion 3 4 470855.56318 215690.74612 Elbow Branch 316220 Erosion 5 3 2 440041.86569 215690.74612 Elbow Branch 316221 Trash Dumping 5 2 2 440041.86569 216590.58530 Little Deer Creek 316222 Erosion 3 4 54.70689.9722 216646.45561 Elbow Branch 333204 Erosin 3 4.7039.82792 216646.45561 Elbow Branch 333201 </td <td></td> <td>Fish Barrier</td> <td>4</td> <td>4</td> <td>1</td> <td></td> <td></td> <td></td>		Fish Barrier	4	4	1			
288204 Inadequate Buffer 1 3 3 470307.00442 214564.30470 Elbow Branch 311202 Representative Site 470329.31095 214451.43624 Elbow Branch 311203 Jusual Condition 4 4 3470502.09723 214464.14057 Elbow Branch 311204 Representative Site 470842.95211 215459.99970 Elbow Branch 311205 Forsion 3 4 470845.6518 216500.74612 Elbow Branch 311205 Forsion 5 2 2 440041.86569 216580.58530 Little Deer Creek 316221 Comment 440038.25644 216590.58530 Little Deer Creek 33202 Erosion 3 4 5 470889.51616 216054.89575 Elbow Branch 33202 Erosion 3 4 70939.9772 216164.95651 Elbow Branch 33204 Erosion 4 3 1 471121.66544 216438.6757 Elbow Branch 332040 Pipe Outfall		Erosion	3	3	1	469906.24831	214163.62021	Elbow Branch
288204 Inadequate Buffer 1 3 3 470307.00442 214564.30470 Elbow Branch 311203 Unusual Condition 4 4 470329.31095 214451.43624 Elbow Branch 311204 Representative Site 4703429.95211 215459.99970 Elbow Branch 311205 Erosion 3 4 470855.6518 21660.74612 Elbow Branch 311205 Erosion 5 3 2 440043.95244 21643.24699 Little Deer Creek 316221 Crosion 5 2 2 440043.95264 216596.058530 Little Deer Creek 316222 Erosion 4 3 3 440038.05809 216649.99825 Little Deer Creek 33202 Fish Barrier 5 2 3 470989.9712 216166.45551 Elbow Branch 33204 Erosion 4 3 1 471121.6654 21643.86757 Elbow Branch 33204 Erosion 4 3 1 471339.2302 216	288203	Inadequate Buffer	3	2	3	470016.63521	214312.55801	Elbow Branch
S11202 Representative Site 470329 31095 214513.43624 Eliow Branch 311203 Junusual Condition 4 4 3 470502.09723 214645.14057 Eliow Branch 311204 Representative Site 470342.9511 215469.09970 Eliow Branch 316210 Representative Site 440086.41898 216368.24264 Little Deer Creek 316220 Erosion 5 2 2 440083.93214 216434.24699 Little Deer Creek 316222 Forsion 4 3 3 440038.25564 216590.58530 Little Deer Creek 33202 Fish Barrier 5 3 4 47039.99726 216646.399852 Little Deer Creek 33202 Fish Barrier 5 3 4 47039.99726 216646.34555 Eliow Branch 332020 Fish Barrier 5 3 47039.99726 216646.99852 Little Deer Creek 33204 Forjoon 4 3 1 471124.65644 216438.67757 Eliow Branch			1	3	3			
311204 Representative Site 470842 95211 215459.99970 Elbow Branch 311205 Erosion 3 4 470855.65318 215607.4612 Elbow Branch 311204 Representative Site 440085.95318 216607.4612 Elbow Branch 316219 Representative Site 440083.93214 216434.24699 Little Deer Creek 316221 Trash Dumping 5 2 2 440018.85694 21659.05853.01 Little Deer Creek 316222 Erosion 4 3 3 440038.08890 216648.99852 Little Deer Creek 313202 Fish Barrier 5 2 3 470989.91761 216645.45551 Elbow Branch 333203 Indequate Buffer 1 4 147145.66444 216436.01453 Elbow Branch 333205 Indequate Buffer 1 2 47139.82309 216994.8158 Elbow Branch 334201 Pipe Outfall 5 1 2 47139.82309 21694.8158 Elbow Branch 334204 <						470329.31095	214513.43624	Elbow Branch
311205 Erosion 3 4 4 470855.56318 215660.74612 Elbow Branch 316202 Frosion 5 3 2 440008.393214 216368.2264 Little Deer Creek 316221 Trash Dumping 5 2 2 440013.82564 216590.58530 Little Deer Creek 316222 Comment 440038.08809 216648.99652 Little Deer Creek 316223 Erosion 3 4 5 470898.51616 216053.65374 Elbow Branch 333201 Erosion 3 4 5 470898.99726 216165.45515 Elbow Branch 333202 Fish Barrier 5 2 3 470939.99726 21634.0453 Elbow Branch 333204 Erosion 4 3 1 47112.65644 216438.67575 Elbow Branch 33204 Pipe Outfall 5 1 2 471339.82309 216994.99158 Elbow Branch 334204 Pipe Outfall 5 1 2 471339.	311203		4	4	3	470502.09723	214645.14057	Elbow Branch
311205 Erosion 3 4 4 470855.56318 215660.74612 Elbow Branch 316202 Frosion 5 3 2 440008.393214 216368.2264 Little Deer Creek 316221 Trash Dumping 5 2 2 440013.82564 216590.58530 Little Deer Creek 316222 Comment 440038.08809 216648.99652 Little Deer Creek 316223 Erosion 3 4 5 470898.51616 216053.65374 Elbow Branch 333201 Erosion 3 4 5 470898.99726 216165.45515 Elbow Branch 333202 Fish Barrier 5 2 3 470939.99726 21634.0453 Elbow Branch 333204 Erosion 4 3 1 47112.65644 216438.67575 Elbow Branch 33204 Pipe Outfall 5 1 2 471339.82309 216994.99158 Elbow Branch 334204 Pipe Outfall 5 1 2 471339.	311204	Representative Site				470842.95211	215459.99970	Elbow Branch
316220 Erosion 5 3 2 440083.93214 216434.24699 Little Deer Creek 316221 Trash Dumping 5 2 2 440041.86569 216590.6530 Little Deer Creek 316222 Comment 440038.25564 216598.0131 Little Deer Creek 333201 Erosion 3 4 5 470898.51616 216053.65374 Elbow Branch 333202 Fish Barrier 5 3 4 470939.99726 216156.45551 Elbow Branch 333203 Fish Barrier 5 1 4 471121.66544 21634.01453 Elbow Branch 333204 Erosion 4 3 1 4711319.82309 21694.89158 Elbow Branch 334201 Pipe Outfall 5 1 2 471339.82309 21694.89158 Elbow Branch 334202 Pipe Outfall 5 1 4 471319.20424 216934.99158 Elbow Branch 334204 Pipe Outfall 5 2 2 <		Erosion	3	4	4		215660.74612	Elbow Branch
316221 Trash Dumping 5 2 2 440041.86569 216590.58530 Little Deer Creek 316222 Comment 440038.25564 216580.10331 Little Deer Creek 316223 Erosion 3 440038.08890 216648.98652 Little Deer Creek 33201 Erosion 3 4 470889.51616 216654.65511 Elbow Branch 332020 Fish Barrier 5 2 3 470994.97141 21634.61453 Elbow Branch 33204 Erosion 4 3 1 471121.66544 216346.01453 Elbow Branch 33204 Erosion 4 3 1 471121.66547 216346.01453 Elbow Branch 334204 Pipe Outfall 5 1 2 471339.82309 216994.89158 Elbow Branch 337201 Fish Barrier 5 3 5 438558.10668 218216.99662 Little Deer Creek 337204 Unusual Condition 5 2 2 438650.00052 218135.37579	316219	Representative Site				440086.41898	216368.28264	Little Deer Creek
316222 Comment 440038.25564 216598.01331 Little Deer Creek 33201 Erosion 3 440038.08890 216648.99862 Little Deer Creek 33202 Fish Barrier 5 3 470989.97141 216213.08153 Elbow Branch 33202 Fish Barrier 5 2 3470994.97141 216213.08153 Elbow Branch 33204 Erosion 4 3 1 471121.66544 216436.61453 Elbow Branch 33204 Frosion 4 3 1 471121.66544 216436.01453 Elbow Branch 33205 Inadequate Buffer 1 4 1 471339.82309 216994.89158 Elbow Branch 334201 Pipe Outfall 5 1 2 471339.82309 216994.89158 Elbow Branch 334202 Pipe Outfall 5 1 471339.82309 216994.89158 Elbow Branch 334204 Pipe Outfall 5 2 438558.6322 21823.7576 Elbow Branch 337205<	316220		5	3	2	440083.93214	216434.24699	Little Deer Creek
316222 Comment 440038.25564 216598.01331 Little Deer Creek 333203 Erosion 3 440038.08890 216648.99852 Little Deer Creek 333201 Erosion 3 4 5 470089.91516 216053.65374 Elbow Branch 333202 Fish Barrier 5 2 3 470994.97141 216213.08153 Elbow Branch 333204 Erosion 4 3 1 471121.66544 216436.01453 Elbow Branch 333205 Inadequate Buffer 1 4 1 471045.60457 216394.89158 Elbow Branch 334201 Pipe Outfall 5 1 2 471339.82309 216994.89158 Elbow Branch 334202 Pipe Outfall 5 1 1 47139.82309 216994.89158 Elbow Branch 334201 Pipe Outfall 5 1 1 47139.82309 216994.89158 Elbow Branch 334202 Pipe Outfall 5 2 438555.056829 21823.7576	316221	Trash Dumping	5	2	2	440041.86569	216590.58530	Little Deer Creek
33201 Erosion 3 4 5 470889.51616 216053.65374 Elbow Branch 33202 Fish Barrier 5 3 4 470939.99726 216156.45551 Elbow Branch 33204 Erosion 4 3 1 471021.6644 216183.08153 Elbow Branch 33204 Erosion 4 3 1 471121.6644 216346.01453 Elbow Branch 334201 Pipe Outfall 5 1 2 471339.82309 216994.89158 Elbow Branch 334204 Pipe Outfall 5 1 1 47131.9.2202 216928.12579 Elbow Branch 337201 Fish Barrier 5 3 5 438558.10668 218216.99862 Little Deer Creek 337202 Inadequate Buffer 3 2 2 438680.6005 218123.37679 Little Deer Creek 337205 Frosion 3 4 3 438621.97824 217932.92873 Little Deer Creek 337205 Frosion 3	316222	· · ·				440038.25564	216598.01331	Little Deer Creek
333201 Erosion 3 4 5 470889.51616 216053.65374 Elbow Branch 333202 Fish Barrier 5 3 4 470939.99726 216163.45551 Elbow Branch 333203 Fish Barrier 5 2 3 470994.97141 216213.08153 Elbow Branch 333204 Forsion 4 3 1 471121.66544 216346.01453 Elbow Branch 334204 Pipe Outfall 5 1 2 471339.82309 216994.89158 Elbow Branch 334204 Pipe Outfall 5 1 1 471319.822042 216928.12579 Elbow Branch 337201 Fish Barrier 5 3 5 438558.10668 218216.99862 Little Deer Creek 337202 Inadequate Buffer 3 2 3 438569.03843 218122.3434 Little Deer Creek 337205 Frosion 3 4 3 438621.97824 217932.92873 Little Deer Creek 337205 Frosion	316223	Erosion	4	3	3	440038.08890	216648.99852	Little Deer Creek
33203 Fish Barrier 5 2 3 470994.97141 216213.08153 Elbow Branch 33204 Erosion 4 3 1 471121.66544 216438.67575 Elbow Branch 33203 Inadequate Buffer 1 4 1 471133.82309 216994.89158 Elbow Branch 334201 Pipe Outfall 5 1 2 471339.82309 216994.89158 Elbow Branch 334204 Pipe Outfall 5 1 2 471339.82309 216994.89158 Elbow Branch 334204 Pipe Outfall 5 1 471339.82309 218094.89158 Elbow Branch 337202 Inadequate Buffer 3 2 3 483558.65329 218218.99862 Little Deer Creek 337204 Unusual Condition 5 2 2 438640.0005 218178.161250 Little Deer Creek 337205 Erosion 3 4 3 438624.74616 218400.75743 Little Deer Creek 358207 Inadequate Buffer <td></td> <td>Erosion</td> <td>3</td> <td>4</td> <td>5</td> <td>470889.51616</td> <td>216053.65374</td> <td>Elbow Branch</td>		Erosion	3	4	5	470889.51616	216053.65374	Elbow Branch
333204 Erosion 4 3 1 471121.66544 216348.67575 Elbow Branch 333205 Inadequate Buffer 1 4 1 471045.60457 216346.01453 Elbow Branch 334201 Pipe Outfall 5 1 2 471339.82309 216994.89158 Elbow Branch 334202 Pipe Outfall 5 1 1 471319.20242 216928.12579 Elbow Branch 337201 Fish Barrier 5 3 5 438558.10668 218216.99862 Little Deer Creek 337202 Inadequate Buffer 3 2 3 438558.65329 218238.7055 Little Deer Creek 337204 Unusual Condition 5 2 2 438680.0005 218136.37574 Little Deer Creek 337205 Erosion 3 4 3 438624.197824 217932.92873 Little Deer Creek 358207 Inadequate Buffer 3 3 438624.98434 217881.61250 Little Deer Creek 358209 Unus	333202	Fish Barrier	5	3	4	470939.99726	216165.45551	Elbow Branch
333204 Erosion 4 3 1 471121.66544 216348.67575 Elbow Branch 333205 Inadequate Buffer 1 4 1 471045.60457 216346.01453 Elbow Branch 334201 Pipe Outfall 5 1 2 471339.82309 216994.89158 Elbow Branch 334202 Pipe Outfall 5 1 1 471319.20242 216928.12579 Elbow Branch 337201 Fish Barrier 5 3 5 438558.10668 218216.99862 Little Deer Creek 337202 Inadequate Buffer 3 2 3 438558.65329 218238.7055 Little Deer Creek 337204 Unusual Condition 5 2 2 438680.0005 218136.37574 Little Deer Creek 337205 Erosion 3 4 3 438624.197824 217932.92873 Little Deer Creek 358207 Inadequate Buffer 3 3 438624.98434 217881.61250 Little Deer Creek 358209 Unus	333203	Fish Barrier	5	2	3	470994.97141	216213.08153	Elbow Branch
333205 Inadequate Buffer 1 4 1 471045.60457 216346.01453 Elbow Branch 334201 Pipe Outfall 5 1 2 471339.82309 216994.89158 Elbow Branch 334202 Pipe Outfall 5 1 2 471339.82309 216994.89158 Elbow Branch 334204 Pipe Outfall 5 1 471319.20242 216928.12579 Elbow Branch 337201 Fish Barrier 5 3 5 438556.85329 218328.70988 Little Deer Creek 337202 Inadequate Buffer 3 2 3 438556.19782 218123.7444 Little Deer Creek 337205 Erosion 3 4 3 438651.97824 217932.92873 Little Deer Creek 337205 Trash Dumping 5 2 2 438614.48384 217881.61250 Little Deer Creek 358207 Inadequate Buffer 3 3 438624.76416 218490.75743 Little Deer Creek 358210 Representative Site <td></td> <td>Erosion</td> <td>4</td> <td>3</td> <td>1</td> <td>471121.66544</td> <td>216438.67575</td> <td>Elbow Branch</td>		Erosion	4	3	1	471121.66544	216438.67575	Elbow Branch
334201 Pipe Outfall 5 1 2 471339.82309 216994.89158 Elbow Branch 334202 Pipe Outfall 5 1 2 471339.82309 216994.89158 Elbow Branch 334204 Pipe Outfall 5 1 1 471319.20242 216928.12579 Elbow Branch 337201 Fish Barrier 5 3 5 438555.85229 218238.70986 Little Deer Creek 337202 Inadequate Buffer 3 2 2 438580.60005 218135.37579 Little Deer Creek 337204 Unusual Condition 5 2 2 438589.03843 218122.34434 Little Deer Creek 337205 Erosion 3 4 3 4386521.97824 217932.92873 Little Deer Creek 358206 Erosion 3 3 438558.98724 218400.77269 Little Deer Creek 358208 Erosion 3 3 438624.74616 218490.75743 Little Deer Creek 358201 Representative Site			1	4	1	471045.60457	216346.01453	Elbow Branch
334204 Pipe Outfall 5 1 1 471319.20242 216928.12579 Elbow Branch 337201 Fish Barrier 5 3 5 438558.10668 218216.99862 Little Deer Creek 337202 Inadequate Buffer 3 2 3 438555.85229 218238.70958 Little Deer Creek 337203 Pipe Outfall 5 2 438580.03045 218135.37579 Little Deer Creek 337205 Frosion 3 4 3 438621.97824 217932.92873 Little Deer Creek 337206 Trash Dumping 5 2 2 438614.48384 217881.61250 Little Deer Creek 358206 Erosion 3 3 438528.98724 218400.77269 Little Deer Creek 358209 Unusual Condition 3 4 3 438643.6344 21852.65762 Little Deer Creek 358210 Representative Site 438670.6437 218578.05252 Little Deer Creek 358211 Reprosentative Site 438824.02417 21			5	1	2	471339.82309	216994.89158	Elbow Branch
334204 Pipe Outfall 5 1 1 471319.20242 216928.12579 Elbow Branch 337201 Fish Barrier 5 3 5 438558.10668 218216.99862 Little Deer Creek 337202 Inadequate Buffer 3 2 3 438555.85229 218238.70958 Little Deer Creek 337203 Pipe Outfall 5 2 438580.03045 218135.37579 Little Deer Creek 337205 Frosion 3 4 3 438621.97824 217932.92873 Little Deer Creek 337206 Trash Dumping 5 2 2 438614.48384 217881.61250 Little Deer Creek 358206 Erosion 3 3 438528.98724 218400.77269 Little Deer Creek 358209 Unusual Condition 3 4 3 438643.6344 21852.65762 Little Deer Creek 358210 Representative Site 438670.6437 218578.05252 Little Deer Creek 358211 Reprosentative Site 438824.02417 21	334202	Pipe Outfall	5	1	2	471339.82309	216994.89158	Elbow Branch
337201 Fish Barrier 5 3 5 438558.10668 218216.99862 Little Deer Creek 337202 Inadequate Buffer 3 2 3 438555.85329 218238.70958 Little Deer Creek 337203 Pipe Outfall 5 2 2 438580.60005 218135.37579 Little Deer Creek 337204 Unusual Condition 5 2 2 438589.03843 218122.34434 Little Deer Creek 337205 Erosion 3 4 3 438621.7824 217932.92873 Little Deer Creek 337206 Trash Dumping 5 2 2 438614.48384 217881.61250 Little Deer Creek 358207 Inadequate Buffer 3 3 438558.98724 218400.77269 Little Deer Creek 358208 Erosion 3 4 3 438643.63434 218523.65762 Little Deer Creek 358210 Representative Site 438697.06437 218756.43230 Little Deer Creek 358211 Unusual Condition 4 </td <td>334204</td> <td>Pipe Outfall</td> <td>5</td> <td>1</td> <td>1</td> <td></td> <td>216928.12579</td> <td>Elbow Branch</td>	334204	Pipe Outfall	5	1	1		216928.12579	Elbow Branch
337203 Pipe Outfall 5 2 2 438580.60005 218135.37579 Little Deer Creek 337204 Unusual Condition 5 2 2 438589.03843 218122.34434 Little Deer Creek 337205 Erosion 3 4 3 438621.97824 217932.92873 Little Deer Creek 337206 Trash Dumping 5 2 2 438614.48384 217881.61250 Little Deer Creek 358207 Inadequate Buffer 3 3 438558.98724 218400.77269 Little Deer Creek 358208 Erosion 3 3 438643.63434 218523.65762 Little Deer Creek 358209 Unusual Condition 3 4 3 438643.63434 218523.65762 Little Deer Creek 358210 Representative Site		Fish Barrier				438558.10668	218216.99862	Little Deer Creek
337203 Pipe Outfall 5 2 2 438580.60005 218135.37579 Little Deer Creek 337204 Unusual Condition 5 2 2 438589.03843 218122.34434 Little Deer Creek 337205 Erosion 3 4 3 438621.97824 217932.92873 Little Deer Creek 337206 Trash Dumping 5 2 2 438614.48384 217881.61250 Little Deer Creek 358207 Inadequate Buffer 3 3 438558.98724 218400.77269 Little Deer Creek 358208 Erosion 3 3 438643.63434 218523.65762 Little Deer Creek 358201 Rupresentative Site 438697.06437 218558.05252 Little Deer Creek 358211 Unusual Condition 4 3 2 438770.50790 218645.2569 Little Deer Creek 358213 Fish Barrier 5 1 3 438848.38050 218756.43230 Little Deer Creek 358214 Representative Site 439436.25613	337202	Inadequate Buffer	3	2	3	438555.85329	218238.70958	Little Deer Creek
337204 Unusual Condition 5 2 2 438589.03843 218122.34434 Little Deer Creek 337205 Erosion 3 4 3 438621.97824 217932.92873 Little Deer Creek 337206 Trash Dumping 5 2 2 438614.48384 217881.61250 Little Deer Creek 358207 Inadequate Buffer 3 3 438558.98724 218400.77269 Little Deer Creek 358208 Erosion 3 3 438624.74616 218490.75743 Little Deer Creek 358209 Unusual Condition 3 4 3 438697.06437 218558.05252 Little Deer Creek 358210 Representative Site 438470.50790 218645.25569 Little Deer Creek 358213 Fish Barrier 5 1 3 438848.3050 218756.43230 Little Deer Creek 358214 Representative Site 439436.25613 219013.75871 Little Deer Creek 358215 Erosion 3 3 4 439480.76281		Pipe Outfall	5	2	2	438580.60005	218135.37579	Little Deer Creek
337205 Erosion 3 4 3 438621.97824 217932.92873 Little Deer Creek 337206 Trash Dumping 5 2 2 438614.48384 217881.61250 Little Deer Creek 358207 Inadequate Buffer 3 3 438558.98724 218400.77269 Little Deer Creek 358208 Erosion 3 3 438624.74616 218490.75743 Little Deer Creek 358209 Unusual Condition 3 4 3 438643.63434 218523.65762 Little Deer Creek 358210 Representative Site 438697.06437 218558.05252 Little Deer Creek 358211 Unusual Condition 4 3 2 438770.50790 218645.25669 Little Deer Creek 358212 Erosion 3 4 438824.02417 218727.43451 Little Deer Creek 358213 Fish Barrier 5 1 3 438848.3050 218756.43230 Little Deer Creek 358215 Erosion 3 3 4 <td< td=""><td>337204</td><td>Unusual Condition</td><td>5</td><td>2</td><td>2</td><td>438589.03843</td><td>218122.34434</td><td></td></td<>	337204	Unusual Condition	5	2	2	438589.03843	218122.34434	
358207 Inadequate Buffer 3 3 438558.98724 218400.77269 Little Deer Creek 358208 Erosion 3 3 438624.74616 218490.75743 Little Deer Creek 358209 Unusual Condition 3 4 3 438643.63434 218523.65762 Little Deer Creek 358209 Unusual Condition 4 3 438643.63434 218523.65762 Little Deer Creek 358210 Representative Site 438697.06437 218558.05252 Little Deer Creek 358211 Unusual Condition 4 3 2 438770.50790 218645.25569 Little Deer Creek 358212 Erosion 3 4 4 438824.02417 218727.43451 Little Deer Creek 358213 Fish Barrier 5 1 3 43848.38050 218756.43230 Little Deer Creek 358215 Erosion 3 3 4 439436.25613 219013.75871 Little Deer Creek 359101 Inadequate Buffer 1 3 3 440955.42717 219055.33138 Little Deer Creek 359102		Erosion	3	4	3	438621.97824	217932.92873	Little Deer Creek
358207 Inadequate Buffer 3 3 438558.98724 218400.77269 Little Deer Creek 358208 Erosion 3 3 438624.74616 218490.75743 Little Deer Creek 358209 Unusual Condition 3 4 3 438643.63434 218523.65762 Little Deer Creek 358209 Unusual Condition 4 3 438643.63434 218523.65762 Little Deer Creek 358210 Representative Site 438697.06437 218558.05252 Little Deer Creek 358211 Unusual Condition 4 3 2 438770.50790 218645.25569 Little Deer Creek 358212 Erosion 3 4 4 438824.02417 218727.43451 Little Deer Creek 358213 Fish Barrier 5 1 3 43848.38050 218756.43230 Little Deer Creek 358215 Erosion 3 3 4 439436.25613 219013.75871 Little Deer Creek 359101 Inadequate Buffer 1 3 3 440955.42717 219055.33138 Little Deer Creek 359102		Trash Dumping	5	2	2	438614.48384	217881.61250	Little Deer Creek
358209 Unusual Condition 3 4 3 438643.63434 218523.65762 Little Deer Creek 358210 Representative Site 438697.06437 218558.05252 Little Deer Creek 358211 Unusual Condition 4 3 2 438770.50790 218645.25569 Little Deer Creek 358212 Erosion 3 4 4 438824.02417 218727.43451 Little Deer Creek 358213 Fish Barrier 5 1 3 438848.38050 218756.43230 Little Deer Creek 358214 Representative Site 439436.25613 219013.75871 Little Deer Creek 358215 Erosion 3 3 4 439480.76281 219053.73178 Little Deer Creek 359101 Inadequate Buffer 1 3 3 440955.42717 219055.3138 Little Deer Creek 359102 Fish Barrier 5 2 3 440955.221128 219071.47910 Little Deer Creek 359103 Erosion 3 3 5		Inadequate Buffer	3	3	3	438558.98724	218400.77269	Little Deer Creek
358210 Representative Site 438697.06437 218558.05252 Little Deer Creek 358211 Unusual Condition 4 3 2 438770.50790 218645.25569 Little Deer Creek 358212 Erosion 3 4 4 438824.02417 218727.43451 Little Deer Creek 358213 Fish Barrier 5 1 3 438848.38050 218756.43230 Little Deer Creek 358214 Representative Site 439436.25613 219013.75871 Little Deer Creek 358215 Erosion 3 3 4 439480.76281 219053.3138 Little Deer Creek 359101 Inadequate Buffer 1 3 3 440955.42717 219055.33138 Little Deer Creek 359102 Fish Barrier 5 2 3 440985.22691 219071.47910 Little Deer Creek 359103 Erosion 3 3 3 4411325.21128 219451.98151 Little Deer Creek 359104 Representative Site 441325.21128 219451.98151	358208	•	3	3	3	438624.74616	218490.75743	Little Deer Creek
358211 Unusual Condition 4 3 2 438770.50790 218645.25569 Little Deer Creek 358212 Erosion 3 4 4 438824.02417 218727.43451 Little Deer Creek 358213 Fish Barrier 5 1 3 438848.38050 218756.43230 Little Deer Creek 358214 Representative Site 439436.25613 219013.75871 Little Deer Creek 358215 Erosion 3 3 4 439480.76281 219053.73178 Little Deer Creek 359101 Inadequate Buffer 1 3 3 440955.42717 219055.33138 Little Deer Creek 359102 Fish Barrier 5 2 3 440955.42691 219071.47910 Little Deer Creek 359103 Erosion 3 3 3 441139.05766 219173.04172 Little Deer Creek 359104 Representative Site 441325.21128 219451.98151 Little Deer Creek 359216 Fish Barrier 3 5 440597.7793	358209	Unusual Condition	3	4	3	438643.63434	218523.65762	Little Deer Creek
358212 Erosion 3 4 4 438824.02417 218727.43451 Little Deer Creek 358213 Fish Barrier 5 1 3 438848.38050 218756.43230 Little Deer Creek 358214 Representative Site 439436.25613 219013.75871 Little Deer Creek 358215 Erosion 3 3 4 439480.76281 219053.73178 Little Deer Creek 359101 Inadequate Buffer 1 3 3 440955.42717 219055.33138 Little Deer Creek 359102 Fish Barrier 5 2 3 440985.22691 219071.47910 Little Deer Creek 359103 Erosion 3 3 3 441139.05766 219173.04172 Little Deer Creek 359104 Representative Site 441325.21128 219451.98151 Little Deer Creek 359216 Fish Barrier 3 5 440597.77993 219194.44664 Little Deer Creek 359216 Inadequate Buffer 1 3 3 440595.2418	358210	Representative Site				438697.06437	218558.05252	Little Deer Creek
358212 Erosion 3 4 4 438824.02417 218727.43451 Little Deer Creek 358213 Fish Barrier 5 1 3 438848.38050 218756.43230 Little Deer Creek 358214 Representative Site 439436.25613 219013.75871 Little Deer Creek 358215 Erosion 3 3 4 439480.76281 219053.73178 Little Deer Creek 359101 Inadequate Buffer 1 3 3 440955.42717 219055.33138 Little Deer Creek 359102 Fish Barrier 5 2 3 440985.22691 219071.47910 Little Deer Creek 359103 Erosion 3 3 3 441139.05766 219173.04172 Little Deer Creek 359104 Representative Site 441325.21128 219451.98151 Little Deer Creek 359216 Fish Barrier 3 5 440597.77993 219194.44664 Little Deer Creek 359216 Inadequate Buffer 1 3 3 440595.2418	358211	Unusual Condition	4	3	2	438770.50790	218645.25569	Little Deer Creek
358214 Representative Site 439436.25613 219013.75871 Little Deer Creek 358215 Erosion 3 3 4 439480.76281 219053.73178 Little Deer Creek 359101 Inadequate Buffer 1 3 3 440955.42717 219055.33138 Little Deer Creek 359102 Fish Barrier 5 2 3 440985.22691 219071.47910 Little Deer Creek 359103 Erosion 3 3 3 441139.05766 219173.04172 Little Deer Creek 359104 Representative Site 441325.21128 219451.98151 Little Deer Creek 359216 Fish Barrier 3 5 4 440597.77993 219194.44664 Little Deer Creek 359216 Inadequate Buffer 1 3 3 440597.77993 219194.44664 Little Deer Creek 359217 Erosion 4 3 5 440934.88099 218940.63887 Little Deer Creek 359218 Inadequate Buffer 5 3 3	358212	Erosion	3	4	4			
358215 Erosion 3 3 4 439480.76281 219053.73178 Little Deer Creek 359101 Inadequate Buffer 1 3 3 440955.42717 219055.33138 Little Deer Creek 359102 Fish Barrier 5 2 3 440985.22691 219071.47910 Little Deer Creek 359103 Erosion 3 3 3 441139.05766 219173.04172 Little Deer Creek 359104 Representative Site 441325.21128 219451.98151 Little Deer Creek 359216 Fish Barrier 3 5 4 440597.77993 219194.44664 Little Deer Creek 359216 Inadequate Buffer 1 3 3 440597.77993 219194.44664 Little Deer Creek 359217 Erosion 4 3 5 440934.88909 218940.63887 Little Deer Creek 359218 Inadequate Buffer 5 3 3 440595.24186 218700.95556 Little Deer Creek 362301 Erosion <td< td=""><td>358213</td><td>Fish Barrier</td><td>5</td><td>1</td><td>3</td><td>438848.38050</td><td>218756.43230</td><td>Little Deer Creek</td></td<>	358213	Fish Barrier	5	1	3	438848.38050	218756.43230	Little Deer Creek
358215 Erosion 3 3 4 439480.76281 219053.73178 Little Deer Creek 359101 Inadequate Buffer 1 3 3 440955.42717 219055.33138 Little Deer Creek 359102 Fish Barrier 5 2 3 440985.22691 219071.47910 Little Deer Creek 359103 Erosion 3 3 3 441139.05766 219173.04172 Little Deer Creek 359104 Representative Site 441325.21128 219451.98151 Little Deer Creek 359216 Fish Barrier 3 5 4 440597.77993 219194.44664 Little Deer Creek 359216 Inadequate Buffer 1 3 3 440597.77993 219194.44664 Little Deer Creek 359217 Erosion 4 3 5 440934.88909 218940.63887 Little Deer Creek 359218 Inadequate Buffer 5 3 3 440595.24186 218700.95556 Little Deer Creek 362301 Erosion <td< td=""><td></td><td>Representative Site</td><td></td><td></td><td></td><td>439436.25613</td><td></td><td></td></td<>		Representative Site				439436.25613		
359102 Fish Barrier 5 2 3 440985.22691 219071.47910 Little Deer Creek 359103 Erosion 3 3 3 441139.05766 219173.04172 Little Deer Creek 359104 Representative Site 441325.21128 219451.98151 Little Deer Creek 359216 Fish Barrier 3 5 4 440597.77993 219194.44664 Little Deer Creek 359216 Inadequate Buffer 1 3 3 440597.77993 219194.44664 Little Deer Creek 359217 Erosion 4 3 5 440934.88909 218940.63887 Little Deer Creek 359218 Inadequate Buffer 5 3 3 440595.24186 218700.95556 Little Deer Creek 359218 Inadequate Buffer 5 3 3 440595.24186 218700.95556 Little Deer Creek 362301 Erosion 3 3 3 446192.28812 219291.69053 Rock Hollow 362302 Fish Barrier		Erosion	3	3	4			Little Deer Creek
359103 Erosion 3 3 3 441139.05766 219173.04172 Little Deer Creek 359104 Representative Site 441325.21128 219451.98151 Little Deer Creek 359216 Fish Barrier 3 5 4 440597.77993 219194.44664 Little Deer Creek 359216 Inadequate Buffer 1 3 3 440597.77993 219194.44664 Little Deer Creek 359217 Erosion 4 3 5 440934.88909 218940.63887 Little Deer Creek 359218 Inadequate Buffer 5 3 3 440595.24186 218700.95556 Little Deer Creek 362301 Erosion 3 3 3 446192.28812 219291.69053 Rock Hollow 362302 Fish Barrier 5 1 3 446346.05821 219441.05289 Rock Hollow	359101	Inadequate Buffer	1	3	3	440955.42717	219055.33138	Little Deer Creek
359104 Representative Site 441325.21128 219451.98151 Little Deer Creek 359216 Fish Barrier 3 5 4 440597.77993 219194.44664 Little Deer Creek 359216 Inadequate Buffer 1 3 3 440597.77993 219194.44664 Little Deer Creek 359217 Erosion 4 3 5 440934.88909 218940.63887 Little Deer Creek 359218 Inadequate Buffer 5 3 3 440595.24186 218700.95556 Little Deer Creek 362301 Erosion 3 3 3 446192.28812 219291.69053 Rock Hollow 362302 Fish Barrier 5 1 3 446346.05821 219441.05289 Rock Hollow	359102	Fish Barrier	5	2	3	440985.22691	219071.47910	Little Deer Creek
359216 Fish Barrier 3 5 4 440597.77993 219194.44664 Little Deer Creek 359216 Inadequate Buffer 1 3 3 440597.77993 219194.44664 Little Deer Creek 359217 Erosion 4 3 5 440934.88909 218940.63887 Little Deer Creek 359218 Inadequate Buffer 5 3 3 440595.24186 218700.95556 Little Deer Creek 362301 Erosion 3 3 3 446192.28812 219291.69053 Rock Hollow 362302 Fish Barrier 5 1 3 446346.05821 219441.05289 Rock Hollow	359103	Erosion	3	3	3	441139.05766	219173.04172	Little Deer Creek
359216 Fish Barrier 3 5 4 440597.77993 219194.44664 Little Deer Creek 359216 Inadequate Buffer 1 3 3 440597.77993 219194.44664 Little Deer Creek 359217 Erosion 4 3 5 440934.88909 218940.63887 Little Deer Creek 359218 Inadequate Buffer 5 3 3 440595.24186 218700.95556 Little Deer Creek 362301 Erosion 3 3 3 446192.28812 219291.69053 Rock Hollow 362302 Fish Barrier 5 1 3 446346.05821 219441.05289 Rock Hollow	359104	Representative Site				441325.21128	219451.98151	Little Deer Creek
359217 Erosion 4 3 5 440934.88909 218940.63887 Little Deer Creek 359218 Inadequate Buffer 5 3 3 440595.24186 218700.95556 Little Deer Creek 362301 Erosion 3 3 3 446192.28812 219291.69053 Rock Hollow 362302 Fish Barrier 5 1 3 446346.05821 219441.05289 Rock Hollow	359216		3	5	4	440597.77993	219194.44664	Little Deer Creek
359217 Erosion 4 3 5 440934.88909 218940.63887 Little Deer Creek 359218 Inadequate Buffer 5 3 3 440595.24186 218700.95556 Little Deer Creek 362301 Erosion 3 3 3 446192.28812 219291.69053 Rock Hollow 362302 Fish Barrier 5 1 3 446346.05821 219441.05289 Rock Hollow	359216	Inadequate Buffer	1	3	3	440597.77993	219194.44664	Little Deer Creek
359218 Inadequate Buffer 5 3 3 440595.24186 218700.95556 Little Deer Creek 362301 Erosion 3 3 3 446192.28812 219291.69053 Rock Hollow 362302 Fish Barrier 5 1 3 446346.05821 219441.05289 Rock Hollow	359217		4	3	5	440934.88909	218940.63887	Little Deer Creek
362301 Erosion 3 3 3 446192.28812 219291.69053 Rock Hollow 362302 Fish Barrier 5 1 3 446346.05821 219441.05289 Rock Hollow	359218		5	3	3	440595.24186	218700.95556	Little Deer Creek
362302 Fish Barrier 5 1 3 446346.05821 219441.05289 Rock Hollow			3	3	3		219291.69053	
								Rock Hollow
367101 Inadequate Buffer 5 1 1 455748.27857 219328.16023 Cherry Hill			5	1	1			

Listing of Sites By Site Number

387103 Fish Barrier 3 4 1 455774.13728 21219.92065 Cherry Hill 387104 Inadequate Buffer 5 2 2 45573.20252 219221.92643 Cherry Hill 387105 Erosion 4 2 1 45573.9273 219255.94445 Cherry Hill 387107 Inadequate Buffer 3 2 3 455284.32023 219841.531535 Cherry Hill 379101 Erosion 3 3 441491.07219 219811.70740 Little Deer Creek 380101 Erosion 3 3 4413910.3717 22055.40964 Root.Hollow 382301 Representative Site 440793.3001 21926.269644 Root.Hollow 383301 Representative Site 447794.35001 22084.93170 Cherry Hill 38101 Inadequate Buffer 5 2 2 454691.3008 22049.93170 Cherry Hill 38101 Inadequate Buffer 2 2 454784.1008 22095.2738 Cherry Hill	Site	Problem	Severity	Correctability	Access	X_COORD	Y_COORD	STREAM
367105 Erosion 4 2 1 465737.93273 219259.98485 Cherry Hill 367106 Erosion 4 2 45559.81295 21962.85184 Cherry Hill 379101 Erosion 3 3 44491.07219 21961.3536 Cherry Hill 379101 Erosion 3 3 44491.07219 21971.804715 Little Deer Creek 380101 Erosion 3 3 443190.13717 22054.80345 Little Deer Creek 382301 Representative Site 440653.70364 219825.68044 Rock Hollow 383012 Representative Site 447780.30068 22084.93170 Cherry Hill 386101 Inadequate Buffer 5 2 2 454691.3008 22064.93170 Cherry Hill 386102 Erosion 4 2 1 454691.3008 22064.93170 Cherry Hill 386102 Erosion 4 2 45478.17.687 219990.57638 Cherry Hill 386104 Inadequate Buffer <td< td=""><td>367103</td><td>Fish Barrier</td><td></td><td></td><td>1</td><td></td><td></td><td>Cherry Hill</td></td<>	367103	Fish Barrier			1			Cherry Hill
387106 Erosion 4 2 1 455737.93273 219259.93445 Cherry Hill 387106 Erosion 4 2 2 455599.81295 21926.85164 Cherry Hill 379101 Inadequate Buffer 1 3 3 44191.07219 21911.70740 Little Deer Creek 380101 Erosion 3 3 3 44130.036968 21936.80740 Little Deer Creek 380101 Erosion 3 3 44130.036968 21936.80760 Little Deer Creek 380101 Representative Site - 44365.37308 21952.65604 Rock Hollow 383301 Representative Site - 44794.3001 22064.35170 Cherry Hill 386101 Inadequate Buffer 5 2 2 454763.4069 22043.4900 Cherry Hill 386101 Inadequate Buffer 1 2 454763.4069 22043.4900 Cherry Hill 386101 Inadequate Buffer 1 2 454764.4069 21995.6763 C	367104	Inadequate Buffer	5	2	2	455752.20625	219271.26643	Cherry Hill
387107 Inadequate Buffer 3 2 3 458292.43283 219461.51386 Cherry Hill 379107 Inadequate Buffer 1 3 3 441490.107219 219611.70740 Little Deer Creek 380101 Erosion 3 3 3 44150.506992 117714.4715 Little Deer Creek 380101 Erosion 3 3 3 443105.30685 Little Deer Creek 38201 Representative Site 443105.30685 219851.32213 Rock Hollow 383301 Representative Site 447180.08658 219851.32213 Rock Hollow 386101 Inadequate Buffer 5 2 2 454681.30008 220643.35170 Cherry Hill 386104 Inadequate Buffer 2 2 45471.77687 219990.57638 Cherry Hill 387101 Erosion 4 3 1 455927.08346 21985.525669 Cherry Hill 387102 Erosion 3 1 455927.08346 21995.57338 Cherry Hill <tr< td=""><td>367105</td><td>Erosion</td><td>4</td><td>2</td><td>1</td><td>455737.93273</td><td>219259.98485</td><td>-</td></tr<>	367105	Erosion	4	2	1	455737.93273	219259.98485	-
379101 Erosion 3 3 41491.07219 219611.70740 Little Deer Creek 379102 Inadequate Buffer 1 3 3 441950.09927 219718.04715 Little Deer Creek 380101 Erosion 3 3 3 443196.39988 220385.09708 Little Deer Creek 380102 Representative Site 443105.39988 220385.09708 Little Deer Creek 382020 Erosion 3 3 4 447186.0868 219851.3213 Rock Hollow 38301 Representative Site 447794.35001 220523.71744 Rock Hollow 386102 Irosion 4 2 1 454691.30008 220483.35170 Cherry Hill 386102 Irosion 4 2 2 454871.77687 219990.57638 Cherry Hill 387101 Inadequate Buffer 1 2 3 455927.0846 21925.25689 Cherry Hill 387102 Erosion 5 3 2 45599.75194 21975.95537 Cher	367106	Erosion	4	2	2	455599.81295	219262.85184	, , , , , , , , , , , , , , , , , , ,
379101 Erosion 3 3 441491.07219 219611.70740 Little Deer Creek 379102 Inadequate Buffer 1 3 3 44150.09927 219718.04715 Little Deer Creek 380101 Erosion 3 3 3 443105.39686 220395.09708 Little Deer Creek 382302 Erosion 3 3 4 447186.08686 219826.35044 Rock Hollow 383011 Representative Site 447784.35001 22053.37174 Rock Hollow 383011 Inadequate Buffer 5 2 2 454691.39008 220649.35170 Cherry Hill 386102 Erosion 4 2 1 454691.39008 220649.35170 Cherry Hill 386104 Inadequate Buffer 2 2 45471.77687 219990.57638 Cherry Hill 387102 Inadequate Buffer 1 2 3 45597.087319 Cherry Hill 387102 Inadequate Buffer 1 3 3 455987.08312 219925.56	367107	Inadequate Buffer	3	2	3	455292.43283	219461.51385	Cherry Hill
379102 Inadequate Buffer 1 3 3 441660.09277 219718.04715 Little Deer Creek 3801012 Representative Site 443105.03608 220359.09708 Little Deer Creek 382201 Representative Site 446653.70344 219526.85044 Rock Hollow 382301 Representative Site 447784.35001 220523.71744 Rock Hollow 383010 Inadequate Buffer 5 2 2 454691.39008 220649.35170 Cherry Hill 386102 Erosion 4 2 1 454691.39008 220463.49069 Cherry Hill 386104 Inadequate Buffer 2 2 45471.77687 21990.57638 Cherry Hill 386105 Erosion 4 3 1 455927.08713 Cherry Hill 387102 Erosion 3 3 455942.44481 219780.59527 Cherry Hill 387104 Erosion 3 3 455942.4481 219780.5857 Cherry Hill 387104 Erosion 3 3 1 455942.4481 219780.5857 Cherry Hill	379101	Erosion	3	3	3	441491.07219	219611.70740	-
380102 Representative Site 443105 36968 220395.09708 Little Deer Creek 382302 Erosion 3 3 4447186.08658 219826.65004 Rock Hollow 382302 Erosion 3 3 4447186.08658 219851.32213 Rock Hollow 38301 Representative Site 447794.35001 220643.31707 Cherry Hill 386102 Erosion 4 2 1 454691.39008 22049.35170 Cherry Hill 386104 Inadequate Duffer 2 2 454751.77687 219990.57638 Cherry Hill 386105 Erosion 4 3 1 455927.08348 219825.25690 Cherry Hill 387103 Erosion 5 3 2 45577.7819 219425.25690 Cherry Hill 387105 Inadequate Buffer 1 3 3 455997.51814 219425.25690 Cherry Hill 387106 Inadequate Buffer 1 3 455997.51812 219425.25690 Cherry Hill 387101	379102	Inadequate Buffer	1	3	3	441550.09927	219718.04715	Little Deer Creek
Basson Representative Site 446653.70354 219526.65064 Rock Hollow 382300 Representative Site 447786.06668 219651.32213 Rock Hollow 38301 Representative Site 447794.05001 220649.35170 Cherry Hill 386101 Inadequate Buffer 5 2 2 454691.39008 220649.35170 Cherry Hill 386103 Unsual Condition 4 2 4547874.80459 220649.35170 Cherry Hill 386104 Inadequate Buffer 2 2 454871.77687 21990.57638 Cherry Hill 386105 Erosion 4 2 2 454871.77687 21990.57638 Cherry Hill 387102 Erosion 4 3 1 455927.08346 219625.25669 Cherry Hill 387105 Inadequate Buffer 1 3 3 455997.51984 21975.98537 Cherry Hill 387105 Inadequate Buffer 1 3 2 455849.93934 20062.89507.3086 Cherry Hill 387105	380101	Erosion	3	3	3	443196.13717	220554.80345	Little Deer Creek
382302 Erosion 3 3 4 447186.08658 219851.32213 Rock Hollow 383301 Representative Site 447794.35001 220523.7174 Rock Hollow 386101 Inadequate Buffer 5 2 454691.39008 220649.35170 Cherry Hill 386102 Erosion 4 2 454758.40569 220483.35170 Cherry Hill 386104 Inadequate Buffer 2 2 454871.77687 219990.57638 Cherry Hill 386105 Erosion 4 2 454871.77687 219990.57638 Cherry Hill 387102 Erosion 4 3 1 455902.0846 219657.08713 Cherry Hill 387105 Inadequate Buffer 1 3 3 455849.39241 21975.98513 Cherry Hill 387106 Inadequate Buffer 1 3 2 455849.49281 22042.85917 Cherry Hill 387107 Inadequate Buffer 1 3 2 21955.58771 Cherry Hill	380102	Representative Site				443105.36968	220395.09708	Little Deer Creek
383301 Representative Site 447794.35001 220523.71744 Rock Hollow 386101 Inadequate Buffer 5 2 2 454691.39008 220643.95170 Cherry Hill 386102 Erosion 4 2 1 454758.40569 220643.9060 Cherry Hill 386103 Unusual Condition 4 2 454758.40569 220643.9060 Cherry Hill 386104 Inadequate Buffer 2 2 454871.77687 21999.57638 Cherry Hill 387101 Inadequate Buffer 1 2 3 455907.52681 21978.05923 Cherry Hill 387104 Erosion 3 3 1 455907.52681 219428.99344 Cherry Hill 387105 Inadequate Buffer 1 3 2 455894.928354 Cherry Hill 387106 Inadequate Buffer 1 3 2 455894.928354 Cherry Hill 387105 Inadequate Buffer 1 3 2 455894.928354 Cherry Hill	382301	Representative Site				446653.70354	219526.65064	Rock Hollow
386101 Inadequate Buffer 5 2 2 454691.39008 220649.35170 Cherry Hill 386102 Erosion 4 2 1 456691.39008 220643.35170 Cherry Hill 386104 Inadequate Buffer 2 2 454871.77687 219990.57638 Cherry Hill 386105 Erosion 4 2 2 454871.77687 219990.57638 Cherry Hill 387102 Erosion 4 2 455927.0834 21955.75832 Cherry Hill 387102 Erosion 3 3 1 455927.08345 21955.75837 Cherry Hill 387106 Inadequate Buffer 1 3 2 455897.51984 219755.58537 Cherry Hill 387106 Inadequate Buffer 1 3 2 455849.93241 22042.85913 Cherry Hill 387107 Inadequate Buffer 1 3 2 441095.55074 221658.76632 Near Jackson Branch 399101 Erosion 3 3	382302	Erosion	3	3	4	447186.08658	219851.32213	Rock Hollow
386101 Inadequate Buffer 5 2 2 454691.39008 220649.35170 Cherry Hill 386102 Erosion 4 2 1 456691.39008 220643.35170 Cherry Hill 386104 Inadequate Buffer 2 2 454871.77687 219990.57638 Cherry Hill 386105 Erosion 4 2 2 454871.77687 219990.57638 Cherry Hill 387102 Erosion 4 2 455927.0834 21955.75832 Cherry Hill 387102 Erosion 3 3 1 455927.08345 21955.75837 Cherry Hill 387106 Inadequate Buffer 1 3 2 455897.51984 219755.58537 Cherry Hill 387106 Inadequate Buffer 1 3 2 455849.93241 22042.85913 Cherry Hill 387107 Inadequate Buffer 1 3 2 441095.55074 221658.76632 Near Jackson Branch 399101 Erosion 3 3	383301	Representative Site				447794.35001	220523.71744	Rock Hollow
386102 Erosion 4 2 1 454691.39008 220649.35170 Cherry Hill 386104 Inadequate Buffer 2 2 454758.40569 220643.9069 Cherry Hill 386105 Erosion 4 2 2 454871.77687 219990.57638 Cherry Hill 387101 Inadequate Buffer 1 2 3 455942.44481 219786.05923 Cherry Hill 387103 Erosion 4 3 1 455907.08713 Cherry Hill 387104 Erosion 5 3 2 455787.78319 219428.59354 Cherry Hill 387105 Inadequate Buffer 1 3 3 455897.51984 219759.58537 Cherry Hill 387106 Inadequate Buffer 1 3 2 455849.9334 20859.2306 Cherry Hill 399101 Erosion 4 3 3 441092.55074 221658.8577 Near Jackson Branch 399102 Fiosion 3 3 3 <	386101	· ·	5	2	2	454691.39008	220649.35170	Cherry Hill
386103 Unusual Condition 4 2 2 454758.40569 220463.49069 Cherry Hill 386104 Inadequate Buffer 2 2 454871.77687 219990.57638 Cherry Hill 386105 Erosion 4 2 2 454871.77687 219990.57638 Cherry Hill 387101 Inadequate Buffer 1 2 3 455927.08346 219625.25669 Cherry Hill 387102 Erosion 3 3 1 455927.08346 219625.25669 Cherry Hill 387105 Inadequate Buffer 1 3 455997.51984 219759.58537 Cherry Hill 387106 Inadequate Buffer 1 3 2 455849.98354 220852.2306 Cherry Hill 387101 Inadequate Buffer 1 3 2 441093.0467 221658.8577 Near Jackson Branch 399101 Frosion 4 3 441093.0467.221658.8577 Near Jackson Branch 399102 Fish Barrier 5 3 2	386102	,	4	2	1	454691.39008	220649.35170	· · · ·
386104 Inadequate Buffer 2 2 4 64871.77687 219990.57638 Cherry Hill 386105 Erosion 4 2 2 454871.77687 219990.57638 Cherry Hill 387102 Erosion 4 3 1 45592.06346 219625.25669 Cherry Hill 387102 Erosion 5 3 2 455787.78319 219425.25669 Cherry Hill 387104 Erosion 5 3 2 45597.708419 219425.5356 Cherry Hill 387105 Inadequate Buffer 1 3 3 455997.51084 219759.56537 Cherry Hill 387106 Inadequate Buffer 1 3 2 455849.98354 220659.22306 Cherry Hill 399107 Fish Barrier 5 3 2 441095.05632 Near Jackson Branch 399103 Erosion 3 4 3 441076.89611 221659.7030 Near Jackson Branch 399104 Inadequate Buffer 1 3	386103	Unusual Condition	4	2	2	454758.40569	220463.49069	
386105 Erosion 4 2 2 454871.77687 219990.57638 Cherry Hill 387101 Inadequate Buffer 1 2 3 455927.08346 219625.25669 Cherry Hill 387102 Erosion 3 3 1 455907.08346 219625.25669 Cherry Hill 387103 Erosion 5 3 2 455787.78319 219428.59354 Cherry Hill 387104 Erosion 5 3 2 45589.9354 220828.25035 Cherry Hill 387105 Inadequate Buffer 1 3 2 45584.93254 220859.2306 Cherry Hill 387107 Inadequate Buffer 1 3 2 441095.5074 221658.08773 Near Jackson Branch 399101 Erosion 3 3 441076.80811 221169.29490 Near Jackson Branch 399105 Unusual Condition 3 4 3 441076.80812 221687.04531 Near Jackson Branch 399104 Inadequate Buffer <t< td=""><td>386104</td><td>Inadequate Buffer</td><td>2</td><td>2</td><td>2</td><td>454871.77687</td><td>219990.57638</td><td></td></t<>	386104	Inadequate Buffer	2	2	2	454871.77687	219990.57638	
387101 inadequate Buffer 1 2 3 455942.44481 219788.05923 Cherry Hill 387102 Erosion 4 3 1 455907.0546 219557.08713 Cherry Hill 387104 Erosion 5 3 2 455787.78319 219428.59354 Cherry Hill 387105 Inadequate Buffer 1 3 3 455997.51984 219759.58537 Cherry Hill 387106 Inadequate Buffer 1 3 2 455849.93291 2Code2.85913 Cherry Hill 387107 Inadequate Buffer 1 3 2 455849.93291 2Code3.5773 Near Jackson Branch 399101 Erosion 4 3 3 441093.04467 221659.0415 Near Jackson Branch 399102 Fish Barrier 5 3 2 440766.89611 22169.29400 Near Jackson Branch 399103 Unusual Condition 3 4 3 441050.52742 221515.83703 Near Jackson Branch 403010	386105	Erosion	4	2	2	454871.77687	219990.57638	
387103 Erosion 3 3 1 455900.52681 219567.08713 Cherry Hill 387104 Erosion 5 3 2 455787.78319 219428.59354 Cherry Hill 387105 Inadequate Buffer 1 3 3 45584.93291 220042.85913 Cherry Hill 387107 Inadequate Buffer 2 2 1 45584.93291 220042.85913 Cherry Hill 387107 Inadequate Buffer 1 3 2 45584.93291 22062.85073 Near Jackson Branch 399101 Erosion 4 3 3 441095.55074 221658.09415 Near Jackson Branch 399102 Junsual Condition 3 4 3 441076.52742 221515.0370 Near Jackson Branch 400101 Inadequate Buffer 1 3 2 443710.15321 220787.01306 Little Deer Creek 400302 Erosion 3 3 443708.21345 220692.2864 Rock Hollow 403303 Inadequate Buffer<	387101	Inadequate Buffer	1	2	3	455942.44481	219788.05923	
387103 Erosion 3 3 1 455900.52681 219567.08713 Cherry Hill 387104 Erosion 5 3 2 455787.78319 219428.59354 Cherry Hill 387105 Inadequate Buffer 1 3 3 45584.93291 220042.85913 Cherry Hill 387107 Inadequate Buffer 2 2 1 45584.93291 220042.85913 Cherry Hill 387107 Inadequate Buffer 1 3 2 45584.93291 22062.85073 Near Jackson Branch 399101 Erosion 4 3 3 441095.55074 221658.09415 Near Jackson Branch 399102 Junsual Condition 3 4 3 441076.52742 221515.0370 Near Jackson Branch 400101 Inadequate Buffer 1 3 2 443710.15321 220787.01306 Little Deer Creek 400302 Erosion 3 3 443708.21345 220692.2864 Rock Hollow 403303 Inadequate Buffer<	387102	Erosion	4	3	1	455927.08346	219625.25669	Cherry Hill
337105 Inadequate Buffer 1 3 3 455997.51984 219759.58537 Cherry Hill 387105 Inadequate Buffer 2 2 1 455884.93291 220042.85913 Cherry Hill 387107 Inadequate Buffer 1 3 2 455849.98354 220859.22306 Cherry Hill 399101 Erosion 4 3 3 441093.04467 221658.773 Near Jackson Branch 399102 Fish Barrier 5 3 2 441095.55074 221659.09415 Near Jackson Branch 399103 Erosion 3 3 441074.27167 221585.09415 Near Jackson Branch 399104 Inadequate Buffer 1 3 2 440766.89611 22169.05314 Little Deer Creek 400102 Erosion 3 3 3 443708.21345 22078.05314 Little Deer Creek 403301 Inadequate Buffer 1 3 1 443124.93189 220692.28864 Rock Hollow 403302 Erosi	387103		3	3	1	455900.52681	219557.08713	
387105 Inadequate Buffer 1 3 3 455997.51984 219759.58537 Cherry Hill 387106 Inadequate Buffer 2 2 1 455884.93291 220042.85913 Cherry Hill 397107 Inadequate Buffer 1 3 2 455849.93354 220659.22306 Cherry Hill 399101 Erosion 4 3 3 441093.04467 221659.76632 Near Jackson Branch 399102 Fish Barrier 5 3 2 440766.89611 221159.29490 Near Jackson Branch 399103 Erosion 3 4 3 441050.52742 221515.83703 Near Jackson Branch 399104 Inadequate Buffer 1 3 2 443708.12345 22079.05314 Little Deer Creek 400101 Inadequate Buffer 1 3 1 448124.93189 220692.2864 Rock Hollow 403301 Inadequate Buffer 1 3 1 454667.87566 220692.30328 Cherry Hill 4033	387104	Erosion	5	3	2	455787.78319	219428.59354	Cherry Hill
387106 Inadequate Buffer 2 2 1 455884.93291 220042.85913 Cherry Hill 387107 Inadequate Buffer 1 3 2 455849.98354 220859.22306 Cherry Hill 399101 Erosion 4 3 3 441093.55074 221658.85773 Near Jackson Branch 399102 Fish Barrier 5 3 2 441095.55074 221659.76632 Near Jackson Branch 399103 Inadequate Buffer 1 3 2 440766.89611 221169.29490 Near Jackson Branch 399104 Inadequate Buffer 2 3 2 443710.15321 220787.01306 Little Deer Creek 400101 Inadequate Buffer 1 3 1 448124.93189 220692.28864 Rock Hollow 403302 Erosion 5 3 2 447948.12222 220693.66879 Rock Hollow 403303 Pipe Outfail 5 1 2 448093.90287 220677.71586 Rock Hollow 4030304		Inadequate Buffer	1	3	3	455997.51984	219759.58537	Cherry Hill
387107 Inadequate Buffer 1 3 2 455849.98354 220859.22306 Cherry Hill 399101 Erosion 4 3 3 441093.04467 221658.85773 Near Jackson Branch 399102 Fish Barrier 5 3 2 441095.55074 221659.76632 Near Jackson Branch 399103 Erosion 3 3 441074.27167 221585.09415 Near Jackson Branch 399105 Unusual Condition 3 4 3441050.52742 221515.83703 Near Jackson Branch 400101 Inadequate Buffer 2 3 2 443710.15321 220787.01306 Little Deer Creek 40301 Inadequate Buffer 1 3 1 448124.93189 220692.28864 Rock Hollow 403301 Inadequate Buffer 1 3 1 448124.93189 220697.71585 Rock Hollow 403302 Erosion 5 1 2 448193.80493 220677.71585 Rock Hollow 4030304 Representative Si		•	2	2	1	455884.93291	220042.85913	Cherry Hill
399101 Erosion 4 3 3 441093.04467 221658.85773 Near Jackson Branch 399102 Fish Barrier 5 3 2 441095.55074 221659.76632 Near Jackson Branch 399103 Erosion 3 3 3 441074.27167 221585.09415 Near Jackson Branch 399104 Inadequate Buffer 1 3 2 440766.89611 221169.29490 Near Jackson Branch 399105 Unusual Condition 3 4 3 441050.52742 221515.83703 Near Jackson Branch 400101 Inadequate Buffer 2 3 2 443710.15321 220787.01306 Little Deer Creek 403301 Inadequate Buffer 1 3 1 448124.93189 220692.28664 Rock Hollow 403302 Erosion 5 3 2 447948.12222 220693.06879 Rock Hollow 403303 Pipe Outfall 5 1 2 448093.90287 220677.71585 Rock Hollow 4	387107	,	1	3	2	455849.98354	220859.22306	, , , , , , , , , , , , , , , , , , ,
399102 Fish Barrier 5 3 2 441095.55074 221659.76632 Near Jackson Branch 399103 Erosion 3 3 3 441074.27167 221585.09415 Near Jackson Branch 399104 Inadequate Buffer 1 3 2 440766.89611 221169.29490 Near Jackson Branch 399105 Unusual Condition 3 4 3 4410750.52742 221515.83703 Near Jackson Branch 400101 Inadequate Buffer 2 3 2 443710.15321 220787.01306 Little Deer Creek 40301 Inadequate Buffer 1 3 1 448124.93199 220692.28664 Rock Hollow 403302 Erosion 5 3 2 447948.12222 220693.66879 Rock Hollow 403303 Pipe Outfall 5 1 2 448093.90287 220678.24954 Rock Hollow 403011 Erosion 3 3 1 454667.87566 220692.30328 Cherry Hill 406101 <td></td> <td>,</td> <td>4</td> <td>3</td> <td>3</td> <td>441093.04467</td> <td></td> <td>, , , , , , , , , , , , , , , , , , ,</td>		,	4	3	3	441093.04467		, , , , , , , , , , , , , , , , , , ,
399104 Inadequate Buffer 1 3 2 440766.89611 221169.29490 Near Jackson Branch 399105 Unusual Condition 3 4 3 441050.52742 221515.83703 Near Jackson Branch 400101 Inadequate Buffer 2 3 2 443710.15321 220787.01306 Little Deer Creek 400302 Erosion 3 3 443708.21345 220796.05314 Little Deer Creek 403301 Inadequate Buffer 1 3 1 448124.93189 220692.28864 Rock Hollow 403302 Erosion 5 3 2 447948.12222 220693.66879 Rock Hollow 403303 Pipe Outfall 5 1 2 448093.90287 220677.71585 Rock Hollow 406101 Erosion 3 3 1 454667.87566 220692.30328 Cherry Hill 406102 Pipe Outfall 3 3 1 454690.78048 220767.92888 Cherry Hill 406104 Pipe Outfall </td <td>399102</td> <td>Fish Barrier</td> <td>5</td> <td>3</td> <td>2</td> <td>441095.55074</td> <td>221659.76632</td> <td>Near Jackson Branch</td>	399102	Fish Barrier	5	3	2	441095.55074	221659.76632	Near Jackson Branch
399105 Unusual Condition 3 4 3 441050.52742 221515.83703 Near Jackson Branch 400101 Inadequate Buffer 2 3 2 443710.15321 220787.01306 Little Deer Creek 400102 Erosion 3 3 3 443708.21345 220796.05314 Little Deer Creek 403301 Inadequate Buffer 1 3 1 448124.93189 220692.28864 Rock Hollow 403302 Erosion 5 3 2 447948.12222 220693.66879 Rock Hollow 403303 Pipe Outfall 5 1 2 448093.90287 220677.71585 Rock Hollow 403304 Representative Site 448193.80493 220677.71585 Rock Hollow 406101 Inadequate Buffer 4 3 1 454667.87566 220692.30328 Cherry Hill 406102 Pipe Outfall 3 3 1 454690.78048 220767.92888 Cherry Hill 406103 Fish Barrier 3 <td< td=""><td>399103</td><td>Erosion</td><td>3</td><td>3</td><td>3</td><td>441074.27167</td><td>221585.09415</td><td>Near Jackson Branch</td></td<>	399103	Erosion	3	3	3	441074.27167	221585.09415	Near Jackson Branch
399105 Unusual Condition 3 4 3 441050.52742 221515.83703 Near Jackson Branch 400101 Inadequate Buffer 2 3 2 443710.15321 220787.01306 Little Deer Creek 400102 Erosion 3 3 3 443708.21345 220796.05314 Little Deer Creek 403301 Inadequate Buffer 1 3 1 448124.93189 220692.28864 Rock Hollow 403302 Erosion 5 3 2 447948.12222 220693.66879 Rock Hollow 403303 Pipe Outfall 5 1 2 448093.90287 220677.71585 Rock Hollow 403304 Representative Site 448193.80493 220677.71585 Rock Hollow 406101 Inadequate Buffer 4 3 1 454667.87566 220692.30328 Cherry Hill 406102 Pipe Outfall 3 3 1 454690.78048 220767.92888 Cherry Hill 406105 Inadequate Buffer 3	399104	Inadequate Buffer	1	3	2	440766.89611	221169.29490	Near Jackson Branch
400102 Erosion 3 3 3 443708.21345 220796.05314 Little Deer Creek 403301 Inadequate Buffer 1 3 1 448124.93189 220692.28864 Rock Hollow 403302 Erosion 5 3 2 447948.12222 220693.66879 Rock Hollow 403303 Pipe Outfall 5 1 2 448093.90287 220677.71585 Rock Hollow 40304 Representative Site 448193.80493 220692.30328 Cherry Hill 406101 Erosion 3 3 1 454667.87566 220692.30328 Cherry Hill 406102 Pipe Outfall 3 3 1 454667.87566 220692.30328 Cherry Hill 406103 Fish Barrier 3 4 1 454697.87564 220776.22021 Cherry Hill 406104 Pipe Outfall 3 3 454543.58313 221378.14548 Cherry Hill 406105 Inadequate Buffer 3 2 1 441012.880	399105	,	3	4	3	441050.52742	221515.83703	Near Jackson Branch
403301 Inadequate Buffer 1 3 1 448124.93189 220692.28864 Rock Hollow 403302 Erosion 5 3 2 447948.12222 220693.66879 Rock Hollow 403303 Pipe Outfall 5 1 2 448093.90287 220678.24954 Rock Hollow 403304 Representative Site - 448193.80493 220677.71585 Rock Hollow 406101 Erosion 3 3 1 454667.87566 220692.30328 Cherry Hill 406101 Inadequate Buffer 4 3 1 454667.87566 220692.30328 Cherry Hill 406102 Pipe Outfall 3 3 1 454690.78048 22076.92201 Cherry Hill 406103 Fish Barrier 3 4 1 45471.3548 220751.89272 Cherry Hill 406104 Pipe Outfall 3 3 454543.58313 221378.14548 Cherry Hill 406105 Inadequate Buffer 3 2 1	400101	Inadequate Buffer	2	3	2	443710.15321	220787.01306	Little Deer Creek
100000 1000000 10000000 1000000000000000000000000000000000000	400102	Erosion	3	3	3	443708.21345	220796.05314	Little Deer Creek
403303 Pipe Outfall 5 1 2 448093.90287 220678.24954 Rock Hollow 403304 Representative Site 448193.80493 220677.71585 Rock Hollow 406101 Erosion 3 3 1 454667.87566 220692.30328 Cherry Hill 406101 Inadequate Buffer 4 3 1 454667.87566 220692.30328 Cherry Hill 406102 Pipe Outfall 3 3 1 454667.87566 220692.30328 Cherry Hill 406102 Pipe Outfall 3 3 1 454667.87566 220776.92888 Cherry Hill 406103 Fish Barrier 3 4 1 45471.589457 22077.6.22021 Cherry Hill 406104 Pipe Outfall 3 3 454543.58313 221378.14548 Cherry Hill 406105 Inadequate Buffer 3 2 1 441012.88058 222087.69938 Near Jackson Branch 419102 Fish Barrier 4 4 1	403301	Inadequate Buffer	1	3	1	448124.93189	220692.28864	Rock Hollow
403304 Representative Site 448193.80493 220677.71585 Rock Hollow 406101 Erosion 3 3 1 454667.87566 220692.30328 Cherry Hill 406101 Inadequate Buffer 4 3 1 454667.87566 220692.30328 Cherry Hill 406102 Pipe Outfall 3 3 1 454690.78048 220767.92888 Cherry Hill 406103 Fish Barrier 3 4 1 454690.78048 220767.92888 Cherry Hill 406103 Fish Barrier 3 4 1 454671.13548 220751.89272 Cherry Hill 406105 Inadequate Buffer 3 3 454543.58313 221378.14548 Cherry Hill 406105 Inadequate Buffer 3 2 1 441012.88058 222087.69938 Near Jackson Branch 419102 Fish Barrier 4 4 1 441007.10733 22106.90179 Near Jackson Branch 419102 Representative Site 440770.37478 22304	403302	Erosion	5	3	2	447948.12222	220693.66879	Rock Hollow
406101 Erosion 3 3 1 454667.87566 220692.30328 Cherry Hill 406101 Inadequate Buffer 4 3 1 454667.87566 220692.30328 Cherry Hill 406102 Pipe Outfall 3 3 1 454690.78048 220767.92888 Cherry Hill 406103 Fish Barrier 3 4 1 454715.89457 220776.22021 Cherry Hill 406104 Pipe Outfall 3 3 454671.13548 220751.89272 Cherry Hill 406105 Inadequate Buffer 3 3 454543.58313 221378.14548 Cherry Hill 406105 Inadequate Buffer 3 2 1 441012.88058 22087.69938 Near Jackson Branch 419102 Fish Barrier 4 4 1 441007.10733 222106.90179 Near Jackson Branch 419102 Representative Site 440770.37478 223042.63663 Near Jackson Branch 419104 Fish Barrier 5 3 3	403303	Pipe Outfall	5	1	2	448093.90287	220678.24954	Rock Hollow
406101 Erosion 3 3 1 454667.87566 220692.30328 Cherry Hill 406101 Inadequate Buffer 4 3 1 454667.87566 220692.30328 Cherry Hill 406102 Pipe Outfall 3 3 1 454690.78048 220767.92888 Cherry Hill 406103 Fish Barrier 3 4 1 454715.89457 220776.22021 Cherry Hill 406104 Pipe Outfall 3 3 454671.13548 220751.89272 Cherry Hill 406105 Inadequate Buffer 3 3 454543.58313 221378.14548 Cherry Hill 406105 Inadequate Buffer 3 2 1 441012.88058 222087.69938 Near Jackson Branch 419102 Fish Barrier 4 4 1 441007.10733 222106.90179 Near Jackson Branch 419102 Representative Site 440770.37478 223042.63663 Near Jackson Branch 419104 Fish Barrier 5 3 3	403304	Representative Site				448193.80493	220677.71585	Rock Hollow
406102 Pipe Outfall 3 3 1 454690.78048 220767.92888 Cherry Hill 406103 Fish Barrier 3 4 1 454715.89457 220776.22021 Cherry Hill 406104 Pipe Outfall 3 3 454671.13548 220751.89272 Cherry Hill 406105 Inadequate Buffer 3 3 454543.58313 221378.14548 Cherry Hill 406105 Inadequate Buffer 3 2 1 441012.88058 222087.69938 Near Jackson Branch 419102 Fish Barrier 4 4 1 441007.10733 222106.90179 Near Jackson Branch 419102 Representative Site 440770.37478 223042.63663 Near Jackson Branch 419103 Erosion 3 3 441007.44444 222114.99151 Near Jackson Branch 419104 Fish Barrier 5 3 3 440926.69454 222337.81172 Near Jackson Branch 419105 Fish Barrier 5 2 3 440	406101	Erosion	3	3	1	454667.87566	220692.30328	Cherry Hill
406103 Fish Barrier 3 4 1 454715.89457 220776.22021 Cherry Hill 406104 Pipe Outfall 3 3 3 454671.13548 220751.89272 Cherry Hill 406105 Inadequate Buffer 3 3 454543.58313 221378.14548 Cherry Hill 419101 Inadequate Buffer 3 2 1 441012.88058 222087.69938 Near Jackson Branch 419102 Fish Barrier 4 4 1 441007.10733 222106.90179 Near Jackson Branch 419102 Representative Site 440770.37478 223042.63663 Near Jackson Branch 419103 Erosion 3 3 3 441007.44444 222114.99151 Near Jackson Branch 419104 Fish Barrier 5 3 3 440926.69454 222337.81172 Near Jackson Branch 419105 Fish Barrier 5 2 3 440933.51474 222389.38858 Near Jackson Branch 419106 Erosion 3	406101	Inadequate Buffer	4	3	1	454667.87566	220692.30328	Cherry Hill
406103 Fish Barrier 3 4 1 454715.89457 220776.22021 Cherry Hill 406104 Pipe Outfall 3 3 3 454671.13548 220751.89272 Cherry Hill 406105 Inadequate Buffer 3 3 454543.58313 221378.14548 Cherry Hill 419101 Inadequate Buffer 3 2 1 441012.88058 222087.69938 Near Jackson Branch 419102 Fish Barrier 4 4 1 441007.10733 222106.90179 Near Jackson Branch 419102 Representative Site 440770.37478 223042.63663 Near Jackson Branch 419103 Erosion 3 3 3 441007.44444 222114.99151 Near Jackson Branch 419104 Fish Barrier 5 3 3 440926.69454 222337.81172 Near Jackson Branch 419105 Fish Barrier 5 2 3 440933.51474 222389.38858 Near Jackson Branch 419106 Erosion 3	406102	Pipe Outfall	3	3	1	454690.78048	220767.92888	Cherry Hill
406104 Pipe Outfall 3 3 3 454671.13548 220751.89272 Cherry Hill 406105 Inadequate Buffer 3 3 454543.58313 221378.14548 Cherry Hill 419101 Inadequate Buffer 3 2 1 441012.88058 222087.69938 Near Jackson Branch 419102 Fish Barrier 4 4 1 441007.10733 222106.90179 Near Jackson Branch 419102 Representative Site 440770.37478 223042.63663 Near Jackson Branch 419103 Erosion 3 3 3 441007.44444 222114.99151 Near Jackson Branch 419104 Fish Barrier 5 3 3 440926.69454 222337.81172 Near Jackson Branch 419105 Fish Barrier 5 2 3 440933.51474 222389.38858 Near Jackson Branch 419106 Erosion 3 3 3 440933.10146 222419.52299 Near Jackson Branch 419107 Inadequate Buffer 1								· · ·
406105 Inadequate Buffer 3 3 3 454543.58313 221378.14548 Cherry Hill 419101 Inadequate Buffer 3 2 1 441012.88058 222087.69938 Near Jackson Branch 419102 Fish Barrier 4 4 1 441007.10733 222106.90179 Near Jackson Branch 419102 Representative Site 440770.37478 223042.63663 Near Jackson Branch 419103 Erosion 3 3 3 441007.44444 222114.99151 Near Jackson Branch 419104 Fish Barrier 5 3 3 440926.69454 222337.81172 Near Jackson Branch 419105 Fish Barrier 5 2 3 440933.51474 222389.38858 Near Jackson Branch 419106 Erosion 3 3 3 440933.10146 222419.52299 Near Jackson Branch 419107 Inadequate Buffer 1 3 3 440933.10146 222419.52299 Near Jackson Branch			3	3	3			· · ·
419101 Inadequate Buffer 3 2 1 441012.88058 222087.69938 Near Jackson Branch 419102 Fish Barrier 4 4 1 441007.10733 222106.90179 Near Jackson Branch 419102 Representative Site 440770.37478 223042.63663 Near Jackson Branch 419103 Erosion 3 3 3441007.44444 222114.99151 Near Jackson Branch 419104 Fish Barrier 5 3 3440926.69454 222337.81172 Near Jackson Branch 419105 Fish Barrier 5 2 3 440933.51474 222389.38858 Near Jackson Branch 419106 Erosion 3 3 3 440933.10146 222311.172 Near Jackson Branch 419106 Erosion 3 3 3 440933.10146 222389.38858 Near Jackson Branch 419107 Inadequate Buffer 1 3 3 440933.10146 222311.5299 Near Jackson Branch								· · ·
419102 Fish Barrier 4 4 1 441007.10733 222106.90179 Near Jackson Branch 419102 Representative Site 440770.37478 223042.63663 Near Jackson Branch 419103 Erosion 3 3 441007.44444 222114.99151 Near Jackson Branch 419104 Fish Barrier 5 3 3 440926.69454 222337.81172 Near Jackson Branch 419105 Fish Barrier 5 2 3 440933.51474 222389.38858 Near Jackson Branch 419106 Erosion 3 3 3 440933.10146 222419.52299 Near Jackson Branch 419107 Inadequate Buffer 1 3 3 440926.69454 222337.81172 Near Jackson Branch	419101	Inadequate Buffer	3	2	1	441012.88058	222087.69938	
419102 Representative Site 440770.37478 223042.63663 Near Jackson Branch 419103 Erosion 3 3 3 441007.44444 222114.99151 Near Jackson Branch 419104 Fish Barrier 5 3 3 440926.69454 222337.81172 Near Jackson Branch 419105 Fish Barrier 5 2 3 440933.51474 222389.38858 Near Jackson Branch 419106 Erosion 3 3 3 440933.10146 222419.52299 Near Jackson Branch 419107 Inadequate Buffer 1 3 3 440926.69454 222337.81172 Near Jackson Branch		Fish Barrier	4	4	1			
419103 Erosion 3 3 3 441007.44444 222114.99151 Near Jackson Branch 419104 Fish Barrier 5 3 3 440926.69454 222337.81172 Near Jackson Branch 419105 Fish Barrier 5 2 3 440933.51474 222389.38858 Near Jackson Branch 419106 Erosion 3 3 3 440933.10146 222419.52299 Near Jackson Branch 419107 Inadequate Buffer 1 3 3 440926.69454 222337.81172 Near Jackson Branch								
419104 Fish Barrier 5 3 3 440926.69454 222337.81172 Near Jackson Branch 419105 Fish Barrier 5 2 3 440933.51474 222389.38858 Near Jackson Branch 419106 Erosion 3 3 3 440933.10146 222419.52299 Near Jackson Branch 419107 Inadequate Buffer 1 3 3 440926.69454 222337.81172 Near Jackson Branch			3	3	3			
419105 Fish Barrier 5 2 3 440933.51474 222389.38858 Near Jackson Branch 419106 Erosion 3 3 3 440933.10146 222419.52299 Near Jackson Branch 419107 Inadequate Buffer 1 3 3 440926.69454 222337.81172 Near Jackson Branch					3			
419106 Erosion 3 3 3 440933.10146 222419.52299 Near Jackson Branch 419107 Inadequate Buffer 1 3 3 440926.69454 222337.81172 Near Jackson Branch				2				
419107 Inadequate Buffer 1 3 3 440926.69454 222337.81172 Near Jackson Branch			3	3	3			
	419108	Erosion	3	3	4	440985.72710	222961.62673	Near Jackson Branch

Listing of Sites By Site Number

Site	Problem	Severity	Correctability	Access	X_COORD	Y_COORD	STREAM
419110	Fish Barrier	5	3	4	440876.67859	223014.03656	Near Jackson Branch
419111	Fish Barrier	5	2	5	440824.39095	223033.33442	Near Jackson Branch
419113	Erosion	3	3	5	440726.07934	223048.29861	Near Jackson Branch
419114	Fish Barrier	5	2	5	440548.07913	223104.39077	Near Jackson Branch

Listing of Sites by Problem for the second round of fieldwork

Erosion

					/				Inestered	./		
Prot	site	THRE	Possible Cause	Jer	other He	and use of	Landuserio		instrutue Intestered	3	overity co	Inectability
Erosion	288202	Widening	Below road crossing	4000	4	Forest	Forest	No		3	3	1
Erosion	311205	Widening	Bend at steep slope	1500	6	Forest	Forest	No		3	4	4
Erosion	333201	Widening	Bend at steep slope	300	20	Forest	Forest	No		3	4	5
Erosion	337205	Downcutting	Bend at steep slope	100	7	Forest	Crop field	No		3	4	3
Erosion	358208	Downcutting	Bend at steep slope	800	5	Crop field	Crop field	No		3	3	3
Erosion	358212	Widening	Bend at steep slope	50	10	Crop field	Forest	No		3	4	4
Erosion	358215	Downcutting	Bend at steep slope	800	5	Shrubs/Small Trees	Shrubs/Small Trees	No		3	3	4
Erosion	359103	Widening	Bend at steep slope	1500	3	Pasture	Pasture	No		3	3	3
Erosion	362301	Widening	Bend at steep slope	1100	4.5	Forest	Forest	No		3	3	3
Erosion	379101	Widening	Bend at steep slope	1900	3	Shrubs/Small Trees	Shrubs/Small Trees	No		3	3	3
Erosion	380101	Widening	Bend at steep slope	600	3.5	Shrubs/Small Trees	Shrubs/Small Trees	No		3	3	3
Erosion	382302	Widening	Unknown	1000	4	Forest	Forest	No		3	3	4
Erosion	387103	Widening	Bend at steep slope	150	7	Shrubs/Small Trees	Lawn	No		3	3	1
Erosion	399103	Widening	Land use change upstream	1800	5	Pasture	Pasture	Yes	Fence on right	3	3	3
Erosion	400102	Widening	Bend at steep slope	900	6	Pasture	Crop field	No		3	3	3
Erosion	406101	Widening	Bend at steep slope	300	6	Shrubs/Small Trees	Lawn	No		3	3	1
Erosion	419103	Widening	Land use change upstream	500	4	Forest	Forest	No		3	3	3
Erosion	419106	Widening	Bend at steep slope	1600	4	Pasture	Pasture	No		3	3	3
Erosion	419108	Widening	Bend at steep slope	400	3	Forest	Forest	No		3	3	4
Erosion		Widening	Unknown	700	3	Forest	Forest	No		3	3	5
Erosion	316223	Widening	Bend at steep slope	100	6	Shrubs/Small Trees	Forest	No		4	3	3
Erosion	333204	Widening	Bend at steep slope	200	5	Forest	Paved	Yes	Close to road	4	3	1
Erosion	359217	Widening	Bend at steep slope	200	5	Shrubs/Small Trees	Shrubs/Small Trees	No		4	3	5
Erosion	367105	Widening	Bend at steep slope	300	3	Shrubs/Small Trees	Shrubs/Small Trees	No		4	2	1
Erosion	367106	Widening	Bend at steep slope	500	3	Lawn	Forest	No		4	2	2
Erosion	386102	Widening	Bend at steep slope	200	3	Lawn	Forest	No		4	2	1
Erosion		Widening	Bend at steep slope	900	2	Pasture	Pasture	No		4	2	2
Erosion	387102	Widening	Bend at steep slope	300	3	Lawn	Lawn	No		4	3	1
Erosion	399101	Widening	Bend at steep slope	300	5	Forest	Forest	No		4	3	3
Erosion	316220	Headcutting	Bend at steep slope	40	6	Forest	Shrubs/Small Trees	No		5	3	2
Erosion	387104	Widening	Bend at steep slope	100	6	Forest	Forest	No		5	3	2
Erosion	403302	Downcutting	Unknown	600	2	Pasture	Pasture	No		5	3	2

Problem	Sile	634	15 ⁵² 11	shaded with	anti-sut	dinnight e	of the suff	and use let	Land Use Rive	A.	scentivestability interest	shed	sity con	ectability Acce	55 Wellard
Inadequate Buffer	288204		Both	0	0	3800	1500	Crop field	Shrubs/Small Trees	No	No	1	3	3	3
Inadequate Buffer	333205	Both	Left	0	0	700	2600	Lawn	Paved	No	No	1	4	1	4
Inadequate Buffer	359101	Both	Both	0	0	3300	3300	Pasture	Pasture	Yes	Cattle	1	3	3	2
Inadequate Buffer	359216	Both	Both	0	0	1300	1300	Pasture	Pasture	No	Cattle	1	3	3	2
Inadequate Buffer	379102	Both	Both	0	0	3600	3600	Pasture	Pasture	No	No	1	3	3	4
Inadequate Buffer	387101	Both	Both	0	0	1300	1300	Lawn	Lawn	No	Yes	1	2	3	3
Inadequate Buffer	387105	Both	Both	0	0	1500	1500	Pasture	Pasture	No	Horses	1	3	3	3
Inadequate Buffer	387107	Both	Both	0	0	2300	2300	Paved/Pasture	Lawn	No	No	1	3	2	3
Inadequate Buffer	399104	Both	Both	0	0	1200	1800	Pasture	Pasture	No	Cattle	1	3	2	3
Inadequate Buffer	403301	Both	Both	0	0	2300	2300	Pasture	Pasture	No	No	1	3	1	2
Inadequate Buffer	419107	Both	Both	0	0	1700	1700	Pasture	Pasture	No	No	1	3	3	3
Inadequate Buffer	386104	Both	Both	0	0	900	900	Pasture	Pasture	No	No	2	2	2	3
Inadequate Buffer	387106	Both	Both	0	0	600	600	Lawn	Lawn	No	No	2	2	1	2
Inadequate Buffer	400101	Both	Both	0	0	600	600	Crop field	Pasture	No	No	2	3	2	4
Inadequate Buffer	288203	Left	Left	0		1500		Shrubs/Small Trees	Forest	No	No	3	2	3	3
Inadequate Buffer	337202	Both	Left	0	20	500	500	Lawn	Lawn	No	No	3	2	3	3
Inadequate Buffer	358207	Both	Both	0	15	1200	900	Crop field	Crop field	No	No	3	3	3	3
Inadequate Buffer	367107	Left	Left	0		2000		Pasture	Forest	No	No	3	2	3	4
Inadequate Buffer	406105	Right	Right		0		1200	Forest	Crop field	No	No	3	3	3	1
Inadequate Buffer	419101	Left	Left	0		1000		Lawn	Forest	No	No	3	2	1	3
Inadequate Buffer	406101	Both	Both	0	25	300	300	Shrubs/Small Trees	Paved	No	No	4	3	1	3
Inadequate Buffer	359218	Left	Left	10		100		Crop field	Forest	No	No	5	3	3	4
Inadequate Buffer	367101	Left	Left	0		100		Lawn	Forest	No	No	5	1	1	5
Inadequate Buffer	367104	Both	Both	0	0	200	200	Lawn	Lawn	No	No	5	2	2	3
Inadequate Buffer	386101	Right	Right		0		300	Forest	Shrubs/Small Trees	No	No	5	2	2	4

Problem	n Gite	Date	BIOKE	se tupe	Pesson		OPUM DE	APHUM Seven	N Correct	ACCESS
Fish Barrier	359216	2/6/2006		Instream pond	Too high	12		3	5	4
Fish Barrier	367103	2/3/2006	Total	Road crossing	Too high	12		3	4	1
Fish Barrier	406103	2/3/2006	Total	Road crossing	Too high	18		3	4	1
Fish Barrier	288201	2/3/2006	Total	Road crossing	Too high	24		4	4	1
Fish Barrier	419102	2/3/2006	Total	Road crossing	Too high	8		4	4	1
Fish Barrier	333202	2/3/2006	Total	Natural falls	Too high	36		5	3	4
Fish Barrier	333203	2/3/2006	Temporary	Debris dam	Too high	24		5	2	3
Fish Barrier	337201	2/6/2006	Temporary	Debris dam	Too high	36		5	3	5
Fish Barrier	358213	2/6/2006	Temporary	Debris dam	Too shallow		2	5	1	3
Fish Barrier	359102	2/10/2006	Temporary	Debris dam	Too high	18		5	2	3
Fish Barrier	362302	2/3/2006	Temporary	Debris dam	Too high	24		5	1	3
Fish Barrier	399102	2/6/2006	Total	Natural falls	Too high	24		5	3	2
Fish Barrier	419104	2/6/2006	Total	Natural falls	Too high	6		5	3	3
Fish Barrier	419105	2/6/2006	Total	Natural falls	Too high	8		5	2	3
Fish Barrier	419110	2/6/2006	Temporary	Debris dam	Too high	48		5	3	4
Fish Barrier	419111	2/6/2006	Temporary	Debris dam	Too high	12		5	2	5
Fish Barrier	419114	2/6/2006	Temporary	Debris dam	Too high	24		5	2	5

Problem	n Sile	OutenTY	e pipe type	Localit	not Pipe	oneter (i	amely	dill co	of 06	of csever	ity Course	debitty Access
Pipe Outfall	406102	Stormwater	Concrete Pipe	Right bank	16		Yes		None	3	3	1
Pipe Outfall	406104	Pond Overflow	Smooth Metal Pipe	Right bank	16		Yes	Clear	None	3	3	3
Pipe Outfall	334201	Pumping Station	Concrete Pipe	Left bank	144		No			5	1	2
Pipe Outfall	334202	Pumping Station	Concrete Pipe	Left bank	36		No			5	1	2
Pipe Outfall	334204	Stormwater	Concrete Pipe	Left bank	12		No			5	1	1
Pipe Outfall	337203	Unknown	Plastic	Left bank	4		No			5	2	2
Pipe Outfall	403303	Stormwater	Plastic	Right bank	4		No			5	1	2

Proben	Site	Describe	Description	Potentia	ause Seve	in cone	ctability Access
Unusual Condition	358209		Ag Stream Crossing		3	4	3
Unusual Condition	399105	Excessive Algae	Algae covers bottom of stream	Livestock runoff	3	4	3
Unusual Condition	311203		Tractor/ATV Crossing Stream; Causing some sediment to enter stream		4	4	3
Unusual Condition	358211		Piped Sream		4	3	2
Unusual Condition	386103		Sand Bags enhancing stone weir to create pond		4	2	2
Unusual Condition	337204		Bank Stabilization		5	2	2
Comment	316222		wood dumped in stream bed				

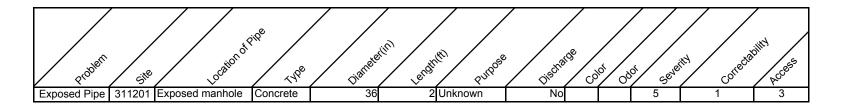
Channel Alterations

Problem	Site	THRE		tonvid	nun nun Petrutti	Sernial Se	Jon Jone Here	agin Crann	d Crossi	not nabo	Left Contribution	N Cone	ACCESS ACCESS
Channel Alteration	334203	Concrete	96	250	Yes	Yes	No	No			3	4	1
Channel Alteration	367102	Rip-rap	48	100	Yes	No	No	Below		50	5	3	1

Trash Dumping

Prober	Sile	THRE	41	CHO205	Set neasure		Junteer Prof	14	whet hame	ity cone	tability Access
Trash Dumping	316221	Construction	1		Single Site	Yes	Private		5	2	2
Trash Dumping	337206	Fencing	0.5		Single Site	Yes	Private		5	2	2

Exposed Pipes



Problem	Site	SUBSIT	ate Emped	defress stelle	tor Fish Crame	allor settret	ostion velocit	HDEOHT FION	Vegers	stor Bank	onditor pipelian estation
Elbow Branch											
Representative Site	311202	Optimal	Marginal	Marginal	Optimal	Marginal	Suboptimal	Suboptimal	Marginal	Marginal	Suboptimal
Representative Site	311204	Optimal	Suboptimal	Marginal	Optimal	Suboptimal	Optimal	Optimal	Marginal	Suboptimal	Optimal
Little Deer Creek											
Representative Site	316219	Suboptimal	Suboptimal	Poor	Suboptimal	Marginal	Marginal	Marginal	Marginal	Marginal	Suboptimal
Representative Site	358210	Marginal	Marginal	Poor	Poor	Poor	Suboptimal	Optimal	Marginal	Marginal	Poor
Representative Site	358214	Optimal	Optimal	Suboptimal	Suboptimal	Suboptimal	Suboptimal	Suboptimal	Suboptimal	Marginal	Suboptimal
Representative Site	359104	Suboptimal	Poor	Marginal	Suboptimal	Optimal	Suboptimal	Optimal	Optimal	Suboptimal	Poor
Representative Site	380102	Optimal	Suboptimal	Marginal	Optimal	Suboptimal	Suboptimal	Optimal	Optimal	Suboptimal	Suboptimal
Near Jackson Branch											
Representative Site	419102	Optimal	Suboptimal	Suboptimal	Optimal	Optimal	Optimal	Optimal	Optimal	Suboptimal	Optimal
Rock Hollow											
Representative Site	382301	Optimal	Suboptimal	Optimal	Optimal	Suboptimal	Optimal	Optimal	Optimal	Suboptimal	Optimal
Representative Site	383301	Optimal	Suboptimal	Optimal	Optimal	Suboptimal	Optimal	Optimal	Optimal	Suboptimal	Optimal
Representative Site	403304	Optimal	Suboptimal	Marginal	Marginal	Poor	Suboptimal	Optimal	Suboptimal	Marginal	Marginal

Problem	Sile	WidthPi	the width	un width?	ool Deptric	the Deptric	un Deoth	Pool Bottom Type
Elbow Branch								
Representative Site	311202	72	120	48	2	6	24	Cobble
Representative Site	311204	180	180	22	3	12	12	Cobble
Little Deer Creek								
Representative Site	316219	60	4060					
Representative Site	358210	84	84	84	2	4	5	Sand
Representative Site	358214	96	96	96	3	6	12	Gravel
Representative Site	359104	60	72		3	6		Cobble
Representative Site	380102	120	170	60	4	8	24	Cobble
Near Jackson Branch								
Representative Site	419102	60	72	60	2	4	8	Cobble
Rock Hollow								
Representative Site	382301	120	72	120	3	9	48	Cobble
Representative Site	383301	120	78	96	5	8	18	Cobble
Representative Site	403304	78	78	78	6	12	15	Cobble