

#### **NSA Annapolis**

## **Climate Change – Sea Level Rise**

Where We Are Where We Are Going How We Get There

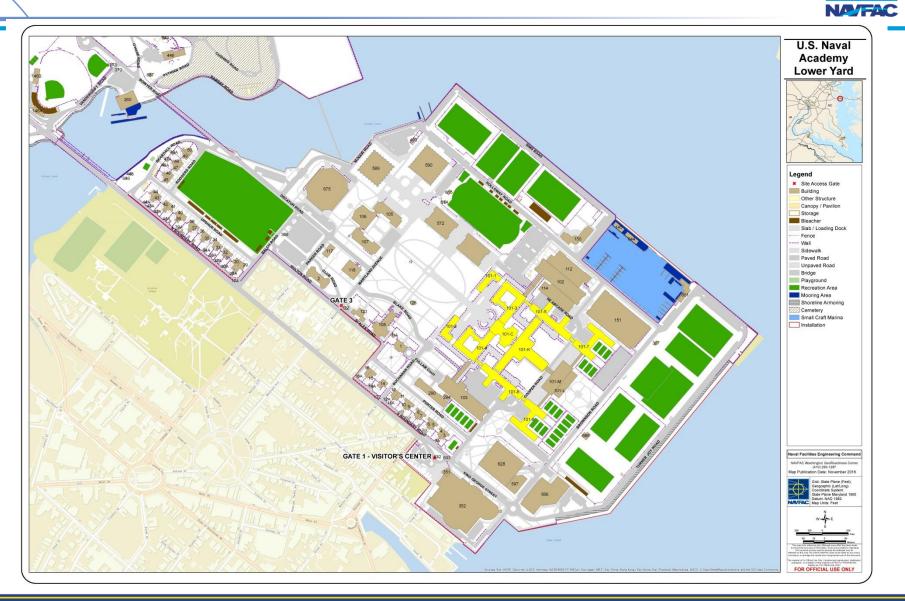
March 6, 2017

### NSA Annapolis Overview Map





# NSA Annapolis – USNA Lower Yard



## Where We Are



•NSA Annapolis and the US Naval Academy are experiencing the following conditions which make the installation susceptible to the impacts of climate change

- -Increased coastal and nuisance flooding
- -Increased number of storm events
- -Sea level rise
- -Land subsidence
- -Aging stormwater system

–Increase in number of yellow, red and black flag days





•Sea level rise and subsidence

#### -Increased minor/nuisance flooding

•Approximately 40 events per year

- -Subsidence
- •Aging stormwater system –Flooding through storm inlets
- •Utility system

-Flooding through utility tunnels

Increase in storm events and severity

-Isabel (2003) no longer considered 100-year event (surge 7.8')

# What we are Protecting



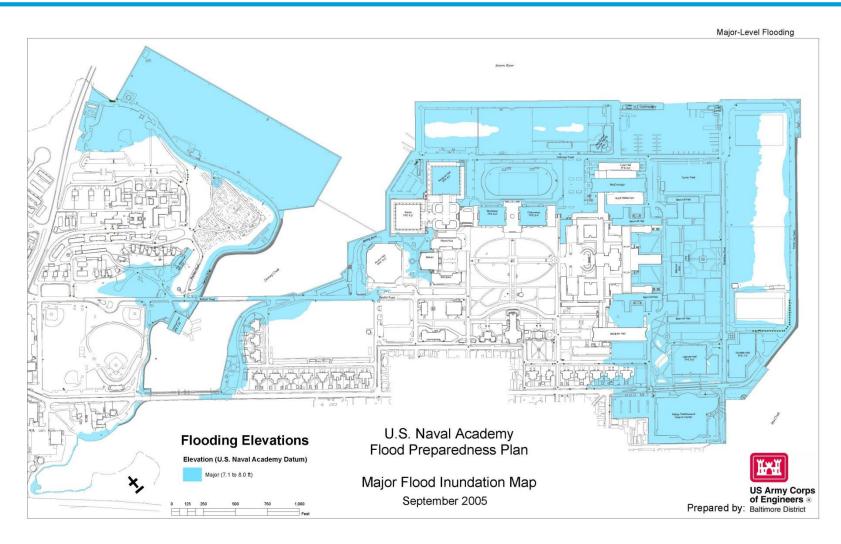
#### US Naval Academy

#### -Historic structures - mission critical facilities

- •Approximately 15 historic structures within the inundation area
- •Plant Replacement Value \$1.6B
- -Utility systems
- -Transportation systems

# **NSA Annapolis Inundation Map**









#### High Tide and Wind Combination December 2012









#### Nimitz/Rickover Parking Lot Sewall not over topped

#### Brownson Road Sewall not over topped



## **Subsidence**





NAVFAC WASHINGTON – PUBLIC WORKS DEPARTMENT ANNAPOLIS

### Transportation System Closures September 10, 2015



#### King George Street USNA

#### Gate 1 - Closed 7- 8 inches water



# **Weather Events**



**Isabel 2003**  Storm surge 7.89' •Flooding -Initially through storm drains and utility tunnels •\$150M - 200M damage Mission Impact -Temporary housing and classrooms

## **September 10, 2015**

- •3.346 inches of rain
  - -Door dams and sand bags deployed
    - •\$40,107
  - -Damage from event

•\$41,675 (estimated)















# An installation and mission that adapt to the impacts of climate change



#### **•USNA Expertise and Guidance**

- -Sea Level Rise Committee established by VADM Cater
  - •Provides analysis, guidance, and recommendations to USNA Superintendent on climate change
  - Identify vulnerabilities and prioritize solutions to minimize negate impacts to the installation and USNA operations



#### •Executive Orders and Federal Guidance

- -E.O. 13653 Preparing US for Impacts of Climate Change
- -E.O. 11988 Floodplain Management
  - Federal Flood Risk Management Standard (Required by E.O. 11998)

-Has national security exemptions

#### -DoD Directive 4715.21 – Climate Change Adaptation and Resilience



### Planning

#### -Navy Guidance

- NAVFAC Planning Tool
  - -Climate Change Installation Adaptation and Resilience
- Installation Development Plans (Installation Comprehensive Plan)
- Required to take climate change into consideration for the siting and development of future projects and programming

#### -Site Approvals/Review

- Is project located in floodplain?
  - -Mitigation for location of project

#### -Construction projects

- Stormwater system repairs
- Relocation of utility system



Standing water in utility tunnels



## •Physical Barriers –Sea Wall –Door Dams/Sand bags –Aquafence or similar product



#### USNA Door Dam - Nimitz



Aquafence



#### Automated Door Dam



### Outreach and Collaboration


#### -City of Annapolis

• Cultural Resources Hazard Mitigation Committee


- **–US Army Corps of Engineers**
- -Maryland Silver Jackets
- -NOAA
- -Miami-Dade County
- -Other Naval Installations

## **QUESTIONS**











## **Contact Information**



#### **Kevin Jenkins**

### Facility Management Division Director 410.293.1290 kevin.w.jenkins@navy.mil

#### Gail E. Kenson, AICP

Community Planning Liaison Officer 410.293.1289 gail.kenson@navy.mil