Regional Conservation Partnerships

How they benefit land trusts and other partners

Presented by Bill Labich, Senior Conservationist, Highstead Foundation

2017 Maryland Land Conservation Conference June 8, 2017

The Pearlstone Retreat and Conference Center 5425 Mt Gilead Road, Reisterstown, MD

RCP Workshop Agenda

- RCPs at Scale Single, Nested, Networked
 - What are they?
 - Why do land trusts use them?
 - What do they do?
- Two RCPs and how they use governance, information-sharing, and finance tools to advance the pace and practice of regional or large landscape conservation by building capacity, prioritizing, and acquiring funding
- Break-out discussion: Discuss an Existing Collaborative or a New RCP
- Open Q&A
- Wrap-up & Passing Out the Handbooks




Wildlands and Woodlands



A Vision for the Forests of Massachusetts

David Foster, David Kittredge, Brian Donahue, Glenn Motzkin, David Orwig, Aaron Ellison, Brian Hall, Betsy Colburn and Anthony D'Amato



Regional Conservation Partnerships (RCPs)

An informal yet organized network of people, representing private and public organizations and agencies,

who collaborate over time

to develop and implement

a shared conservation vision

across town and sometimes state and

international boundaries.











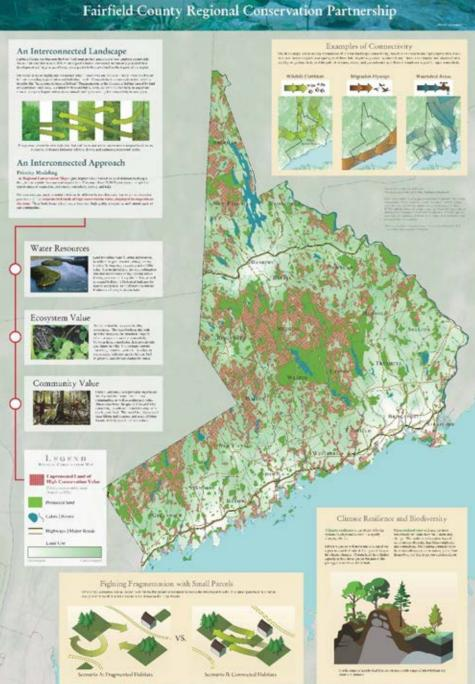


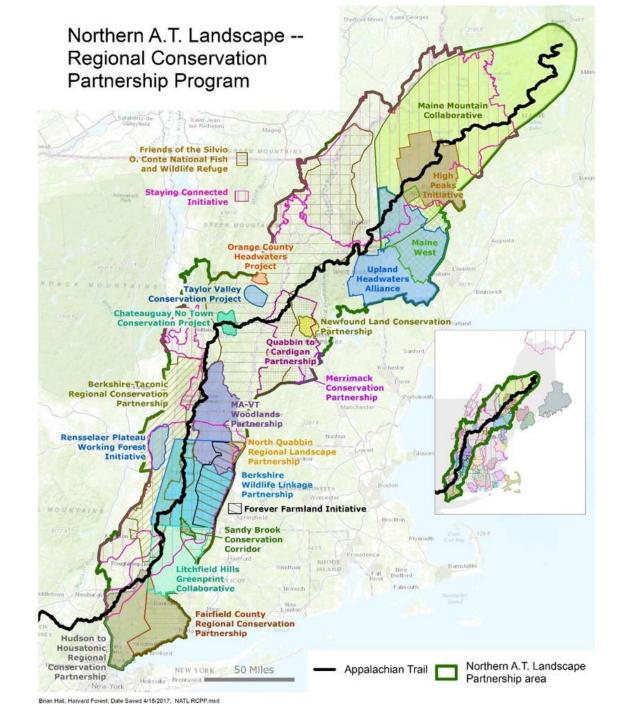


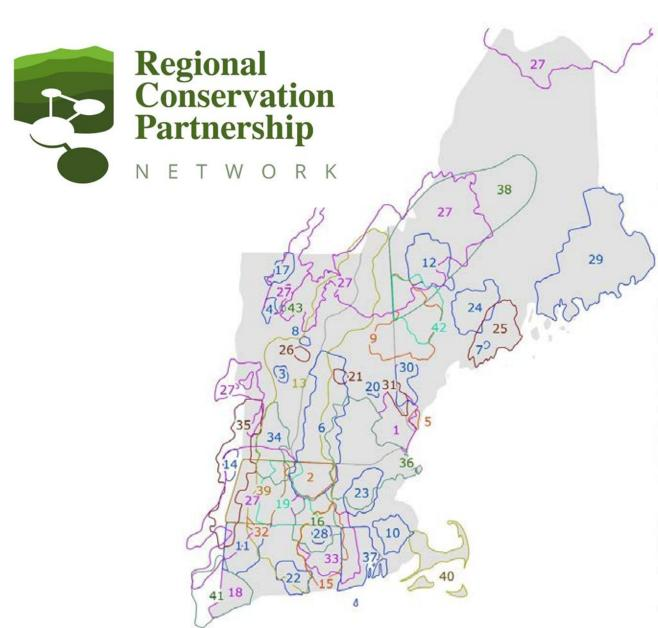




Our Vision for Connectivity Fairfield-County Regional Conservation Partnership

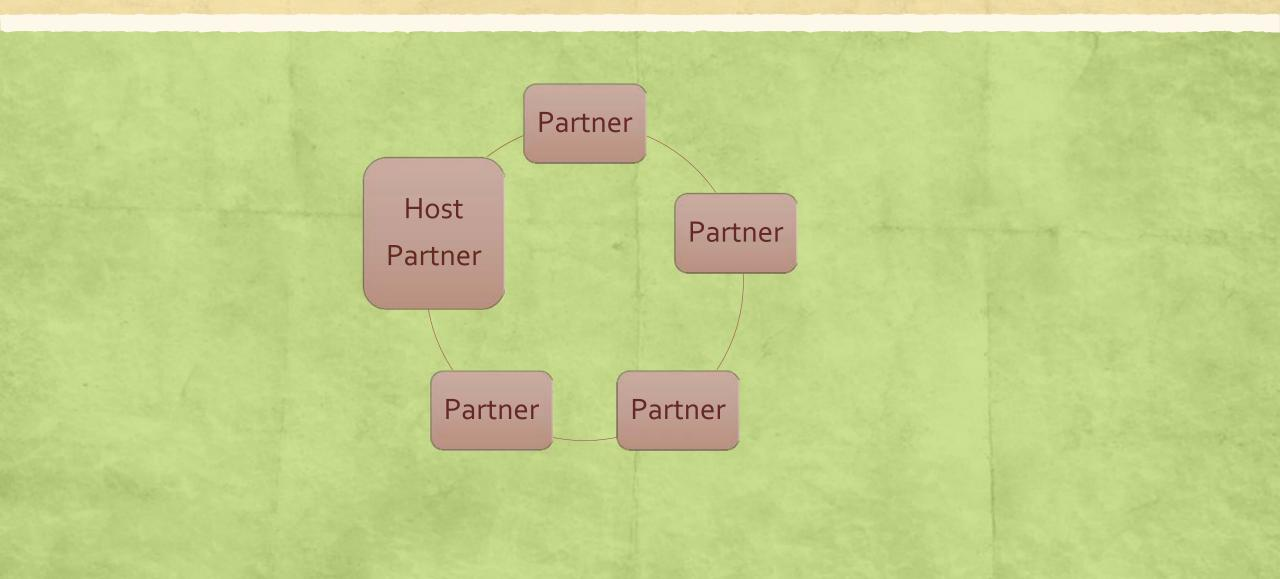




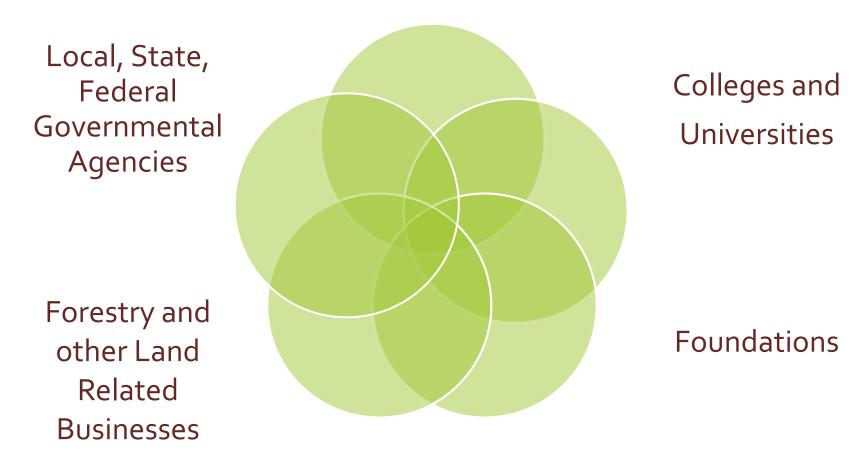


- 1 Great Bay Resource Protection Partnership
- 2 North Quabbin Regional Landscape Partnership
- 3 Chateauguay No Town Conservation Project
- 4 Chittenden County Uplands Conservation Project
- 5 Mt. Agamenticus to the Sea Conservation Initiative
- 6 Quabbin to Cardigan Partnership
- 7 River-Link
- 8 Orange County Headwaters Project
- 9 Upland Headwaters Alliance
- 10 Resilient Taunton Watershed Network
- 11 Litchfield Hills Greenprint Collaborative
- 12 High Peaks Initiative
- 13 Friends of the Silvio O. Conte National Fish and Wildlife Refuge
- 14 Rensselaer Plateau Working Forest Initiative
- 15 Thames River Basin Partnership
- 16 Mass-Conn Sustainable Forest Partnership
- 17 Cold Hollow to Canada Forest Link Project
- 18 Fairfield County Regional Conservation Partnership
- 19 Forever Farmland Initiative
- 20 Belknap Range Conservation Coalition
- 21 Newfound Land Conservation Partnership
- 22 Lower CT River and Coastal Region Land Trust Exchange
- 23 West Suburban Conservation Council
- 24 Kennebec Woodland Partnership
- 25 12 Rivers Conservation Initiative
- 26 Taylor Valley Conservation Project
- 27 Staying Connected Initiative
- 28 Quiet Corner Initiative
- 29 Downeast Conservation Network
- 30 Forest Works!
- 31 Salmon Falls Watershed Collaborative
- 32 Sandy Brook Conservation Corridor
- 33 Southern New England Forest Heritage Partnership
- 34 MA-VT Woodlands Partnership
- 35 Berkshire-Taconic Regional Conservation Partnership
- 36 Merrimack Conservation Partnership
- 37 Rhode Island Woodland Partnership
- 38 Maine Mountain Collaborative
- 39 Berkshire Wildlife Linkage Partnership
- 40 Massachusetts Coastal Pine Barrens Partnership
- 41 Hudson to Housatonic Regional Conservation Partnership
- 42 Maine West
- 43 Shutesville Hill Wildlife Corridor Project

Anatomy of a Regional Conservation Partnership



Non-Governmental Conservation Organizations (e.g. local, regional, state-wide, and national) (or RCPs of all of these and others)



Attributes of Conserving RCPs

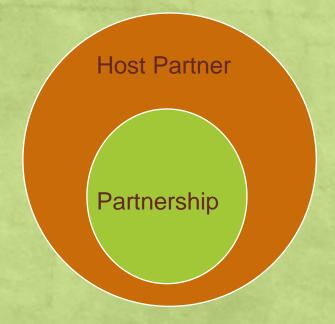
- Partners meet regularly and inperson
- Size of the region
- # towns in region
- Host partner full-time positions
- Ratio of Host Partner Territory to Partnership Region
- 2+ governance bodies
- Towns represented

- Have a mapped vision
- Towns involved in conservation planning
- Partners can get staffing & funding
- Partners coordinate activities
- Age of the RCP

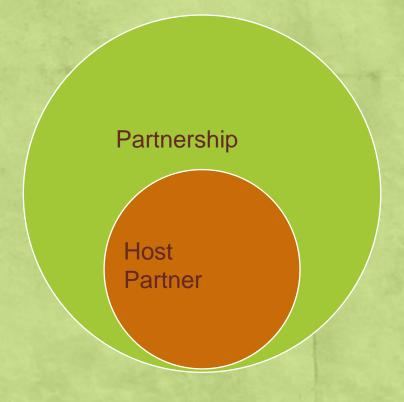
Source: Labich, W.G., E.M. Hamin, and S. Record. 2013. Regional Conservation Partnerships in New England. *Journal of Forestry* 111(5):326-334.

Host Partner Territory: Partnership Territory

Become Conserving Sooner



Take More Time



RCPs: Why do Land Trusts and others use them?

- Build the capacity of their organizations to succeed
 - Information-sharing & training
 - Coordination
 - Staffing
 - New partners
- Identify the best lands to protect
 - Using best available science
 - Landscape scale approach
- Funding
 - Attract more and different funding
 - Cooperate vs compete

And these three reasons are all connected.



Our Region

Why is the MassConn region so important?

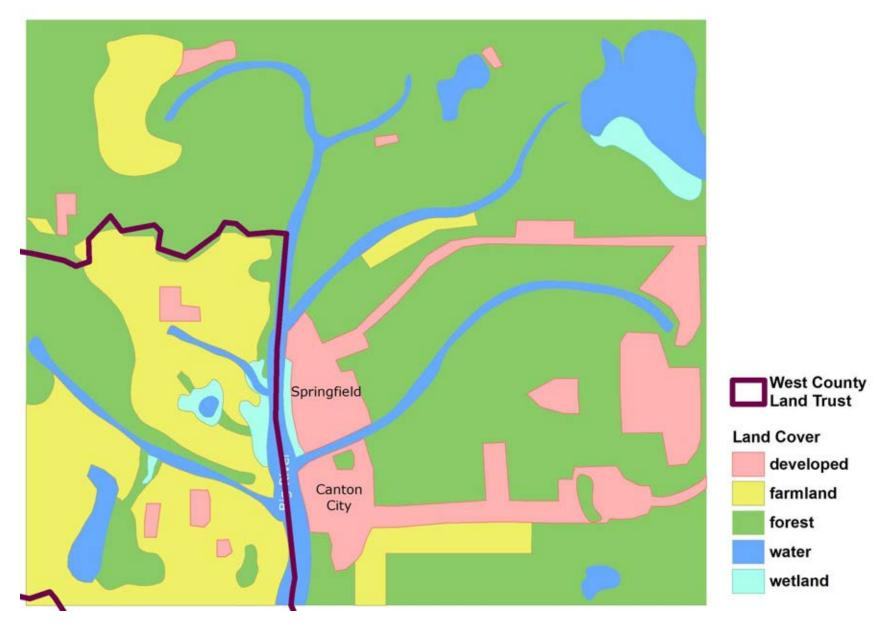
The maps below clearly illustrate a compelling need for land conservation in our region. While the region is currently largely rural and well-covered in forestlands, many towns have seen a dramatic rise in population and development is encroaching quickly. Our proximity to urban and suburban development makes the region desirable for housing, and the pressure on landowners to develop continues to increase.

Why Work in RCPs?: Increase Capacity, Help prioritizing resources, More funding Land Trust Scale vs RCP Scale

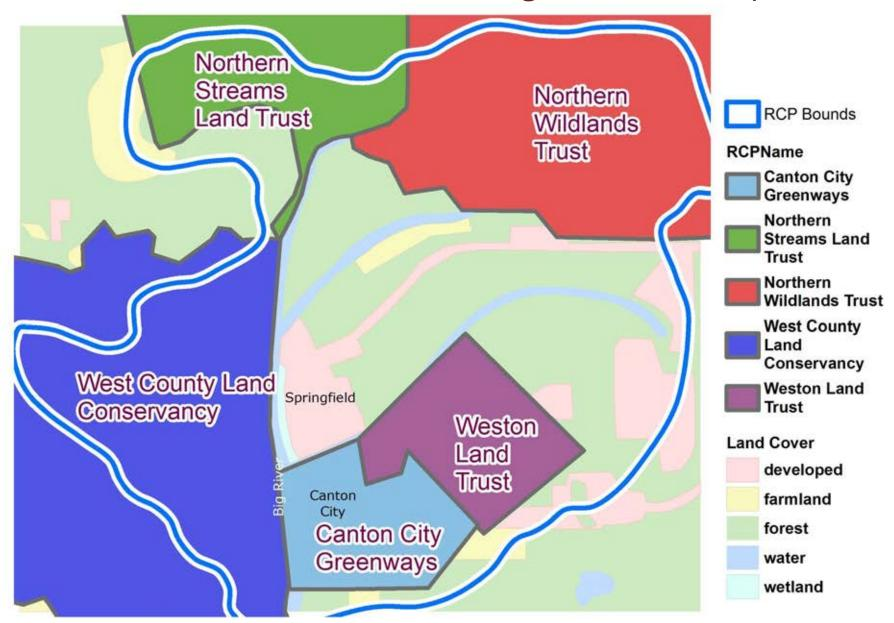




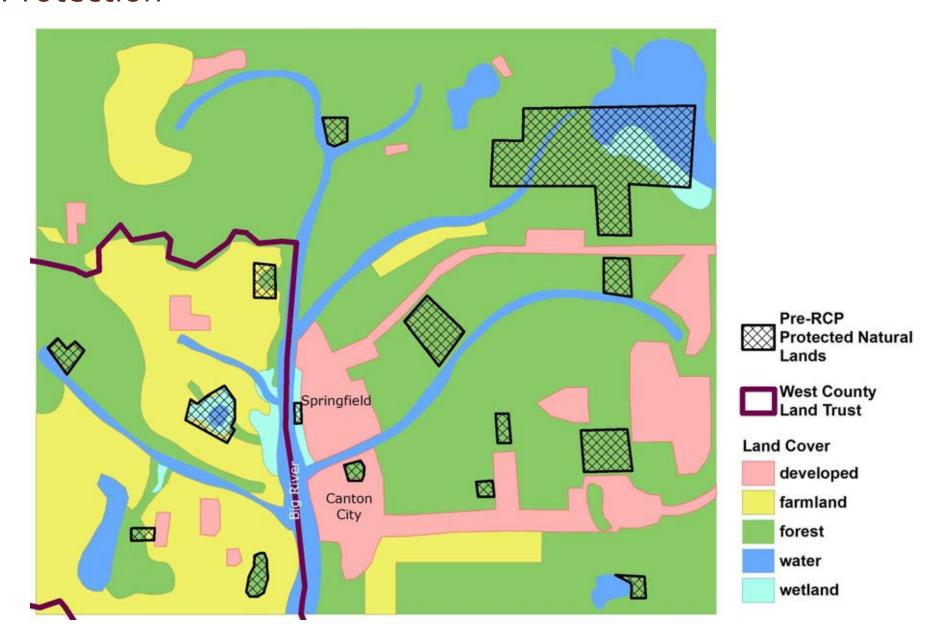
Regional Scale



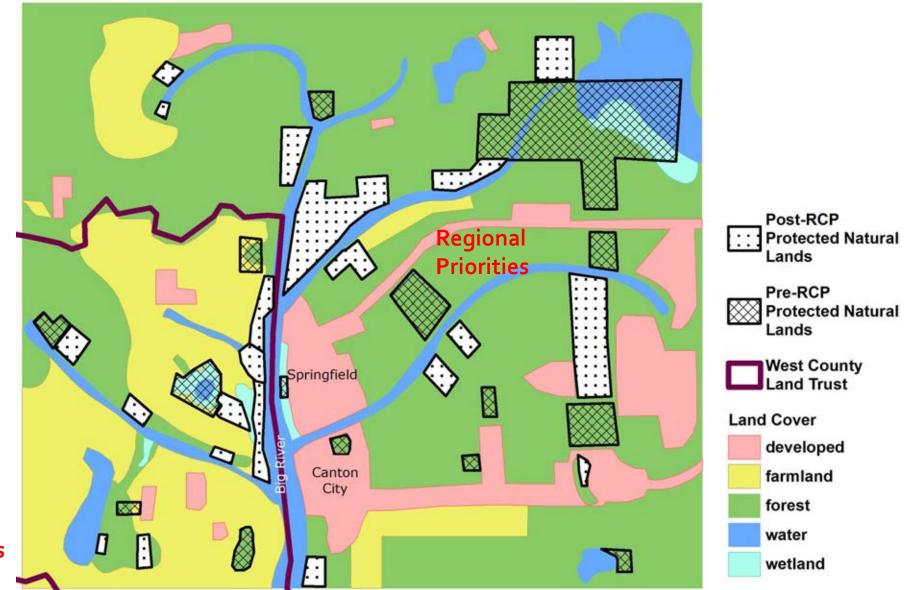
Five Land Trusts form an RCP in a Shared Regional Landscape



Pre-RCP Protection

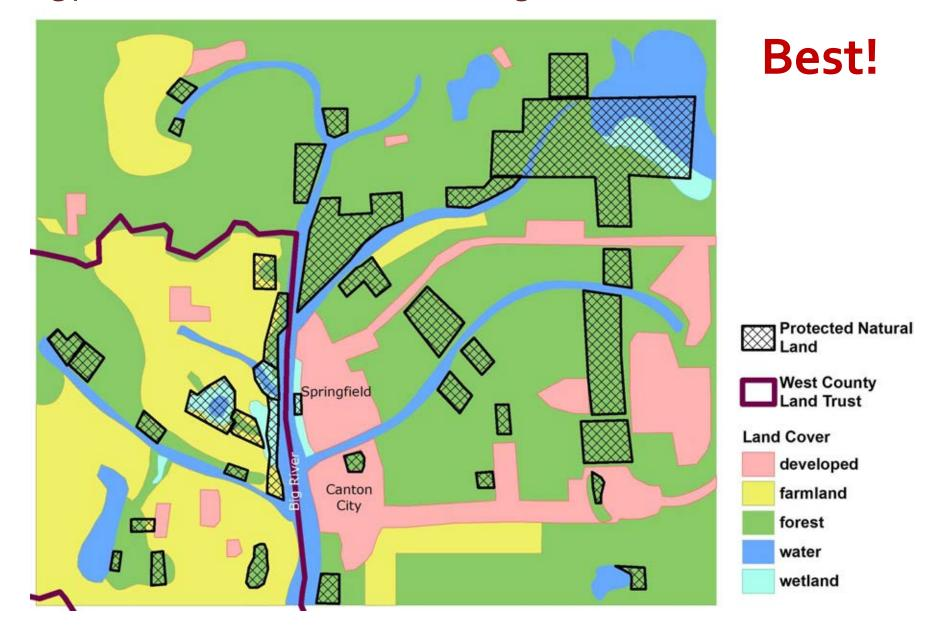


Post-RCP Protection



Local Priorities

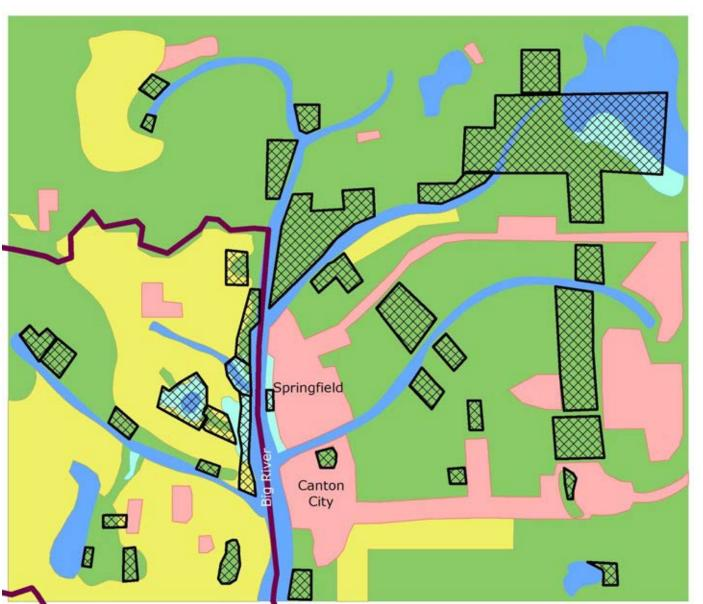
RCP > Synergy Between Land Trust and Regional Scales



Synergy

Best!

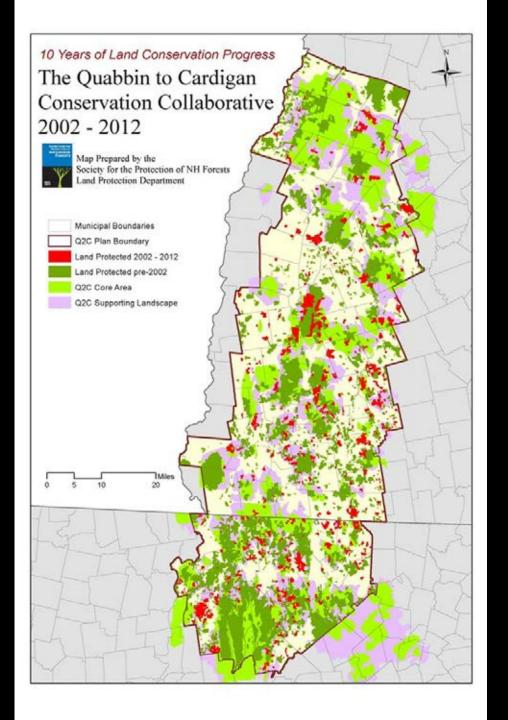
- Real Big Blocks
 - Buffers on Big River
 - North-South Pathways
 - Stepping Stones
 - Good Redundancy
 - Better Grant Proposals
 - Protected Natural Land West County **Land Trust Land Cover** developed farmland forest water wetland

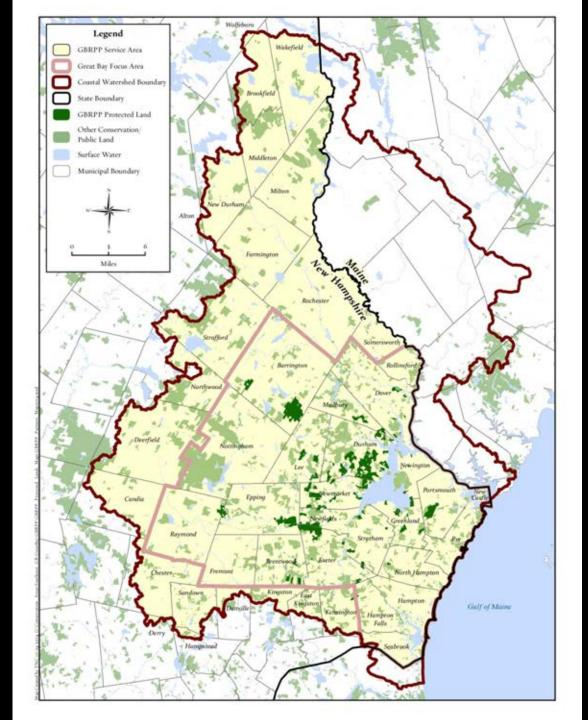



What do RCPs do?











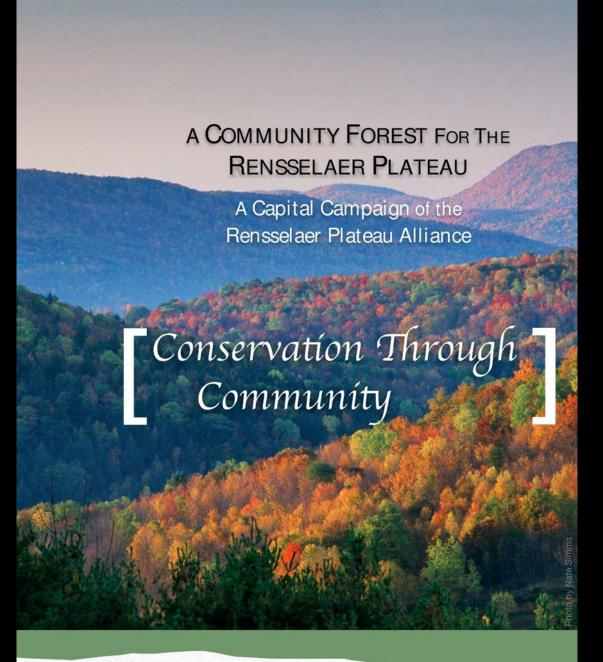




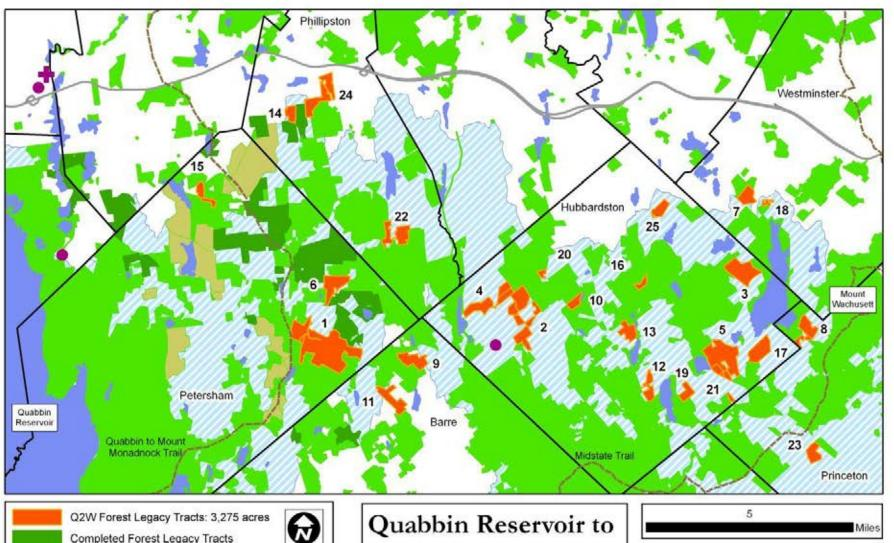
Your Land Your Legacy Estate Planning Event








Rensselaer Plateau Alliance





Quabbin Reservoir to Wachusett Mountain (Q2W) FY13 Forest Legacy Grant Application





- 1 Great Bay Resource Protection Partnership
- 2 North Quabbin Regional Landscape Partnership
- 3 Chateauguay No Town Conservation Project
- 4 Chittenden County Uplands Conservation Project
- 5 Mt. Agamenticus to the Sea Conservation Initiative
- 6 Quabbin to Cardigan Partnership
- 7 River-Link
- 8 Orange County Headwaters Project
- 9 Upland Headwaters Alliance
- 10 Resilient Taunton Watershed Network
- 11 Litchfield Hills Greenprint Collaborative
- 12 High Peaks Initiative
- 13 Friends of the Silvio O. Conte National Fish and Wildlife Refuge
- 14 Rensselaer Plateau Working Forest Initiative
- 15 Thames River Basin Partnership
- 16 Mass-Conn Sustainable Forest Partnership
- 17 Cold Hollow to Canada Forest Link Project
- 18 Fairfield County Regional Conservation Partnership
- 19 Forever Farmland Initiative
- 20 Belknap Range Conservation Coalition
- 21 Newfound Land Conservation Partnership
- 22 Lower CT River and Coastal Region Land Trust Exchange
- 23 West Suburban Conservation Council
- 24 Kennebec Woodland Partnership
- 25 12 Rivers Conservation Initiative
- 26 Taylor Valley Conservation Project
- 27 Staying Connected Initiative
- 28 Quiet Corner Initiative
- 29 Downeast Conservation Network
- 30 Forest Works!
- 31 Salmon Falls Watershed Collaborative
- 32 Sandy Brook Conservation Corridor
- 33 Southern New England Forest Heritage Partnership
- 34 MA-VT Woodlands Partnership
- 35 Berkshire-Taconic Regional Conservation Partnership
- 36 Merrimack Conservation Partnership
- 37 Rhode Island Woodland Partnership
- 38 Maine Mountain Collaborative
- 39 Berkshire Wildlife Linkage Partnership
- 40 Massachusetts Coastal Pine Barrens Partnership
- 41 Hudson to Housatonic Regional Conservation Partnership
- 42 Maine West
- 43 Shutesville Hill Wildlife Corridor Project












North Atlantic Landscape **Conservation Cooperative**



WATERSHED

REGIONAL CONSERVATION PARTNERSHIP PROGRAM LISW-RCPP

USDA ONRCS

U.S. Department of Agriculture

Natural Resources Conservation Service

The Jessie B. Cox Trust













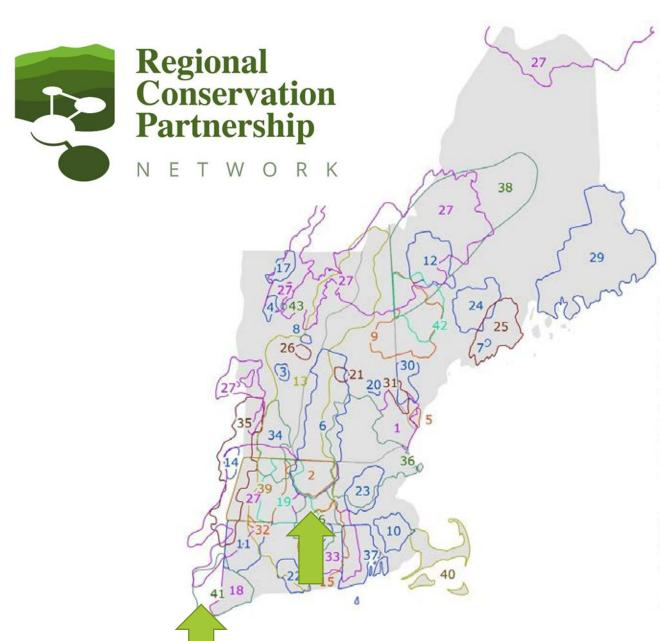






OPEN SPACE INSTITUTE





- 1 Great Bay Resource Protection Partnership
- 2 North Quabbin Regional Landscape Partnership
- 3 Chateauguay No Town Conservation Project
- 4 Chittenden County Uplands Conservation Project
- 5 Mt. Agamenticus to the Sea Conservation Initiative
- 6 Quabbin to Cardigan Partnership
- 7 River-Link
- 8 Orange County Headwaters Project
- 9 Upland Headwaters Alliance
- 10 Resilient Taunton Watershed Network
- 11 Litchfield Hills Greenprint Collaborative
- 12 High Peaks Initiative
- 13 Friends of the Silvio O. Conte National Fish and Wildlife Refuge
- 14 Rensselaer Plateau Working Forest Initiative
- 15 Thames River Basin Partnership
- 16 Mass-Conn Sustainable Forest Partnership
- 17 Cold Hollow to Canada Forest Link Project
- 18 Fairfield County Regional Conservation Partnership
- 19 Forever Farmland Initiative
- 20 Belknap Range Conservation Coalition
- 21 Newfound Land Conservation Partnership
- 22 Lower CT River and Coastal Region Land Trust Exchange
- 23 West Suburban Conservation Council
- 24 Kennebec Woodland Partnership
- 25 12 Rivers Conservation Initiative
- 26 Taylor Valley Conservation Project
- 27 Staying Connected Initiative
- 28 Quiet Corner Initiative
- 29 Downeast Conservation Network
- 30 Forest Works!
- 31 Salmon Falls Watershed Collaborative
- 32 Sandy Brook Conservation Corridor
- 33 Southern New England Forest Heritage Partnership
- 34 MA-VT Woodlands Partnership
- 35 Berkshire-Taconic Regional Conservation Partnership
- 36 Merrimack Conservation Partnership
- 37 Rhode Island Woodland Partnership
- 38 Maine Mountain Collaborative
- 39 Berkshire Wildlife Linkage Partnership
- 40 Massachusetts Coastal Pine Barrens Partnership
- 41 Hudson to Housatonic Regional Conservation Partnership
- 42 Maine West
- 43 Shutesville Hill Wildlife Corridor Project

Governance: Two High-Structure RCPs with a Mix of High and Low Capacity Partners

- Hudson to Housatonic RCP Emerging RCP (est. 2015)
 - Co-Coordinated by staff of an operating foundation and a regional land trust
 - Two state-based program coordinators
 - Steering Committee
 - Working Groups by goal (each has co-chairs and 6-12 members):
 - Land Protection,
 - Municipal Engagement,
 - Landowner Engagement, and
 - Partner Training and Capacity Building
 - 35 other members include another RCP, many land trusts most of them are all volunteer; local municipal commissions, other conservation, environmental groups, and state and county gov.
 - Three in-person All-Partner Meetings/yr.
 - Four Steering Committee meetings; Weekly Co-Coordinator calls/meetings

Governance: Two High-Structure RCPs with a Mix of High and Low Capacity Partners

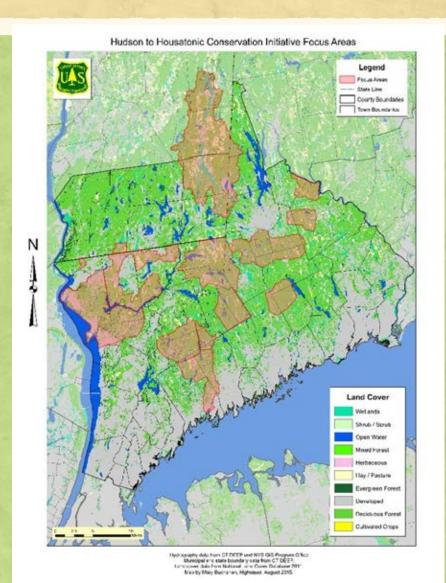
- Mass-Conn Sustainable Forest Partnership Conserving RCP (est. 2007)
 - Coordinator is Executive Director of a regional land trust; Also an Americorps support staff person
 - 7-member Steering Committee
 - 20 other members include
 - Regional and local land trusts,
 - State, regional, and national forest conservation organizations



Information-Sharing

Coordination, Planning and Programs

- Coordination: Highstead and Westchester Land Trust by MOU – each contributes
- Strategic Conservation Planning: Highstead Foundation – Conservation Interns, Harvard Forest, WLT staff, and COGs
- Programs: Grant\$ to Build on Landowner and Municipal connections
 - US Forest Service Landscape Scale Restoration (\$220,000)
 - Foundation funding from Jessie B. Cox Trust/RCP Network (CT) (\$20,000)
 - Foundations new to H2H RCP (\$60,000+)
 - State Funding (NY) (\$40,000)






Conservation Funding and Finance

Stewardship

- Natural Resource Conservation Service: H2H RCP Program 2019 Proposal
 - Pollinator Pathway and Buffers for Beauty

Land Protection

- H2H RCP Priority Project Endorsement Process
- Natural Resource Conservation Service
 - Northern Appalachian Trail Landscape RCP Program 2017 Proposal
- Transaction Cost Fund Shared Donor Campaign
 - Small grants to help advance land protection projects
- Leveraged Municipal Bonding
- Pooled Match Inventory





Mass-Conn Sustainable Forest Partnership

Coordination

 Coordinator – supported by Norcross Wildlife Foundation plus grants and Opacum Land Trust

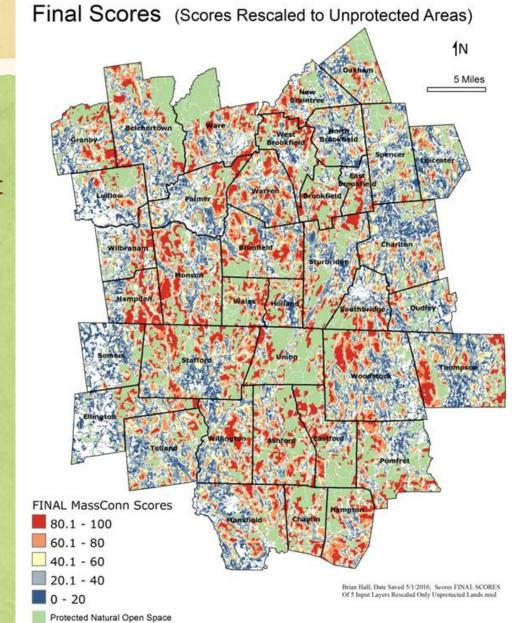
Strategic Conservation Planning

- Regional Strategic Conservation Plan: 'MassConn Mapper'
- Regional and National NGOs- Marketing analysis & Landowner Database

Landowner Outreach Events

- Woods Walks
- Woodland Ambassadors
- Forestry Consultations
- USFS Landscape Scale Restoration Program
- My MassConn Woods

Information-Sharing





Mass-Conn Sustainable Forest Partnership

Conservation Funding and Finance


• Grants Received (2009-2017):

- Regional Plan Association, Peer Exchange Program (\$34,000)
- American Forest Foundation (>\$100,000)
- US Forest Service Landscape Scale Restoration grant to engage landowners in stewardship and conservation (\$50,000)
- USFS Forest Legacy project will protect 1500 acres (>\$2,500,000 +)
- AmeriCorps/MassLIFT conservation coordinator
- Jessie B Cox Trust, Regional Conservation Partnership Innovation grant
 (\$20,000 + Norcross Wildlife Foundation \$10,000) for conservation planning
- Jessie B. Cox Trust RCP Donated Easement Transaction Cost Fund (\$100,000)

Break-out Discussion: Group-up with neighbors by Existing Collaborative or New RCP in a MD sub-region

- Boundaries?
- Shared goal?
- Priority resources?
- Big Opportunity?
- Partners?
- Governance?
- Info-Sharing Activities?
- Funding & Finance?
- Challenges?





Home





140

Share



Wildlands and Woodlands via Facebook

fere's a



comprehensi ve summary conservation funding challenges and opportunities at the federal level with some recommend ations for moving forward in an Op-Ed by Rand Wentworth, the Louis Bacon senior fellow in

Blog



Landscape Scale Program with Small Community Scale Outreach

Posted by Chelsea Farinacci on May 25, 2017 at 4:45pm

In my previous blog post here, I talked about how people can become more interested and involved in conservation if they hear from peers whom they...

Read more...

Comments: 0

Tags:

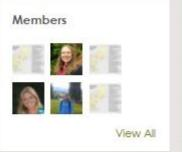


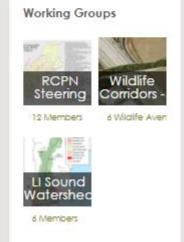
2017 Cox Trust RCP Grant Awards

Posted by Prentice Zinn on May 12, 2017 at 3:30pm

The
Jessi
e B.
Cox
Trust
Regi
onal
Cons
ervat
ion...







RCPNETWORK.ORG

Contact Information

- Bill Labich, Highstead, <u>blabich@Highstead.net</u>
- RCPNetwork.org
- Wildlandsandwoodlands.org/RCPNetwork
- Twitter: @RCP_Network
- LinkedIn Group: Regional Conservation Partnership (RCP) Network