

# Cecil County 2022 Land Preservation, Parks and Recreation Plan

Draft Adopted January 31, 2022

# Acknowledgements

County Executive
Danielle Hornberger

# **Board of Parks and Recreation**

Megan Coleman, Chairman Jennifer Callaghan Bernard Brown, Vice Chairman Brian Morgan Donald Harmer

Amy Sexton, Board of Ed Rep

Office of Planning and Zoning
Stephen J. O'Connor

Office of Information Technology David Black

**Department of Parks and Recreation**Clyde VanDyke, Director
Ella Briones, Business Coordinator

#### **Executive Summary**

#### Introduction

Updated County Land Preservation, Parks and Recreation Plans (LPPRP) are required to be submitted to the State of Maryland every five years, effective July 1, 2011. This 2022 round of LPPRPs is intended to provide a common benchmark to assist the State's evaluation of each county's land preservation and recreation programs and thereby ensure good return on public investment. The LPPRPs support the State's planning visions and qualify local governments for State Program Open Space (POS) funds and other programs related to the plan's objectives for three land resource elements:

- Recreation and Parks
   Agricultural land preservation
   Natural resource conservation
- The LPPRP also serves as a guide for County park acquisition and land preservation projects.

The LPPRP was prepared by the Cecil County Department of Parks and Recreation, Office of Information Technology, and Office of Planning and Zoning. Information provided by the towns of Cecilton, Chesapeake City, Charlestown, Elkton, North East, Perryville, Port Deposit and Rising Sun was also used to prepare the plan.

#### Cecil County

Cecil County is located at the north end of the Chesapeake Bay. The County's 350 square mile (223,000 acres) land area is shaped by several peninsulas formed by the North East, Elk, Bohemia, and Sassafras Rivers. Major north/south access is via I-95, US 40 and US 1 on the western shore and MD 213 on the eastern shore. In 2010, the most recent year for which County wide physical land use data is available, an estimated 170,876 acres (76.6% percent of the County's total land area) was considered resource lands by the Maryland Department of Planning. Agricultural uses accounted for 85,625 acres (38 percent of total land cover), forest uses accounted for 81,325 acres (36%), wetlands accounted for 2,972 acres (1%), and extractive/barren land uses accounted for 955 acres (0.4%).

Per July 2014 population projections prepared by the Maryland Department of Planning, Cecil County's population is estimated at 103,600 persons, a 2.5% increase over the 2010 population of 101,108 persons enumerated by the US Census Bureau. The County's 2040 population is projected to be 139,650 persons, a 38 percent increase over the 2010 population. In 2010, the US Census Bureau found that 71,779 persons (71%) of county residents lived in unincorporated areas and 29,329 persons (29%) lived in the eight incorporated towns.

#### Demographic Breakdown\*

Cecil County, MD Gender Breakdown				
Gender	Number	Percent	National Avg	
Female	51,413	50%	50.8	
Male	51,190	50%	49.2	
Total Population	102,603		323,128,000	

# Cecil County, MD Age Breakdown

Age Group	Number	Percent	National Avg
Under 5 Years	5,533	5.4%	6.1
5 to 9 Years	7,109	6.9%	6.3
10 to 14 Years	6,678	6.5%	6.4
15 to 19 Years	6,366	6.2%	6.7
20 to 24 Years	6,395	6.2%	6.9
25 to 34 Years	13,064	12.7%	13.7
35 to 44 Years	12,660	12.3%	12.6
45 to 54 Years	14,614	14.2%	13.2
55 to 59 Years	8,275	8.1%	6.7
60 to 64 Years	6,928	6.8%	6.1
65 to 74 Years	9,473	9.2%	8.9
75 to 84 Years	3,536	3.4%	4.4
85 Years and Over	1,972	1.9%	1.9

Age Statistics	Number	Percent	National Avg
18 Years and over	78,943	76.9%	77.2
Female	40,139	50.8%	51.3
Male	38,804	49.2%	48.7
21 Years and over	76,027	74.1%	73.1
62 Years and over	19,020	18.5%	18.8
65 Years and over	14,981	14.6%	15.2
Female	7,863	52.5%	55.8
Male	7,118	47.5%	44.2
Median Age (years)	40	0.0%	0.0

Cecil County, MD Race Breakdown			
Race	Number	Percent	National Avg
One Race	100,326	97.8%	96.8
White	89,580	87.3%	72.6
Black or African American	7,411	7.2%	12.7
American Indian and Alaska Native	0	0.0%	0.8
Asian	1,512	1.5%	5.4
Asian Indian		1.2	
Chinese		1.3	
Filipino		0.9	
Japanese		0.2	
Korean		0.4	
Vietnamese		0.6	
Other Asian		0.8	
Native Hawaiian and Other Pacific Islander	34	0.0%	0.2
Native Hawaiian		0.1	
Guamanian or Chamorro		0.0	
Samoan		0.0	
Other Pacific Islander		0.1	
Some Other Race	1,789	1.7%	5.1
Two or More Races	2,277	2.2%	3.2

# Cecil County, MD Educational Attainment

Education Level	Number	Percent	National Avg
Less than 9th grade	1,716	2.4%	5.4
9th to 12th grade, no diploma	6,292	8.9%	7.2
High school graduate (includes equivalent)	25,122	35.6%	27.2
Some college, no degree	16,035	22.7%	20.6
Associate's Degree	4,470	6.3%	8.4
Bachelor's Degree	10,125	14.4%	19.3
Graduate or professional degree	6,762	9.6%	11.9

Education Summary	Number	Percent	National Avg
< High School Graduate	8,008	11.3%	12.6
High School Graduate or Higher	62,514	88.6%	87.4
Bachelor's Degree or Higher	16,887	24.0%	31.2

#### Cecil County, MD Household Income

Household Income	Number	Percent	National Avg
Less than \$10,000	1,583	4.2%	6.7
\$10,000 to \$14,999	233	0.6%	4.8
\$15,000 to \$24,999	2,906	7.8%	9.7
\$25,000 to \$34,999	3,028	8.1%	9.5
\$35,000 to \$49,999	5,061	13.6%	13.0
\$50,000 to \$74,999	6,054	16.2%	17.7
\$75,000 to \$99,999	5,481	14.7%	12.3
\$100,000 to \$149,000	7,414	19.9%	14.0
\$150,000 to \$199,999	3,445	9.2%	5.8
\$200,000 or more	2,091	5.6%	6.4
Median household income	74,221		57,617
Per capita income	33,412		31,128

<sup>\*</sup>http://www.homefacts.com/demographics/Maryland/Cecil-County.html

#### Comprehensive Plan

The County Comprehensive Plan, adopted April 13, 2010, divides the county into eleven land use districts as the framework for directing growth and development, infrastructure investment, and community enhancements. Under the plan, future growth is directed primarily to the employment mixed use area, residential mixed use area, low density growth area, medium density growth area, medium high density growth area, high density growth area, employment area, and incorporated towns, most of which are located in or near the I-95/US 40 corridor. The Plan seeks to protect rural character by designating Rural Conservation Districts (RCD) north of the Chesapeake and Delaware Canal and on much of the Elk Neck peninsula, and a Resource Protection District (RPD) south of the Chesapeake and Delaware Canal. No text amendments have been approved since the Comprehensive Plan was adopted on April 13, 2010.

#### Recreation and Parks

The County used its GIS data bank to update its inventory of recreation and open space land and facilities. The County, together with its municipalities and Board of Education, provides approximately 1,600 acres of public park, recreation, and open space land. This acreage includes 17 community parks, 14 mini-parks, eight sports complexes, 7 special use areas and 8 undeveloped parks.

Of the land found in the County, defined as recreation open space, approximately 14,500 acres are state natural resource lands, which includes (amongst others) the Fair Hill Natural Resources Management Area, the Elk Neck State Park, and the Elk Neck State Forest. Federal land in the County totals a little over 2,800 acres. These federal lands include managed hunting areas and dredge disposal sites also used as wildlife management areas.

A Park Equity analysis was created and shows the demand for recreation land by sub-areas of the County. The need for Parks and Recreation opportunities are based on distance to a County park, population, age, and income. It should be noted that the Park Equity data used did not include the Phase I development of Calvert Regional Park. Therefore, the current deficiency shown in the North East, Rising Sun, and

northern Elkton service areas are met by this resource. Thus, leaving the highest demand south of the Route 40 corridor in the southern Elkton and Bohemia Manor service areas.

Current primary deficits are:

- Synthetic Turf Fields
- Paved Trails
- Aquatic Features

The LPPRP sets out the County's Parks and Recreation priorities for meeting its land acquisition, facility development and rehabilitation needs through 2027. The overall program would cost approximately \$1,035,000 for facility development projects. There are no new land acquisitions planned. Highlights of the program are:

- The installation of pickleball courts and sensory playground equipment at the Calvert Regional Park.
- A supplemental indoor multi-use structure at the Cecil Arena.
- The replacement of the athletic floor at the Cecil Arena.

The 2012 LPPRP recommended the County begin development of a Regional Park facility to better serve citizen needs. This step was conceived in 2015 with Phase 1 development of Calvert Regional Park with Phase 2 being completed in 2018 and Phase 3 in 2021. Since 2017 LPPRP, the Cecil County has added 3 synthetic turf fields, acquired 126 acres of open space south of the Route 40 corridor, expanded sports tourism, and completed two 18-hole disc golf courses.

#### Agricultural Preservation

Most of the County's agricultural lands are in two broad areas: one north of the I-95 corridor, running east-west across the width of the County, and the other south of the Chesapeake and Delaware canal. As mentioned previously, in 2010, the most recent year for which County wide physical land use data is available, an estimated 170,876 acres (76.6% percent of the County's total land area) was considered resource lands by the Maryland Department of Planning. Agricultural uses accounted for 85,625 acres (38 percent of total land cover).

The preservation of open spaces, rural character and agricultural activities is a recurring theme of the Cecil County Comprehensive Plan. Several of the Plan's goals specifically address agricultural land preservation. In 2000 Cecil County adopted farmland preservation goals of 30,000 acres in the Comprehensive Plan's Resource Protection District, and 25,000 acres in the Rural Conservation District by the year 2025. This goal was re-emphasized in Section 7.3.2 of the current, 2010 Comprehensive Plan. The State has designated two rural legacy areas (RLA) in the County, the Sassafras RLA in the RPD and the Fair Hill RLA in the RCD. 12,305 acres of the 30,986 acre Fair Hill RLA has been protected (39.7%) and 4,424 acres of the 8,233 acre Sassafras RLA (53.7%) has been protected.

The primary easement acquisition mechanisms operating in the County are the Maryland Agricultural Land Preservation Foundation (MALPF), land trusts (mainly the Maryland Environmental Trust and the Cecil Land Trust) and the Rural Legacy Program. As of March 2016, 26,383 acres were under easement in Cecil County. In addition to the easements, there are approximately 4,122 acres in agricultural districts on which development rights have not been sold. Between 2012 and 2016 approximately \$10.6 million from different sources (including MALPF and others) was spent to acquire easements on 2,036 acres in Cecil County. Thus, the average price of development rights sold in the County between 2012 and 2016 was \$5,206 per acre.

Cecil County's preservation strategy contains many of the elements to be effective in securing a land base for the agricultural industry and, in doing so, protect the agricultural heritage and rural character of the

County. However, implementation of the strategy is ongoing, and reaching the County's preservation goals shall require effort on the part of multiple parties.

With no dedicated funding stream for easement acquisition on the County level, current state funding levels will be insufficient to meet County goals. With 47,761 acres of total protected lands (including both easements and fee simple acquisitions), protection of at least 7,239 acres of additional land will be required if the County is to meet its 55,000 acre goal. At the 2011-2015 average easement price of \$5,206 per acre, preserving 7,239 additional acres shall require over \$37.5 million dollars. Lacking a significant change in funding philosophy, achieving the 55,000 acre goal is highly unlikely. Quite simply, although there remains significant interest in selling easements, lack of funds will make the next few years critical for agricultural land preservation.

The County's key land use management tools for agricultural land preservation are the NAR and SAR zoning districts. With residential density permitted in these districts at one dwelling unit per ten acres (NAR) and one dwelling unit per twenty acres (SAR), these districts proved effective in supporting agricultural land preservation from 2011-2015. During this time frame, only 84 lots received final major subdivision plat approval and were recorded in the NAR zone. Even better, only two lots received final major subdivision plat approval and were recorded in the SAR zone.

Cecil County's program development strategy for agricultural land preservation includes:

- 1. Continue implementing a Transfer of Developments Rights (TDR) Program.
- 2. Provide attractive development opportunities in designated growth areas.
- 3. Increase State funding for the MALPF program (STATE ACTION).
- 4. Continue implementing a County Purchase of Development Rights (PDR) program.
- 5. Consider providing local incentives for donated easements.
- 6. Ramp up the pace of easement acquisitions.
- 7. Monitor permitted rural residential development densities to ensure congruence with agricultural land preservation goals.
- 8. Increase business development assistance, marketing capacity, and access to financing and capital for resource-based industries. **STATE and COUNTY ACTION.**

#### Natural Resources Conservation

Three of the Comprehensive Plan's eleven land use districts particularly emphasize land conservation and resource protection; the rural conservation district, the resource protection district, and the mineral extraction district. In addition, through the Chesapeake Bay Critical Area Program, the County limits growth in over 29,200 acres of sensitive Critical Area lands. Greenways are incorporated into the Comprehensive Plan, specifically in Sections 2.5.1, 3.6.5, 5.4, and 7.2.2.

Over 18,000 acres of the County's recreation and open space inventory are federal, state, county and locally owned natural resource lands. The County's designated conservation areas together with agricultural preservation easement areas form a good basis for the County's natural resource conservation efforts. Combined, these areas account for approximately 21% of the County's land area (47,761 acres).

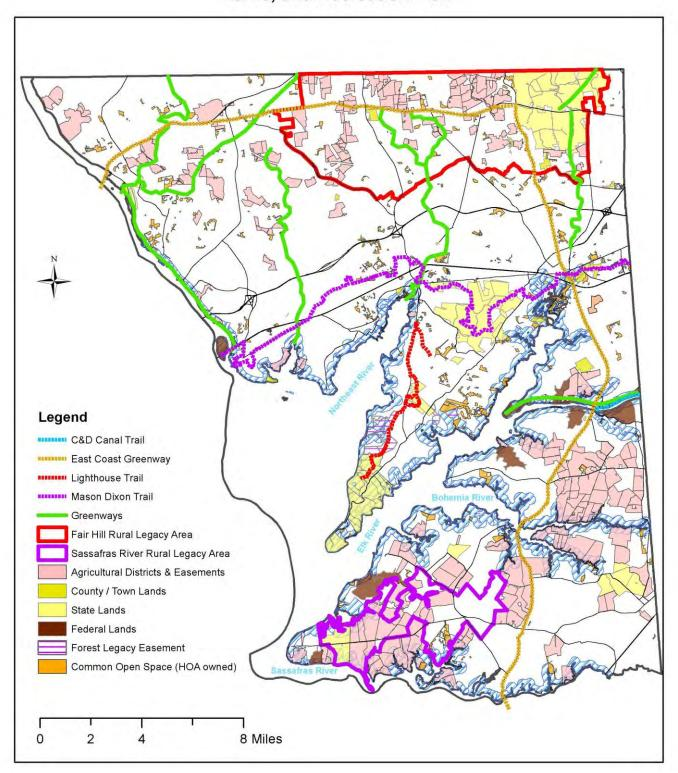
The Comprehensive Plan adopted on April 13, 2010 strengthened and formalized County policy for concentrating development in designated growth areas and encouraging land conservation in rural areas. Cecil County's program development strategy for natural resources land preservation is:

- 1. Continue implementing the objectives of Chapter 7 ("Sensitive Areas") of the Comprehensive Plan.
- 2. Strive to perform the actions, and complete the visions, listed in Section 7.4 of the Comprehensive Plan,
- 3. Incorporate small area and watershed-based planning into the County's comprehensive planning program. **STATE and COUNTY ACTION.**
- 4. Adopt a broad, countywide approach to natural resource conservation, connecting the County's existing protected areas into a broader, interconnected framework of protected lands (see Figure ES-1).

- 5. Fully fund and equip the County's geographic information system (GIS) efforts to support and facilitate both small area and watershed-based planning.
- 6. Improve the coordination of development review for rare, threatened and endangered species (RTES) with the Department of Natural Resources.
- 7. Complete protection of the County's two rural legacy areas Sassafras and Fair Hill **STATE and COUNTY ACTION.**
- 8. Increase state funding for natural resource conservation STATE ACTION.
- 9. Continue to support land trusts.
- 10. Develop measurable objectives to assess natural resource conservation implementation. **STATE and County Action.**
- 11. Integrate greenways and the State's Green Infrastructure concepts more comprehensively into the County's planning and development review processes.
- 12. Encourage continuation of a coordinated and proactive partnership among the State, County, and municipalities to attract tourists.

Figure ES-1 is the synthesis map from Chapter VI that brings together the three key figures from the recreation, agricultural land, and natural resource conservation chapters. The blue cross hatched area represents the extent of the Chesapeake Bay Critical Area.

Figure ES-1
Synthesis
Cecil County Land Preservation,
Parks, and Recreation Plan



The following elements stand out on Figure ES-1.

- 1. The extensive amount of protected land in large blocks south of the C&D Canal and on the Elk Neck Peninsula. These blocks form a very strong foundation, and future efforts should build upon them.
- 2. The somewhat scattered pattern of protected lands in the rural conservation district north of I-95 to the west of the Fair Hill Rural Legacy Area. While a good number of preserved land exists outside of the rural legacy area in the RCD, the protected lands are scattered throughout. Major efforts will be needed to preserve significant blocks of land in this area, especially given the smaller sizes of individual parcels in this area and the fragmented nature of the existing protected land base.
- 3. The relatively minor contribution of county and town park land to overall land preservation except in the immediate vicinity of Elkton. While recreation land can and should support broader land preservation efforts, its contribution will likely remain small.
- 4. The Critical Area (29,200 total acres), encompasses over 12 percent of the County and is particularly extensive south of Elkton, adding additional protection to the rural conservation and resource protection districts.
- 5. The potential to interconnect the large blocks of agricultural and natural resource lands via natural corridors (green infrastructure) and the greenways designated in the County's Comprehensive Plan. While these connections look feasible on the map, actually creating these interconnections on the ground will take considerable effort.
- 6. The potential to create an extensive on-road and off-road recreational trail system serving much of the County and connecting many of the County's large blocks of protected lands. This system has the potential to be a major asset to the County, but again will take a significant effort to make real on the ground.

Cecil County is at an important crossroads:

- While Cecil County's population growth between 2000 and 2010 was significant (17.6%), its estimated population growth between 2010 and 2014 has slowed considerably (2.5%). While growth rates and subdivision pressures are low, farmland protection efforts should increase, buying acreage at lower prices per acre than are possible during times when growth rates and subdivision pressures are high.
- The next few years will be critical to the farmland protection effort if Cecil County is to achieve its farmland protection goal of 55,000 acres. At least 7,239 acres of protected lands will be required over the next eight years if the County is to meet its 55,000 acre goal by the year 2025.
- The County's past model for recreation provision will likely not provide an adequate level of recreation service for the County's population.
- Through the Comprehensive Plan the County has agreed conceptually to pursue watershed plans, groundwater protection, and greenways. While there is significant grassroots interest in the County in watershed planning and protection and in natural resource conservation initiatives, the County has yet to define in detail the direction it will take on natural resource conservation.

By pursuing the program development strategies set forth in this LPPRP, Cecil County will be able to continue to meet both its and the State's goals for recreation, agricultural land preservation, and natural resource conservation.

# **Contents**

EXI	ECUTIVE SUMMARY	ES-1
CH	APTER I INTRODUCTION	I-1
A.	Purposes of the Plan.	I-1
В.	Local Agency Preparation of the Plan	
C.	The Plan's Relationship to the Comprehensive Planning Process	
CH	APTER II RECREATION, PARKS, AND OPEN SPACE	
Intr	oduction	II-1
A.	Recreation and Parks Programs	
В.	Needs Analysis and County Priorities for Lands, Facilities, and Rehabilitation	
C.	Park Equity Analysis	
D.	Park Proximity Analysis	
E.	County Priorities	
F.	Land Acquisition Goal	
G.	Public Participation	
H.	Summation.	
CH	APTER III FRAMEWORK	III-1
A.	Physical Characteristics	III-1
В.	Demographic Characteristics	
C.	Comprehensive Plan Framework	
CH	APTER IV AGRICULTURAL LAND PRESERVATION	IV-1
Intr	oduction	IV-1
A.	Goals	
В.	Current Implementation Program	IV-8
C.	Evaluation of Agricultural Land Preservation Program/Policy Implementation	
D.	Program Development Strategy	IV-17
CH	APTER V – NATURAL RESOURCES CONSERVATION	V-1
Intr	oduction	V-1
A.	Goals for Natural Resource Land Conservation	
В.	County Implementation Program for Natural Resource Land Conservation	
C.	Evaluation of the Natural Resource Land Conservation Program	
D.	Program Development Strategy For Natural Resource Conservation	
API	PENDIX	
A.	Cecil County State Goals Park Equity Analysis	
В.	Cecil County State Goals Park Proximity Analysis	
C.	Cecil County Survey Results	
D.	Cecil County Park Inventory	
E.	Cecil County Municipal Data	
F.	Protected Lands	

#### CHAPTER I INTRODUCTION

This chapter describes the purpose and context for preparing the 2022 Land Preservation, Parks and Recreation Plan (LPPRP), its objectives and legal framework.

#### A. Purposes of the Plan

Updated County Land Preservation, Parks and Recreation Plans (LPPRP) are required to be submitted to the State of Maryland every five years, effective July 1, 2011<sup>1</sup>. The Maryland Department of Natural Resources will develop a statewide plan incorporating all county plans within one year after county plans are due. That plan will provide the framework for the State to implement an integrated and coordinated approach to the provision of recreational lands and facilities, including the protection of natural resources and agriculture.

This 2022 round of LPPRPs is intended to provide a common benchmark to assist the State's evaluation of each county's land preservation and recreation programs and thereby ensure good return on public investment. The LPPRPs support the State's seven land use planning visions contained in the 1992 Economic Growth, Resource Protection and Planning Act and an eighth vision added in 2000. In addition, LPPRP's qualify local governments for State Program Open Space (POS)<sup>1</sup> grants and other programs related to the plan's objectives for three land resource elements:

- Recreation and Parks,
- Agricultural land preservation, and
- Natural resource conservation.

To achieve this purpose, this LPPRP planning process:

- Evaluates State and County land preservation goals and objectives for the three land resource elements and identifies where they are the same, complementary, or different;
- Evaluates the ability of implementation, programs and funding sources to achieve goals and objectives for each element;
- Recommends changes to policies, plans and funding strategies to better implement goals and leverage return on public investment in the three land preservation elements;
- Identifies the needs and priorities of current and future County residents for recreation; and
- Ensures that public investment in land preservation and recreation supports the County's Comprehensive Plan, State planning policy, and State and local programs that influence land use and development.

The 2022 LPPRP for Cecil County was prepared in accordance with guidelines developed by the Maryland Departments of Planning and Natural Resources. The LPPRP examines progress since adoption of the 2017 Cecil County Land Preservation and Recreation Plan (LPPRP) and sets overall policy to guide decision making over the 2022 to 2027 period. The 2022 LPPRP replaces the 2017 LPPRP.

Program Open Space: § 5-905 of the Natural Resources Article, Maryland Annotated Code.

#### **B.** Local Agency Preparation of the Plan

Cecil County Government is responsible for the preparation of the LPPRP. The effort was led by the Cecil County Department of Parks and Recreation and the Office of Planning and Zoning. In addition, the following agencies and organizations contributed to preparation of the plan:

- Cecil County Board of Parks and Recreation provided input related to recreation elements and programs;
- Cecil County Agricultural Land Preservation Advisory Board provided input related to issues concerning agricultural preservation;
- The Towns of Cecilton, Charlestown, Chesapeake City, Elkton, North East, Perryville, Port Deposit, and Rising Sun provided input primarily related to recreational facilities and needs.

## C. The Plan's Relationship to the Comprehensive Planning Process

The LPPRP is one of a series of companion plans, regulations, and guidance documents that together form Cecil County's planning program. Chief among these documents is the Cecil County Comprehensive Plan which guides land use management policies and decisions. The current Comprehensive Plan was adopted on April 13, 2010.

This LPPRP has been prepared to be consistent with County policies, goals and objectives, including potential amendments to the existing Comprehensive Plan.

#### CHAPTER II - RECREATION, PARKS, AND OPEN SPACE

#### Introduction

Understanding that the 2022 LPPRP will cover a five-year time span, Cecil County's plan may seem small in scope. Since the 2017 plan, Cecil County has completed Phase III construction of Calvert Regional Park, purchased 148 +/- acres of additional open space, began development of Brantwood Regional Park and provided three County High Schools with synthetic turf fields. Project focus over the next five years will consists of the inclusion of 2 additional synthetic turf fields, park pavilion installs and rehabs, playground installations, pickle ball court installations, basketball court improvements, DMP reclamations, river dredging's, construction of a community ice rink, construction of an indoor multi use facility, park restroom facility installations, and potential land acquisitions.

Cecil County is abundant in natural resources, i.e., open space, resource lands, parks, water access points, trails, and more. These resources are owned by the County, Municipalities, State and Federal Governments. Covering a land mass of over 18,398 acres, these lands afford a variety of recreation opportunities for residents and generate millions of dollars in tourism revenues.

Cecil County houses 689 acres of land in its open space inventory. Of that acreage, 190 is currently undeveloped land. With the remaining balance, the County has 2 Regional Park (Calvert/Brantwood), 5 Community Parks, 2 Sports Complexes, and 3 Boat Launches. These parks provide both active and passive recreation. County owned parks contain 6.5 miles of paved trails, 7 baseball/softball fields, 4 tennis courts, 30 multi-purpose fields, 9 playgrounds, 5 outdoor basketball courts, 9 pavilions, and 1 curatorship. Indoor facilities include the Community Center and the Cecil Arena. While the Community Center is reserved for local social events and recreation programming, the Cecil Arena hosts indoor sports leagues and activities for youth and adult populations.

Since the 2017 data was released, the County has taken aggressive steps to increase its inventory of offerings by dedicating over \$3 million in local Open Space funding to acquire, develop and rehabilitate county parks. In 2021, Phase III of Calvert Regional Park was completed. This facility affords residents new multi-purpose fields, paved walking trails, playgrounds and environmentally sensitive areas used for academic and educational purposes. This resource also provides space to conduct Sports Tourism events, thus generating revenue into the local economy. With the acquisition of Brantwood Regional Park, residents south of the Route 40 corridor have access to trails, playgrounds, and an 18-hole disc golf course.

Data reflects county parks entertain more than 500,000 visitors per year. Calvert Regional Park leads the way with approximately 250,000 visitors annually. Although a mechanism has not been established to define unique from repeat users it can be assumed that 25 + /- percent are one-time visitors.

Moving forward, funding will need to exceed current levels, new revenue sources will need to be created, and new private/public partnerships will need to be established.

# A. RECREATION AND PARKS PROGRAM

#### 1. Goals

This section discusses interrelationships between the County Comprehensive Plan and State goals for recreation and parks.

a. State Goals

The State's goals for recreation, parks, and open space are:

- 1. Make a variety of quality recreational environments and opportunities readily available to all citizens, and thereby contribute to their physical and mental well-being.
- 2. Recognize and strategically use parks and recreation facilities as amenities to make communities, counties, and the State more desirable places to live, work and visit.
- 3. Use State investment in parks, recreation and open space to complement and mutually support the broader goals and objectives of local comprehensive master plans.
- 4. To the greatest degree feasible, ensure that recreational land and facilities for local populations are conveniently located relative to population centers, are accessible without reliance on the automobile, and help protect natural open spaces and resources.
- 5. Complement infrastructure and other public investments in neighborhood and community parks and facilities.
- 6. Continue to protect recreational open space and resource lands at a rate that equals or exceeds the rate that land is developed at a statewide level.

#### b. County Goals

The 2010 Comprehensive Plan has a single goal directly pertaining to Recreation and Parks:

"Acquire park land and develop recreation facilities for all major user groups."

More specific goals were set forth in the 2017 LPPRP. These goals remain valid in 2022 and are incorporated as goals into this LPPRP. The County goals that follow, like State Goals 1 and 4, seek to provide adequate amounts of park land and recreation facilities located convenient to residents. However, at a more local level, the County's goals place emphasis on efficient management and delivery of park and recreation services and programs (Goals 1, 2, 5 and 6) that are similar to, or complement State Goals 1 and 5.

- 1. Create a leadership role for the County in the overall organization of recreation in Cecil County
- 2. Improve methods by which information about recreation programs is gathered and disseminated in Cecil County.
- 3. Provide adequate amounts of recreation land/open space to serve residents throughout the County.
- 4. Develop additional recreation facilities to meet specific demands.
- 5. Improve the countywide coordination and provision of recreational programming.
- 6. Provide an adequate level of recreation services while keeping the cost to government as low as possible.

The 2017 LPPRP identified the following policies to guide future land acquisitions, and these policies are also incorporated into this 2022 LPPRP:

- Ensure maximum use of existing facilities including school sites and existing recreation land.
- Add onto existing sites wherever possible.
- Locate new recreation facilities convenient to towns and the county's designated development district when plausible.

- Continue to meet existing unmet demand in suburban and rural areas provided this does not contribute to sprawl development.
- Enhance partnership with the Board of Education in incorporating joint uses of school sites and facilities, especially when renovating schools or building new facilities.
- Develop a partnership with community organizations to better utilize existing facilities for all populations.

These policies support the County's goals and place emphasis on efficient management and joint utilization of park and recreation facilities. The policies support and are consistent with State Goals 2, 4, and 5 that emphasize facilities as community amenities; providing facilities close to population centers; and as facilities that complement other infrastructure and public investment.

#### Goals accomplished since the 2017 LPPRP include:

- Completion of Phase III of Calvert Regional Park.
- Completion of Synthetic Turf fields at 3 County High Schools.
- Expanded Sports Tourism facilities.
- Acquired 126 additional acres of open space in the Southern part of the County.
- Constructed 2 18-hole disc golf courses.

#### 2. Implementing Programs and Procedures

#### a. Organization and planning procedures

The Cecil County Code requires that the County Executive appoint a Board of Parks and Recreation. The Board comprises eight-members, including one ex-officio County Council member. The Board is authorized in the Code to develop and provide "a comprehensive program of public recreation in schools, parks, or other lands or buildings, either publicly or privately owned" § 16-11.

The Board's primary function is to assist staff with implementing policies and procedures, CIP development, and grass roots advocacy. The County Executive retains approval authority for plans and funding recommended by the Board.

The Director of Parks and Recreation is also established in the County Code. Currently the Department of Parks and Recreation is comprised of a Director, 2 Chiefs, 12 other supporting staff, and approximately 50 seasonal employees and volunteers.

The following procedures have been established to manage the recreation and parks program and provide for public involvement:

- The Department of Parks and Recreation and Board of Parks and Recreation generally meet monthly.
  Meetings are public and are primarily devoted to reviewing County projects and program goals, needs
  and accomplishments. The Board will also discuss policy and implementation progress, funding for the
  Department of Parks and Recreation, and other departmental issues.
- The Director provides quarterly department reports to the Board of Parks and Recreation and the County Executive.
- Information about recreation programs in Cecil County is collected and distributed by five main conduits: Cecil County Parks and Recreation social media (such as the County Website and Department Facebook page), Cecil County Public Schools, the Cecil County Library, and Cecil County newspapers.
- The 2005 LPPRP recognized Cecil County's lack of a centralized park and recreation planning and programming structure and recommended that the County take more of a leadership role. Thus, in

2006, Cecil County Government established the first Department of Parks and Recreation. The department currently organizes over 200 programs to Cecil County residents throughout the year while managing 689 acres of open space. The department continues to work closely with private, non-profit organizations such as Friends of Cecil County Parks and Recreation, Cecil Soccer, Cecil County Jr League Football, Little League, Cecil County Public Schools, Cecil County Public Library, etc.

#### b. Funding

#### Operating Funds

The County's FY 2022 operating budget for the Department of Parks and Recreation is approximately \$1,496,752 derived from the County's general fund. The Department of Parks and Recreation produces significant revenue from program user fees, facility rental fees, sports tourism, and the County's three public boat launch ramps. Fee revenues are returned to the general fund, however department programs are monetarily self-sustaining.

Capital Funds

Summary of Cecil County's Program Open Space Local Share Apportionments from 2011 to 2022

Fiscal Year	Total POS Funds	Acquisition Amount	Development Amount
2022	748,577	187,144	561,433
2021	613,398	153,350	460,048
2020	672,244	168,061	504,183
2019	727,572	181,893	545,679
2018	506,326	253,163	253,163
2017	295,128	147,564	147,564
2016	298,700	149,350	149,350
2015	275,420	137,710	137,710
2014	374,420	187,210	187,210
2013	283,838	141,919	141,919
2012	99,000	49,500	49,500
2011	173,000	86,500	86,500
Total	5,067,623	1,843,364	3,224,259

The majority of park acquisition, and facility development and rehabilitation funding comes from the State's Program Open Space (POS) program. The FY 2022 POS allocation for Cecil County is \$748,577. The County holds these POS funds in a capital account along with any general funds appropriated to cover the County's share of development costs for specific POS funded projects it is managing. As of July, 2021, this fund contains approximately \$1,557,555, \$508,555 in acquisition funding and \$1,049,000 in development funding.

Since 2017, POS allocations have totaled approximately \$3,563,246 (for acquisition and development). All of these funds remained with the County to further develop county facilities (first Regional Park), to meet present and future demands. The 8 municipalities have relied heavily on other sources of funding such as Community Parks and Playgrounds to meet their localized needs.

As of July 2021, the County had only 4 POS funded project proposed, the implementation of synthetic turf fields at the 2 remaining high schools, the inclusion of sensory playgrounds, and development of pickle ball courts.

#### c. Planning

The County Comprehensive Plan provides little guidance for Parks and Recreation planning other than its stated goal to "acquire park land and develop recreation facilities for all major user groups." In a countywide context, however, the Comprehensive Plan provides the broad policy framework in which all public investment decisions are made.

Since 2006, Recreation planning has been traditionally centralized and is conducted through the Departments Director and staff. The LPPRP is an important document in setting long-term planning objectives so projects can be viewed for consistency with its recommendations.

#### d. Programs and Benefits

Cecil County Parks and Recreation provides county residents with both passive and active recreation opportunities year-round. As of 2020, census data shows that Cecil County's population is approximately 103,725. Other than a few private sector entities, (YMCA, etc.), the aforementioned lands and facilities enhance the quality of life for Cecil County residents in the following categories: social, economic, educational, environmental, and health/wellness.

In a County as diverse as Cecil, facilities, programs, and open space are detrimental to combating not only local, but nationwide epidemics such as drug abuse, alcohol abuse, obesity, crime, heart disease, teen pregnancy, and physical inactivity. As of 2021, Cecil County ranked in the top 10 in the State of Maryland in all the above categories, per <a href="www.countyhealthrankings.org">www.countyhealthrankings.org</a>. As with the entire state, Cecil County continues to suffer from a growing opioid epidemic. The data shows small increases over the last ten years and ranks Cecil County as one of the least healthy counties in the state. The primary demographic served by the Parks and Recreation Department consists of those in the 2- to 60-year-old range. Programs are offered to adult and senior populations, but not on the same scale. The Department of Community Services provides activities for the aging population through the 55+ Healthy Lifestyles Fitness Center and the Elkton Center which offers seniors (over 60 years of age) a hot, nutritious lunch, social and recreation activities, trips, educational presentations, exercise classes, arts and crafts instruction, preventive health education and health screening sessions.

With the County's increased funding in Parks and Open Space, there is an anticipated level of return expected on the investment. A heightened sense of community pride, health/wellness, social and public connectivity, job creation, environmental awareness, economic growth, sports tourism, and program based fees, are just a few of the benefits afforded by Parks and Recreation resources.


Over 200 types of youth, adult and family programs are offered throughout the year. Programming varies by season and social media conduits detailing specifics of upcoming activities are updated daily, and scholarship opportunities are available for all programs. Pages II-6 through II-9 list the types of programs held in the Spring/Summer and Fall/Winter. While this is not a complete listing, major offerings are highlighted. A complete list of programs can be found on the Cecil County Government website at <a href="http://www.ccgov.org/government/parks-and-recreation">http://www.ccgov.org/government/parks-and-recreation</a>.

While there is no specific "Children in Nature" partnership, outdoor classrooms are planned for Calvert and Brantwood Regional Parks. Classes from local schools have visited the wetlands area of the park to discuss eco-systems, habitat and native species. Department partnerships with the Friends of Cecil County Parks and Recreation, the Master Gardner's and the Library have afforded county youth a plethora of opportunities in the counties two regional parks.

Cecil County Parks and Recreation also offers passive recreation activities. Parks located at Stemmer's Run, Elk River Park, and Fredericktown, offer boating, fishing, and bird watching. Approximately 650 boating permits are sold throughout the calendar year, generating over \$13,000 in revenue.


Cecil County Parks and Recreation offers a wide variety of programming and special events.

















In FY20, Cecil County Parks and Recreation offered 219 programs with 2,869 participants and user rentals totaled 22,105. In FY21 we offered 220 programs with 3,237 participants and user rentals totaled 24,625. In FY22 we offered 223 programs with 4,418 participants and user rentals totaled 19,430. In 2022, the Town of Elkton offered 157 programs with 3,904 participants.

# B. NEEDS ANALYSIS AND COUNTY PRIORITIES FOR LANDS AND FACILITIES

County priorities for land acquisition and facility development are based on consideration of identified needs in the context of State and County goals, Park Equity analyses, our 2021 survey results<sup>1</sup> of existing facilities, goals, policies, and actions from the previous LPPRP's.

A program for open space acquisition and facility development is outlined for the calendar years 2022-2027 in section D on page II-44.

#### 1. Supply

Recreation/Resource lands in Cecil County

Including public schools and the 8 incorporated municipalities, Cecil County offers approximately 1,178 acres of recreation lands. This acreage includes 17 community parks, 14 mini-parks, 9 sports complexes, 9 special use areas and 7 undeveloped parks. State and Federal recreation lands include an additional 6,789 acres. It needs to be noted that these are the acres available for public recreation.

All total between County, State, and Federal, there are an additional 11,040 acres of resource (non-recreation) land.

County, public schools, and municipal lands offer citizens traditional recreation opportunities, i.e., athletic fields, basketball courts, tennis courts, playgrounds, pavilions, trails, boat launches, bird watching etc. State and Federal lands offer mountain biking, horseback riding, fishing, hiking, and managed hunting.

Since the adoption of the 2017 LPPRP the County has completed Phases 2 and 3 of Calvert Regional Park. This 112-acre site offers both active and passive recreation, while also providing a venue for sports tourism and special events.

All these resources provide endless benefits for Cecil County residents and attract tourist nationwide.

The largest parks are Calvert Regional Park (112 acres), Brantwood Regional Park (126), Perryville Community Park (193 acres), and John Stanley Meadow Park West and Meadow Park East in Elkton (92 acres and 111 acres respectively). Approximately 160 acres of Meadow Park West and East are classified as natural resource lands as they are routinely subject to flooding and often unavailable for recreation because of wet soil conditions, making scheduling of activities extremely difficult. County community parks consist of the Cecil Community Center, Harborview, Conowingo Park, and Elk Mills.

**Sports complexes** play an important role in recreation in Cecil County. They are:

- Perryville Little League Complex
- Chesland Park
- Chesapeake City Park
- Cecil Sports Complex
- Eder Park (Little League)
- North East Little League Park
- Cecil Arena
- Conowingo Park
- Rising Sun Little League
- Calvert Regional Park
- Cecil Community Center
- Town of Elkton Community Center

January 2022 II-8 Cecil County 2022 LPPRP

<sup>1 2021</sup> Cecil County Parks and Recreation User Survey Appendix C

The first Regional Park in Cecil County, Calvert Regional Park, is housed on 112 acres and offers 16 multipurpose fields (1 synthetic & 15 natural grass), 3 basketball courts, 4 pickle ball courts, playgrounds, 18-hole disc golf course, and paved walking trails. This site is also used for inner department leagues, camps, clinics, as well as sports tourism events. This facility is the County's highest revenue producing park.

Brantwood Regional Park, acquired in 2017, is located south of Rt. 40 along the Elkton, Chesapeake City corridor. This site affords over 3 miles of walking trails, a playground, and an 18-hole disc golf course. It is important to disclose that both Calvert and Brantwood Parks are utilized by Cecil County Public Schools for athletic and education events.

Cecil County's community parks range in size from 0.2 to 32 acres and offer walking trails, pavilions, tennis courts, playgrounds, soft-launches and fishing ponds.

There are three sports complexes owned by the County, Cecil Sports Complex, Conowingo Park and Chesland Park. The Sports Complex and Conowingo Park are used by the department and local youth organizations for baseball/softball, lacrosse, football, and soccer activities. A paved walking trail is also available at Conowingo Park. Currently Cecil Soccer League utilizes Chesland Park for leagues and 2 seasonal tournaments. Further development of Chesland Park should be considered. Once completed, this site could generate considerable revenues through sports tourism events.

Cecil County owns and operates 2 indoor facilities, the Cecil Arena and Cecil Community Center. The Arena is utilized for youth and adult sports leagues, birthday parties, training, and camps. The Community Center is reserved for in house programming, birthday parties, and other public/social events. A paved walking trail is also available.

Elk River, Stemmers and Fredericktown are the three County operated boat launches. All 3 of these facilities allow for non-motorized and motorized watercraft. These 3 launches allow boaters to navigate the Elk, the Sassafras, Bohemia Rivers, and the Chesapeake Bay water ways.

Cecil County's investment in Parks, Recreation, and Open space is very important and should not be taken lightly. These funds create safe, healthy, and active places for children and families to congregate, play, explore, exercise, and learn. Facilities create jobs and generate revenue streams through rental, user and program fees, and sports tourism fees. They also promote a sense of community pride and stewardship.

#### Ownership and Acreage of Cecil County's Park and Recreation Lands

	Acres		
Owner	Recreation	Resource	Total
County	494	190	684
Town of Elkton	89	277	366
Town of Charlestown	6		6
Town of Perryville	196	2	198
Town of Port Deposit	82		82
Town of Rising Sun	21		21
Town of North East	13		13
Town of Chesapeake City	22		22
Town of Cecilton	26		26
Board of Education Recreation Land	229		229
<b>Total Local</b>	1,178	469	1,647
State	6,256	8,257	14,513
Federal	533	2,314	2,847
<b>Total State and Federal</b>	6,789	10,571	17,360
Grand Total	7,967	11,040	19,007

Source: Appendix D. Note: excludes privately-owned lands.

**Acquired in 2017:** 126 acres south of Route 40 on the Route 213 corridor (Brantwood Regional)

**School recreation areas.** The Board of Education is an important provider of recreation land in the County. School recreation parks totaling 229 acres are located at 26 elementary, middle, and high school sites. These sites and facilities are used by a variety of sport teams and community leagues for athletic and health/wellness activities.

A Memorandum Of Understanding (M.O.U.). was completed (2017) with the Board of Education/Cecil County Public Schools that has developed a regionalized effort in facility and programming delivery needs. This LPPRP will help bridge the divide between residents and County resources while promoting safe, healthy, and active communities.

#### **Undeveloped Lands.** The following parks are undeveloped.

- Hopkins Quarry, 68 acres in Port Deposit
- Stony Run Park, 30 acres near North East
- Wallace Carter Mill Park, 28 acres north of Elkton
- Church Street Park, 0.3 acres in Cecilton
- Mackall Street Park, 2 acres in Elkton
- Charlestown Meadows, 0.3 acres in Charlestown
- Chesland Park, 76 acres
- Elk River, 28 acres
- Perryville, 10 acres

#### State and Federal Land

The State provides over nearly 6,200 acres of recreation lands at Elk Neck State Park, Elk Neck State Forest, Bohemia River State Park, and Susquehanna State Park (Cecil County portion). Fair Hill, 5,656 acres, is classified as a Natural Resources Management Area, although it does provide extensive recreation opportunities such as hiking, biking, horse riding, and nature viewing. The state of Maryland saw approximately 206 visitors in its state parks in 2021.

Federal holdings in the County total a little over 2,800 acres. Approximately 500 acres of these are managed hunting areas and contribute to recreation in the County. The other lands are dredge disposal sites also used as wildlife management areas.

#### Private Land

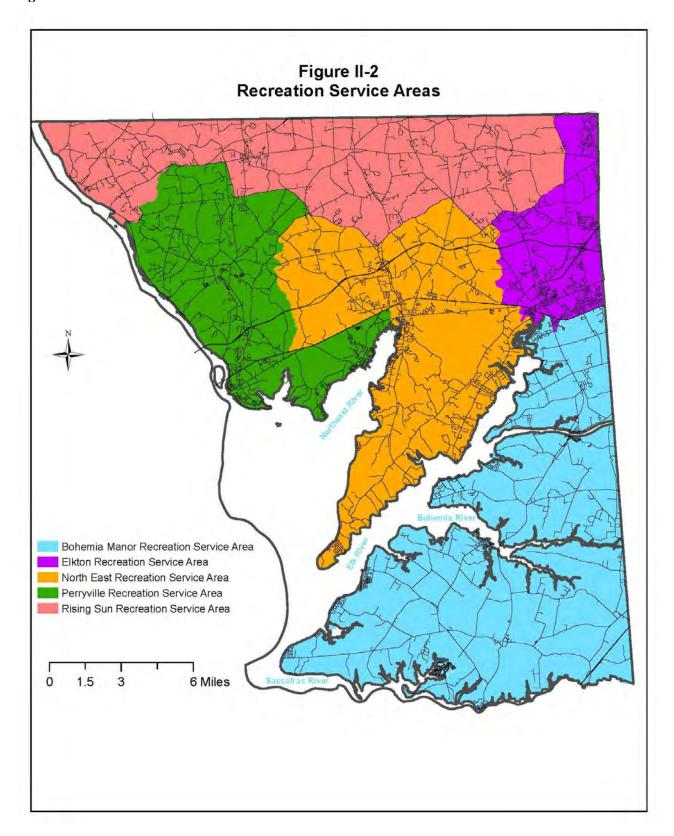
Privately owned recreation sites totaling approximately 52 acres help meet community recreation needs: Eder Park and North East Little League fields, and the YMCA in Elkton. In addition, there are 3 private golf courses in the County that are open to the public for a fee. This acreage is not included in the Ownership Acreage Table above.

#### Water Access

There are 16 publicly owned boat ramps/soft launches at eight locations in the County, including three County-owned or leased facilities at Fredericktown, Stemmers Run and Elk River. The other ramps are in Elk Neck State Park, the Stemmers Run Federal property, the North East Community Park, Charlestown Veterans Park, US Reserve on the Canal (C&D Canal Museum), and Port Deposit Marina Park.

Elk Neck State Park has a swimming beach, the only publicly owned beach in the County, and there are several fishing ponds and shoreline fishing areas.

Figure II-2 Recreation Service Areas



#### 2. Demand/Needs Analysis

Park Equity analysis was utilized to determine needs by population, income, age, and distance from existing County parks.

Local survey results were also used as the basis for determining the demand for current recreational facilities and future programming<sup>2</sup>. Results are based on responses from 273 households in Cecil County.

Additional information was provided through the LPPRP public participation process, including numerous personal interviews with County and municipal staff, members of the Cecil County School Board, and recreation providers regarding the supply, acreage, location, and recognized need for facilities in each municipality and in the County.

This information was used to identify County priorities for land acquisition, facility development and rehabilitation.

Survey results, staff meetings, and resident feedback all conclude that the County's four primary deficiencies are:

- County Special Events
- Paved Walking Trails
- Pickle Ball Courts
- Indoor Athletic/Recreation Space

The County appreciates citizen input and has concluded that these deficiencies will be rectified in the following manner.

- 1. Implementation of farmers markets, car shows, and festivals in county parks.
- 2. Funds will be requested in future budgets to pave existing trails where amenable with storm-water facilities.
- 3. Construction of 4-12 pickleball courts
- 4. Construction of an indoor multi use building.

It is the county's intent to successfully abate these deficiencies prior to the 2027 LPPRP submittal. Although matching funds will be required, Program Open Space funding should be supportive of such efforts.

<sup>&</sup>lt;sup>2</sup> 2021 Cecil County Parks and Recreation User Survey Appendix C

## C. INTRODUCTION PARK EQUITY ANALYSIS

#### A. Park Equity Analysis

The Maryland Department of Natural Resources' guidelines for 2022 Land Preservation, Parks, and Recreation Plans recommend that said plans "should include...equity analyses to identify deficiencies and opportunities for meeting recreational goals and addressing deficiencies." In order to facilitate said recommendation, DNR developed an interactive, GIS based "Park Equity Mapper" application. Said application is available at <a href="https://dnr.maryland.gov/pages/parkequity.aspx">https://dnr.maryland.gov/pages/parkequity.aspx</a> and <a href="https://pl.cgis.umd.edu/mdparkequity/">https://pl.cgis.umd.edu/mdparkequity/</a>

Defined as the quality of being fair and impartial, an equity analysis examines the spatial distribution of parks and recreation opportunities relative to groups of persons having similar characteristics. Essentially, an equity analysis seeks to ensure that access and opportunity are provided for all. These opportunities include access to amenities such as water recreation, natural areas, picnicking, trails, hunting, fishing, etc. Historically, communities of color and low wealth communities have had less access to parks and recreation amenities.

In order to facilitate these equity analyses, DNR provided County and local governments with census block group level GIS data that includes rankings/scores in such categories as:

- <u>Low wealth</u> a ratio of households at or below 185% of the County's poverty level (Higher values represent areas having concentrated poverty).
- <u>Youth</u> The ratio of children to the entire population of a given census block group. (Higher values represent areas with more children under the age of 17.)
- <u>Adults over 65</u> The ratio of older adults to the entire population of a given census block group. (Higher values represent areas with more adults over the age of 65.)
- <u>Population Density</u> Defined as the number of people per unit of area, higher values represent higher densities.
- <u>Walkability</u> Measuring the accessibility of recreational opportunities to individuals without access to private vehicles, higher values indicate that a census block group is less walkable.
- <u>Public Transit</u> Again measuring the accessibility of recreational opportunities to individuals without access to private vehicles, higher values indicate less access to public transit opportunities.
- Non-White Higher values represent a higher concentration of non-white individuals.
- <u>Park Distance</u> Greater distances to parks are signified by larger values. Lower values in this category indicate less distance to parks and recreation opportunities.
- <u>Linguistic Isolation</u> Higher values indicate an increased number of non-English speaking residents.

Using these nine values, DNR then developed a "total equity score" for each census block group.

The sections and maps that follow provide an overview of DNR's Cecil County specific data and discusses the data's implications to parks and recreation opportunities.

#### **B.** Census Block Groups

Cecil County contains 57 census block groups. Smaller sized block groups are found in the more urbanized areas of the County (i.e. the Towns of Elkton, North East, and Perryville). Larger sized block groups are found in the more rural parts of the County (i.e. Conowingo, Earleville, and Warwick).

DNR's park equity data is compiled on the census block group level, and the figure below depicts the geographic locations of Cecil County's census block groups.

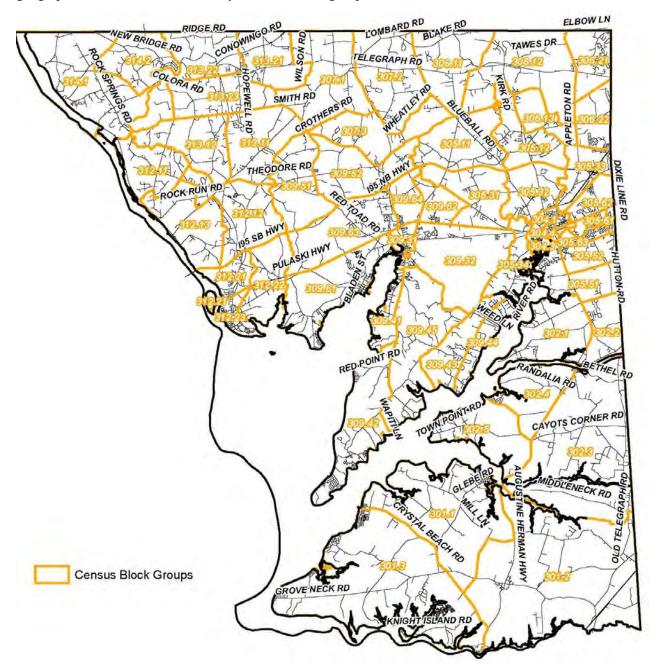


Figure A-1 Cecil County Census Block Groups

#### C. Low Wealth

DNR's park equity data shows areas of concentrated poverty in and around the Towns of Elkton, North East, and Perryville. Some might argue that poverty is concentrated within the Route 40 and I-95 corridors of Cecil County. Areas of rural poverty exist, however, in southern Cecil County and areas near the towns of Rising Sun and Port Deposit.

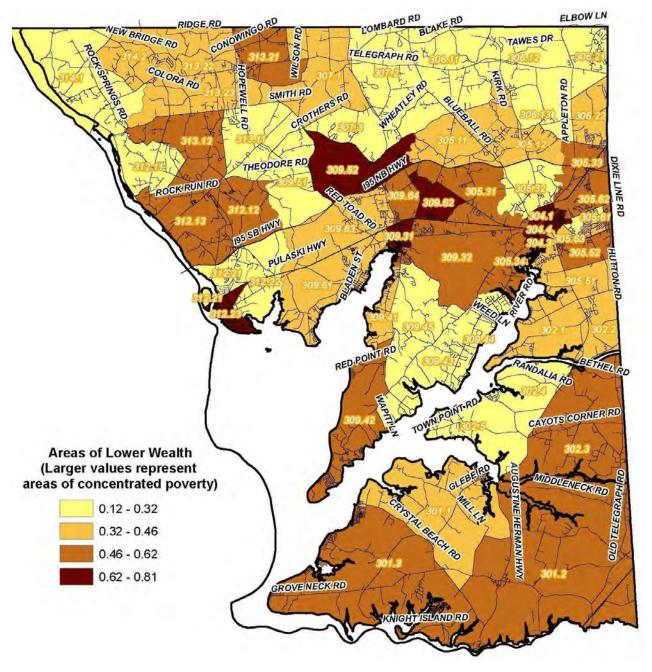


Figure A-2 Areas of Lower Wealth

#### D. Youth

Perhaps unsurprisingly, areas with larger concentrations of children tend to correlate with recent subdivision activity. Census Block Groups 309.63 (with the Bedrock, Northwoods, and Chesapeake Ridge subdivisions) and 309.52 (with the Bay View Woods, Beaver Lodge, and Mongtomery Oaks subdivisions) lead the way, with the highest scores in Cecil County. Large scores are also present in the 305.51 (Kensington Courts) and 305.62 (Patriots Glen) census block groups.

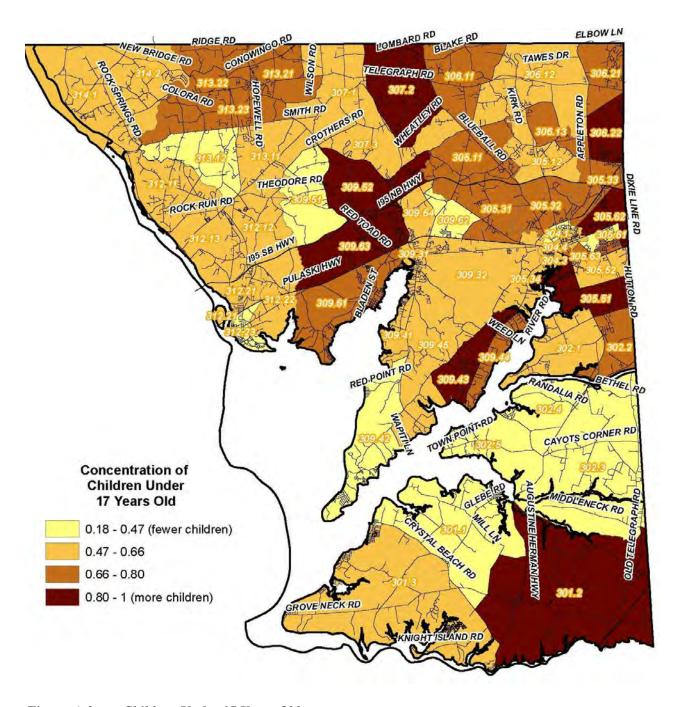


Figure A-3 Children Under 17 Years Old

#### E. Adults over 65

The distribution of older county residents has no discernable pattern. With portions of Warwick (301.2), the Elk Neck Peninsula (309.42), and Perryville (321.23) having high concentrations, recreational opportunities geared towards this age group should be offered in these areas.

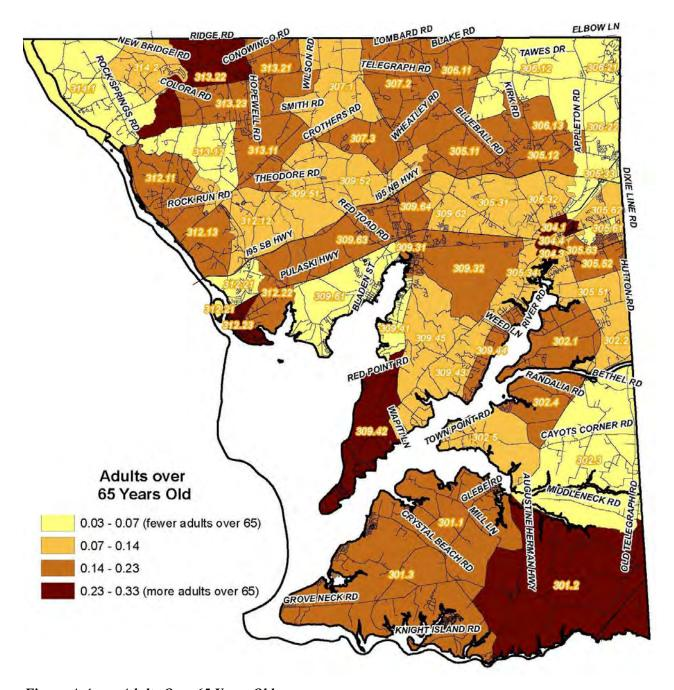


Figure A-4 Adults Over 65 Years Old

#### F. Population Density

Nicely mirroring the land use map from Cecil County's current comprehensive plan, DNR's population density equity data shows concentrated populations within the Route 40 and I-95 growth corridor. Transition areas of medium density radiate outwards, forming a transition between the urban growth corridor and the rural conservation district (in the north) and resource preservation district (in the south).

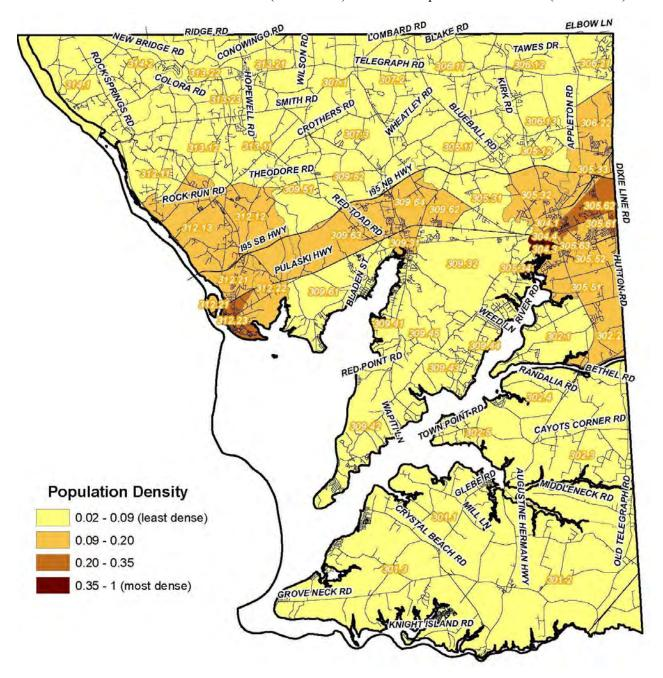


Figure A-5 Population Density

#### G. Walkability

Of Cecil County's 57 census block groups, 49 fall within the two "least walkable" categories. Only four of the census block groups are within the "most walkable" category. They include block groups 304.1, 304.2, 304.4 (all in the downtown Elkton area) and block group 312.23 (located in the downtown Perryville area).

Not surprisingly, the rural development patterns in southern Cecil County, the Elk Neck Peninsula, and the Conowingo, Colora, and Rising Sun zip codes make these areas difficult to traverse for persons on foot.

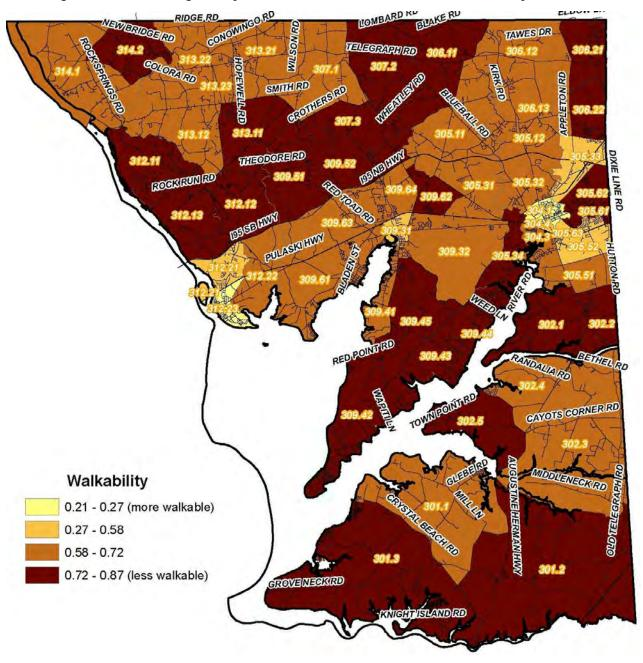


Figure A-6 Walkability

#### H. Public Transit

With lower values representing more access to public transit opportunities, equity scores again mirror the land use map from Cecil County's current comprehensive plan. The majority (if not all) public transit opportunities exist within the Route 40 – Route 7 – I-95 growth corridor connecting the incorporated towns of Perryville, North East, and Elkton. Public transit is nonexistent in the Conowingo, Earleville, and Warwick zip codes located in the extreme north and south ends of the County. Cecil Transit, which provides the majority of Cecil County's public transit, makes its route maps and schedules available online at <a href="https://www.ccgov.org/government/community-services/cecil-transit">https://www.ccgov.org/government/community-services/cecil-transit</a>

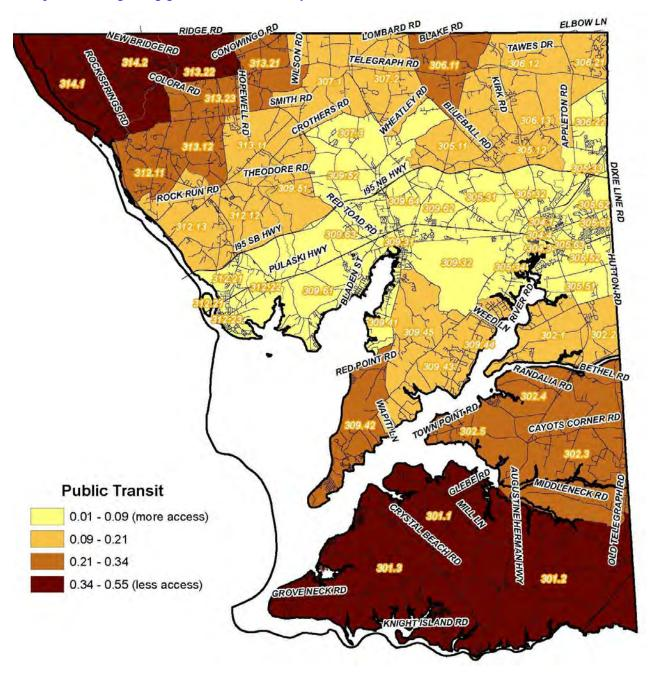


Figure A-7 Public Transit

#### I. Non-White Population

The 2019 American Community Survey estimates that Cecil County has 102,855 residents. 90,902 residents (88%) are white, and the remaining 11,953 residents (12%) belong to a non-white race. The DNR equity data, and the map below, bear this fact out. 41 of the 57 Census Block Groups are classified within the first two "most white" categories. The largest concentrations of non-white population occur in the census block groups east and north of the incorporated Town of Elkton (i.e. 304.2, 305.62, and 306.22).

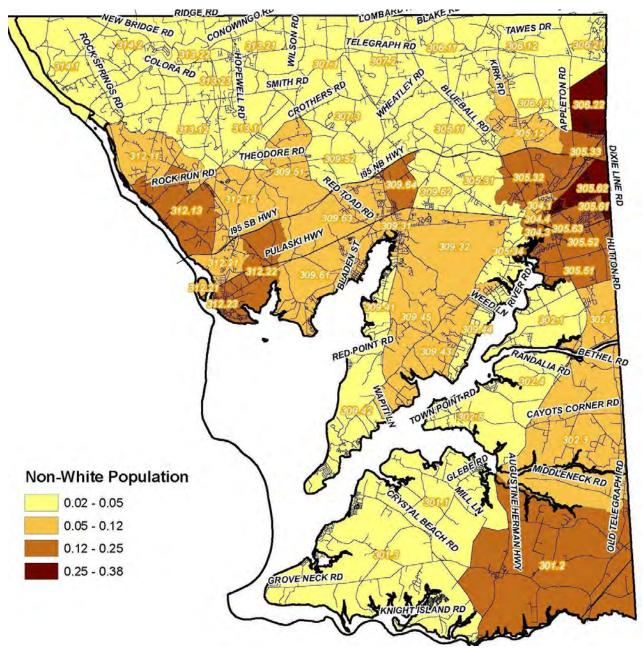


Figure A-8 Non-White Population

#### J. Park Distance

With darker colors representing greater distances from parks and recreation opportunities, visual depiction of this aspect of park equity is baffling. Many of the Census Block Groups having "greater distance" values have parks or wildlife management areas within them. Examples include Block Group 301.2 (which contains the 1,040 acre Old Bohemia Wildlife Management Area and town parks in Cecilton), Block Group 302.3 (which includes Bohemia River State Park and town parks in southern Chesapeake City), and Block Group 309.52 (which includes the Bard Cameron sports complex).

County staff recommends that this variable be calculated more carefully in future equity analyses.

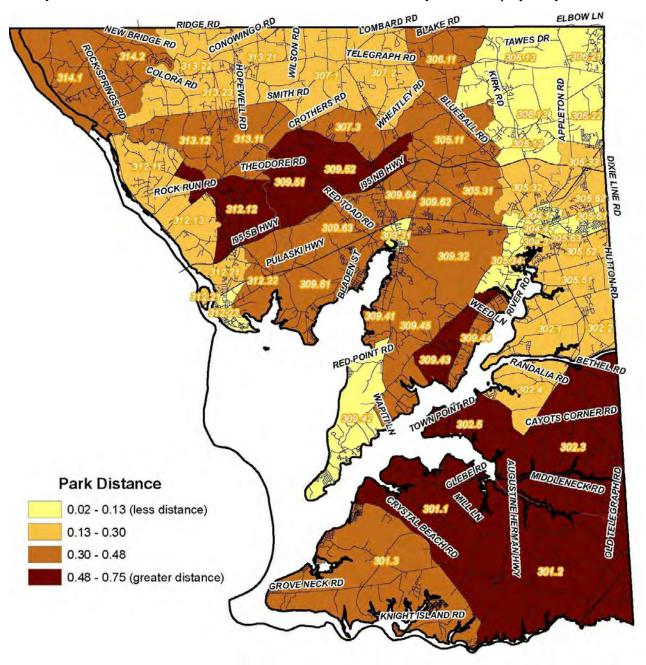


Figure A-9 Park Distance

## K. Linguistic Isolation

Table S0601 of the 2019 American Community Survey indicates that 94% of Cecil County's total population speaks English "very well." The park equity data agrees with this finding. 54 of 57 Census Block Groups are considered "not isolated" by language. The most linguistically isolated census block group is 302.3, located in the Cayots Corner Rd corridor of the Chesapeake City zip code. The equine and industrial agriculture sectors' reliance on migrant labor likely contributes to the linguistic isolation of this area.

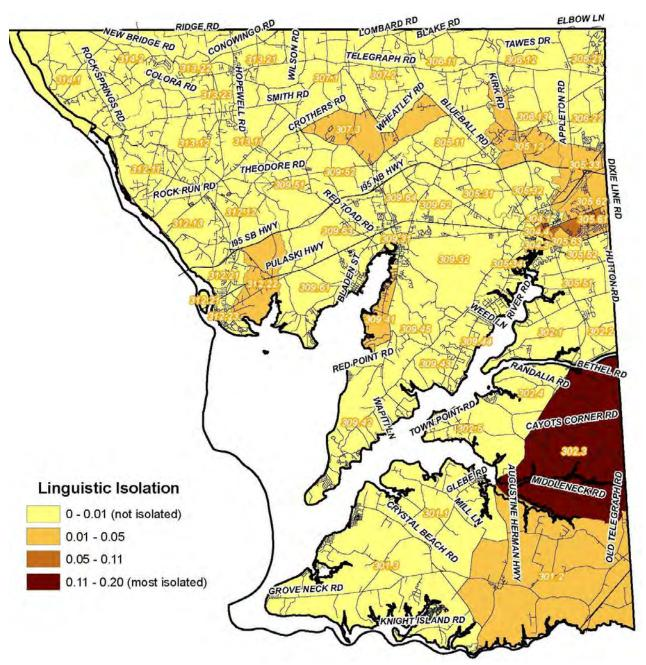


Figure A-10 Linguistic Isolation

## L. Total Equity Score (Conclusion)

An equity analysis seeks to ensure that access and opportunity are provided for all persons, regardless of income, race, language spoken, age, etc. The map below depicts areas of high recreation need (the "low equity" numbers shown in the darker colors) and low recreation need (the "high equity" numbers shown in the lighter yellow colors).

The sum of the nine individual components discussed previously, this map indicates that more equitable parks and recreation opportunities are needed in southern Cecil County (Census Block Groups 301.1, 301.2, and 302.3) and the Theodore Rd corridor (Census Block Groups 309.51, 309.52, and 312.12). High equity already exists in the Fair Hill Area (306.12, 306.13, and 306.21), parts of Elkton (305.61), and the southernmost point of the Elk Neck Peninsula (309.42).

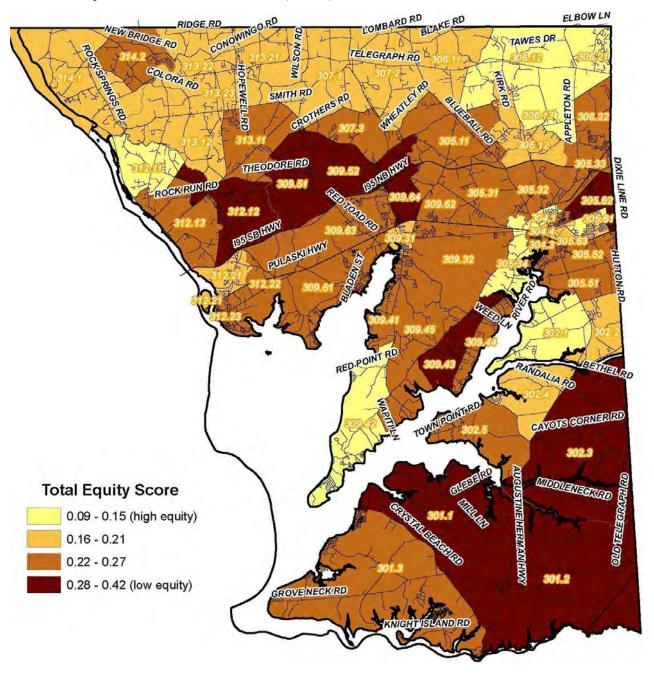


Figure A-11 Total Equity Score

## D. INTRODUCTION PARK PROXIMITY ANALYSIS

## A. Park Proximity Analysis

Also known as a "level of service" analysis, a park proximity analysis provides insight into where citizens have greater or lesser access to public parks and recreational sites. Conducting a park proximity analysis has five steps:

- 1) Map the locations of all parks and recreational sites;
- 2) Identify available amenities (i.e. trails, water recreation, picnicking, etc.) at each site;
- 3) Define a catchment area (the area from which a given park attracts a population that uses its service);
- 4) Examine the extent to which park catchment areas include the entire population. (For example, residents located outside of catchment areas do not have easy access to the type of recreation site being examined.); and
- 5) Develop recommendations to resolve any identified deficiencies.

Cecil County staff followed these five steps in completing the park proximity analysis for the 2022 Land Preservation, Parks, and Recreation Plan.

## B. Map the locations of all parks and recreational sites

The 2017 Land Preservation, Parks, and Recreation Plan contained a map of all available parks and recreation locations in Cecil County. Staff updated said map for the 2022 plan by adding and new parks developed since then. The result is shown in Figure B-1, and specific additions include:

- 1) Bohemia River State Park Roughly 460 acres in size, the Department of Natural Resources purchased the land for this park in September 2017. While not fully open to public use, the park has 14,000 feet of water frontage on the Bohemia River and permits deer hunting in specified areas.
- 2) Brantwood County Park A former golf course, Cecil County Government purchased Brantwood in March 2018. Divided by Williams Road, the north side is open to the public for passive recreation (walking, hiking, biking, and nature observation). On the south side, the former golf cart paths provide great walkways and running trails.
- 3) South Stream Park Purchased by the Town of Elkton in September 2018, this 46 acre parcel is located north of South Stream Drive and west of Manor Rd. Currently unimproved and fully forested, plans to connect this parcel to other lands owned by the Town along Big Elk Creek (including Marina Park) may be considered in the future.
- 4) Mackall Street Park Overlooked by previous plans, this two acre parcel in the 200 block of Mackall St is owned by the Town of Elkton. Consisting of mowed grass and forest, no amenities are present on site.
- 5) Rising Sun Community Pond Also inadvertently excluded by previous plans, this 2.4 acre parcel owned by the State of Maryland Game and Inland Fish Commission contains a large pond stocked with trout and other fish species. The parcel has a small parking area and benches near the pond where anglers may sit and fish.

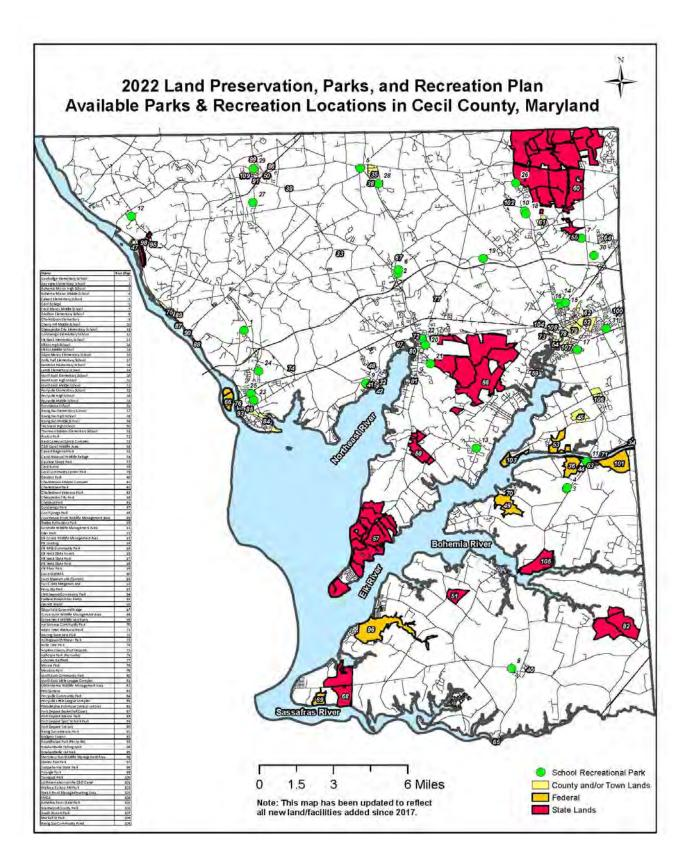


Figure B-1 Available Parks & Recreation Locations in Cecil County, Maryland

In addition to these new parks, County staff notes that a few existing parks (such as Calvert Regional Park and the Elk Neck State Forest) grew in size during 2017-2022. As acreage on the periphery became available, decision makers purchased adjoining lands in order to enlarge the existing parks' sizes. In no case, however, did the purchase of adjoining lands significantly alter the types of available amenities.

## C. Identify available amenities at each site

The State of Maryland's 2019-2023 Land Preservation and Recreation Plan identifies six types of amenities. They include:

- 1) Natural Areas Areas left to nature, these areas typically favor passive recreation over active recreation.
- 2) Water and Fishing Recreation Parks having boat ramps, beaches, canoeing, or swimming opportunities are included in this amenity category. The State plan included "fishing" as a separate amenity category, but due to fishing's considerable overlap with the "water recreation" category, County staff combined the two.
- 3) *Picnicking* Somewhat difficult to categorize, any park having a picnic table or a sufficient grassy area for spreading a blanket met the "picnicking" qualification.
- 4) *Hunting* Usually larger parks or wildlife areas, these parks have designated hunting areas and/or regulated hunting seasons.
- 5) Trails A trail can be for hikers, horses, or cyclists. Any park having any sort of trail was included.
- 6) Active Recreation Whether it be a basketball court, soccer field, or baseball field, active recreation sites have significantly different design characteristics compared to passive recreation sites.

A park can have one type of amenity, or it can have multiple. Recognizing that all parks provide valuable recreational opportunities, albeit different ones, County staff categorized all 100+ identified parks.

All "school recreational parks" (as shown on Figure B-1) were categorized as active recreation sites. The remaining parks and recreation areas are categorized into at least one (but usually multiple) amenity category. For example, Welch Point Managed Hunting Area is categorized as having natural area and hunting amenities.

Figure B-2 lists the amenity categorization for each parks and recreation site.

Figure B-2 – Amenity Categorization

		Amenity Types					
Label	Name	Natural Areas	Water and Fishing	Picnic	Hunting	Trails	Active Recreation
1	Bainbridge Elementary School	No	No	No	No	No	Yes
2	Bay View Elementary School	No	No	No	No	No	Yes
3	Bohemia Manor High School	No	No	No	No	No	Yes
4	Bohemia Manor Middle School	No	No	No	No	No	Yes
5	Calvert Elementary School	No	No	No	No	No	Yes
6	Cecil College	No	No	No	No	No	Yes
7	Cecil Manor Middle School	No	No	No	No	No	Yes
8	Cecilton Elementary School	No	No	No	No	No	Yes
9	Charlestown Elementary	No	No	No	No	No	Yes
10	Cherry Hill Middle School	No	No	No	No	No	Yes
11	Chesapeake City Elementary	No	No	No	No	No	Yes
12	Conowingo Elementary School	No	No	No	No	No	Yes
13	Elk Neck Elementary School	No	No	No	No	No	Yes
14	Elkton High School	No	No	No	No	No	Yes
15	Elkton Middle School	No	No	No	No	No	Yes
16	Gilpin Manor Elementary School	No	No	No	No	No	Yes
17	Holly Hall Elementary School	No	No	No	No	No	Yes
18	Kenmore Elementary School	No	No	No	No	No	Yes
19	Leeds Elementary School	No	No	No	No	No	Yes
20	North East Elementary School	No	No	No	No	No	Yes
21	North East High School	No	No	No	No	No	Yes
22	North East Middle School	No	No	No	No	No	Yes
23	Perryville Elementary School	No	No	No	No	No	Yes
24	Perryville High School	No	No	No	No	No	Yes
25	Perryville Middle School	No	No	No	No	No	Yes
26	Providence/ Cecil Co. High School	No	No	No	No	No	Yes
27	Rising Sun Elementary School	No	No	No	No	No	Yes
28	Rising Sun High School	No	No	No	No	No	Yes
29	Rising Sun Middle School	No	No	No	No	No	Yes
30	Technical High School	No	No	No	No	No	Yes
31	Thomson Estates Elementary School	No	No	No	No	No	Yes

Figure B-2 – Amenity Categorization (page 2)

		Amenity Types					
Label	Name	Natural Areas	Water and Fishing	Picnic	Hunting	Trails	Active Recreation
32	Avalon Park	Yes	Yes	Yes	No	No	No
33	Bard Cameron Sports Complex	No	No	No	No	No	Yes
34	C&D Canal Wildlife Area	Yes	No	Yes	No	Yes	No
35	Calvert Regional Park	Yes	No	Yes	No	Yes	Yes
36	Canal National Wildlife Refuge	Yes	No	No	Yes	Yes	No
37	Caroline Street Park	No	No	Yes	No	No	No
38	Cecil Arena	No	No	No	No	No	Yes
39	Cecil Community Center Park	No	No	Yes	No	Yes	Yes
40	Cecilton Park	Yes	No	Yes	No	No	Yes
41	Charlestown Athletic Complex	No	No	Yes	No	No	Yes
42	Charlestown Park	No	Yes	Yes	No	No	No
43	Charlestown Veterans Park	No	Yes	Yes	No	No	No
44	Chesapeake City Park	No	No	No	No	No	Yes
45	Chesland Park	Yes	No	Yes	No	No	Yes
47	Conowingo Park	Yes	No	Yes	No	Yes	Yes
48	Cool Springs Park	No	No	No	No	No	Yes
49	Courthouse Point Wildlife Management Area	Yes	No	No	Yes	Yes	No
50	Diddie Richardson Park	No	No	Yes	No	No	Yes
51	Earleville Wildlife Management Area	Yes	No	No	Yes	Yes	No
52	Eder Park	Yes	No	Yes	No	Yes	Yes
53	Elk Forest Wildlife Management Area	Yes	No	No	Yes	Yes	No
54	Elk Landing	Yes	No	Yes	No	No	No
55	Elk Mills Community Park	Yes	No	No	No	No	No
56	Elk Neck State Forest	Yes	No	No	Yes	Yes	No
57	Elk Neck State Park	Yes	Yes	Yes	Yes	Yes	No
58	Elk Neck State Park	Yes	No	No	Yes	Yes	No
59	Elk River Park	Yes	Yes	Yes	No	No	No
60	Fair Hill NRMA	Yes	No	Yes	Yes	Yes	No
61	Farm Museum site (former)	Yes	No	No	No	No	No
62	Farr Creek Mitigation site	Yes	No	No	No	No	No

Figure B-2 – Amenity Categorization (page 3)

		Amenity Types						
Label	Name	Natural Areas	Water and Fishing	Picnic	Hunting	Trails	Active Recreation	
63	Ferry Slip Park	Yes	No	Yes	No	No	Yes	
64	Fletchwood Community Park	No	No	Yes	No	No	Yes	
65	Fredericktown Boat Ramp	No	Yes	No	No	No	No	
66	Garrett Island	Yes	Yes	No	No	No	No	
67	Gilpin Falls Covered Bridge	No	No	Yes	No	No	No	
68	Grove Farm Wildlife Management Area	Yes	No	No	Yes	Yes	No	
69	Grove Neck Wildlife Sanctuary	Yes	No	No	No	Yes	No	
70	Harborview Community Park	No	No	Yes	No	No	Yes	
71	Helen Titter Memorial Park	No	No	Yes	No	No	Yes	
72	Herring Snatchers Park	Yes	Yes	Yes	No	No	No	
73	Hollingsworth Manor Park	Yes	No	No	No	No	No	
74	Holly Tree Park	No	No	Yes	No	No	No	
75	Hopkins Quarry (Port Deposit)	Yes	No	No	No	No	No	
76	Icehouse Park (Perryville)	No	Yes	Yes	No	No	No	
77	Johnnies Ballfield	No	No	No	No	No	Yes	
78	Marina Park	No	Yes	Yes	No	No	Yes	
79	Meadow Park	Yes	No	Yes	No	Yes	Yes	
80	North East Community Park	No	Yes	Yes	No	No	No	
81	North East Little League Complex	No	No	No	No	No	Yes	
82	Old Bohemia Wildlife Management Area	Yes	No	No	Yes	No	No	
83	Pell Gardens	No	No	Yes	No	No	No	
84	Perryville Community Park	Yes	No	Yes	No	Yes	Yes	
85	Perryville Little League complex	No	No	No	No	No	Yes	
86	Philadelphia Baltimore Central rail trail	No	No	No	No	Yes	No	
87	Port Deposit Basketball Court	No	No	No	No	No	Yes	
88	Port Deposit Marina Park	No	Yes	Yes	No	No	Yes	
89	Port Deposit Spot N' Rock Park	No	No	No	No	No	Yes	
90	Port Deposit Tot Lot	No	No	No	No	No	Yes	

Figure B-2 – Amenity Categorization (page 4)

		Amenity Types					
Label	Name	Natural Areas	Water and Fishing	Picnic	Hunting	Trails	Active Recreation
91	Rising Sun Veterans Park	No	No	Yes	No	No	Yes
92	Rodgers Tavern	No	Yes	Yes	No	No	No
93	Roundhouse Park (Perryville)	No	No	Yes	No	No	No
94	Rowlandsville Fishing Spot	No	Yes	No	No	No	No
95	Rowlandsville rail trail	No	No	No	No	Yes	No
96	Stemmers Run Wildlife Management Area	Yes	Yes	Yes	No	Yes	No
97	Stoney Run Park	Yes	No	No	No	No	No
98	Susquehanna State Park	Yes	No	No	No	No	No
99	Triangle Park	No	No	No	No	No	Yes
100	Turnquist Park	No	No	No	No	No	Yes
101	US Reservation on the C&D Canal	Yes	No	No	Yes	Yes	No
102	Wallace Carters Mil Park	Yes	No	No	No	No	No
	Welch Point Managed Hunting						
103	Area	Yes	No	No	Yes	No	No
104	YMCA	No	No	No	No	No	Yes
105	Bohemia River State Park	Yes	Yes	No	Yes	Yes	No
106	Brantwood County Park	No	No	Yes	No	Yes	No
107	South Stream Park	Yes	No	No	No	No	No
108	Mackall St Park	No	No	No	No	No	Yes
109	Rising Sun Community Pond	No	Yes	Yes	No	No	No

#### D. Define a catchment area

The State of Maryland's 2019-2023 Land Preservation and Recreation Plan suggests that catchment areas for rural counties (such as Cecil County) be created from five mile "as the crow flies" radii. The five mile radii is equivalent to a fifteen minute drive according to State Department of Natural Resources' guidelines.

After performing a proximity analysis using five-mile radii, County staff found that the entirety of Cecil County is located within five miles of an existing park/recreation site. This can mean that either:

- 1) Cecil County contains an adequate number of spatially distributed parks and recreation sites; or
- 2) The five-mile radii is too large to provide meaningful insight.

Assuming the latter, County staff performed proximity analyses using smaller sized radii. Only when the radii are reduced to two miles do results show anything meaningful. As shown in Figure B-3, portions Conowingo, Glen Farms, Colora, southern Chesapeake City, Grove Neck Rd, and the portion of Cecil County south of Route 301 are the outside the two-mile radii.

Figure B-3 – Two Mile Radii – All Parks

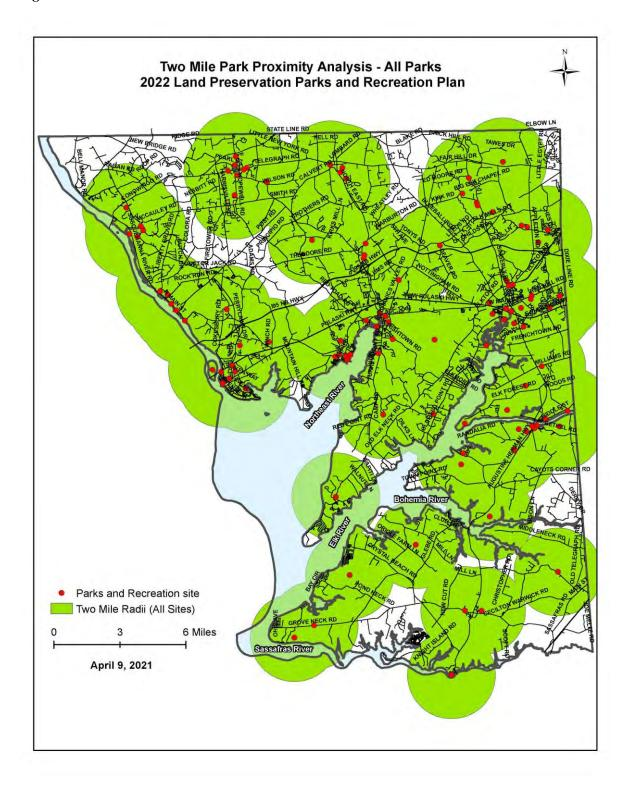
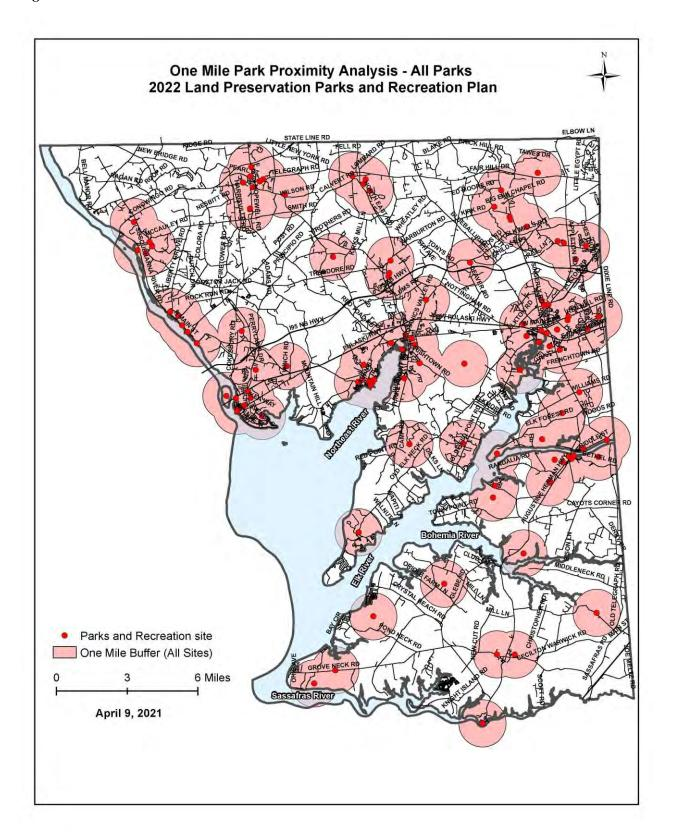


Figure B-4 – One Mile Radii – All Parks



At a one mile radius level, as shown in Figure B-4, the regional draw of a majority of Cecil County's parks (i.e. Calvert Regional Park, Elk Neck State Park, Fair Hill NRMA, etc) is not depicted realistically. In fact, DNR suggests that radii of one mile or a half mile are more suited to urban areas in which individuals do not have access to automobiles.

For these reasons, County staff decided to use two mile radii to adequately depict the spatial area from which a given park attracts a population that uses its service. The spatial analysis of park amenities that follows is based on two mile radii.

## E. Analysis of catchment area by amenity type

Recognizing that all parks provide valuable recreational opportunities, albeit different ones, proximity analyses were performed for each of the six amenity types discussed in Section C (i.e. natural areas, water and fishing recreation, picnicking, hunting, trails, and active recreation. Results are shown in Figures B-5 through B-10.

#### Figure B-5 – Natural Areas

Of the 108 parks and recreation sites, 38 have amenities meeting the "natural areas" criteria. The opposite of active recreation sites, the purpose of natural areas is primarily passive recreation (i.e. the enjoyment of nature). Sufficient natural areas amenities exist in park sites located in Chesapeake City, Elkton, Fair Hill, the Elk Neck Peninsula, and southern Cecil County. The western part of Cecil County (i.e. Rising Sun, the Theodore Rd corridor, and the Tome Hwy corridor) lack proximity to parks with natural area amenities. Other than the large land holdings of York Building Products and Principio Iron Company, the fragmented and smaller sized parcels in these areas will make the creation of a natural area park site difficult and expensive.

## Figure B-6 – Water and Fishing Recreation

As one might expect, the 17 parks and recreation sites having water and fishing recreation amenities are almost exclusively located along Cecil County's five major rivers. (The sole exception is the Rising Sun Community Fishing Pond located on Rising Sun Rd). Supplemented by numerous private marinas, Cecil County doesn't lack for sites at which residents and tourists can access the Chesapeake Bay and its tributaries.

#### *Figure B-7 – Picnicking*

An amenity with an ambiguous definition, picnicking amenities are available at 37 of the 108 parks and recreation sites. Ample picnicking opportunities exist in the Perryville, Port Deposit, North East, and Elkton areas. Southern Cecil County, the Elk Neck Peninsula, and Conowingo lack proximity to opportunities.

#### *Figure B-8 – Hunting*

Primarily located on the Elk Neck Peninsula and southern Cecil County (i.e. Chesapeake City, Warwick, and Earleville), Cecil County's hunting sites are spatially clustered. As shown in Figure B-8, almost the entire portion of Cecil County located west of the Town of North East lacks publicly owned hunting parks and recreation sites. As larger, forested tracts of land become available in the western part of the County, their use as potential hunting focused parks and recreation sites should be investigated.

#### *Figure B-9 – Trails*

Twenty three of Cecil County's parks and recreation sites have trails amenities. With adequate coverage in the Calvert, Perryville, Fair Hill, Elkton, and Chesapeake City portions of the County, trails are typically associated with the regional County owned parks or the larger State owned parks. Almost all the existing parks with trails amenities have "internal focused trails," meaning that the trails do not extend offsite. Only

one of the County owned sites (the mostly undeveloped Philadelphia Baltimore Central Rail Trail) has the potential to connect multiple sites. Portions of regional trails exist in Cecil County. These include the:

- C&D Canal Trail (part of site #34, the C&D Canal Wildlife Area);
- East Coast Greenway (located on parts of Route 1 and Route 213); and
- Mason Dixon Trail (located in the Route 40 and Route 7 corridors).

There are major non-paved rural trails located throughout the county. Fair Hill natural resources area (5,656 acres) located in the northern section of the county, Elk Neck State Park (2,370 acres) located in the central part of the county, Bohemia State Park (460 acres) located in the southern portion of the county al offer a plethora of hiking/biking opportunities. Perhaps if a deficit of non-paved trails needed to be defined it would be in the western part of the county along the Susquehanna. In between these major rural arteries residents can find municipal and county owned trails that are both paved and natural.

## *Figure B-10 – Active Recreation*

Over half of Cecil County's recreation sites (62 out of 108) have active recreation components. Almost mirroring the overall spatial distribution of recreation sites, deficiencies exist only in the Earleville and Warwick zip codes.

#### F. Conclusion

Cecil County Government's two-mile radii park proximity analysis shows that portions Conowingo, Glen Farms, Colora, southern Chesapeake City, Grove Neck Rd, and areas south of Route 301 are distant from existing parks and recreation sites. However, increasing the distance to five mile radii results in the entirety of Cecil County being located within a fifteen minute drive of an existing park/recreation site. Classifying park sites by the types of amenities offered provides more meaningful insight, as discussed more fully in Section E.

Figure B-5 – One Mile Radii – Natural areas

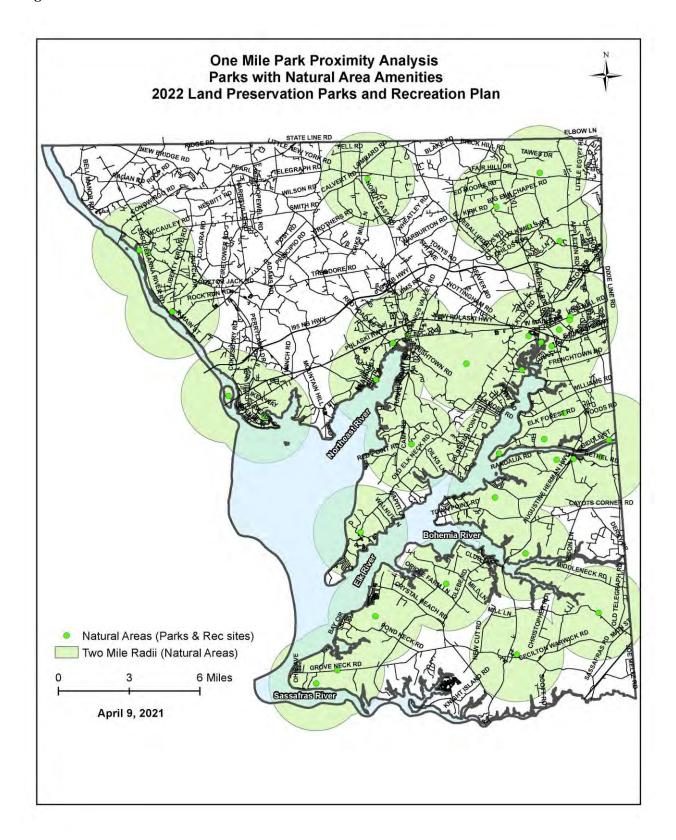


Figure B-6 – One Mile Radii – Water and fishing recreation

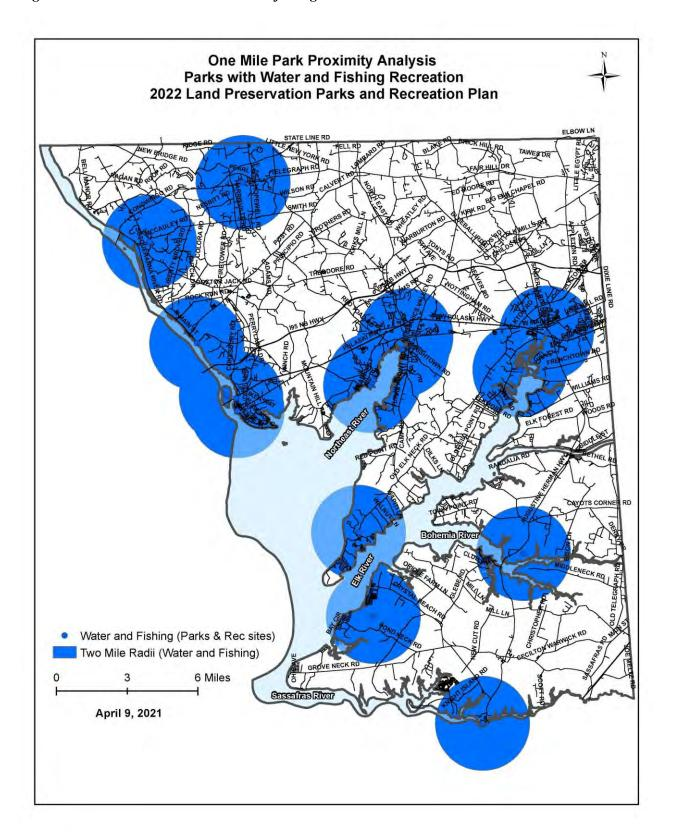


Figure B-7- One Mile Radii - Picnicking

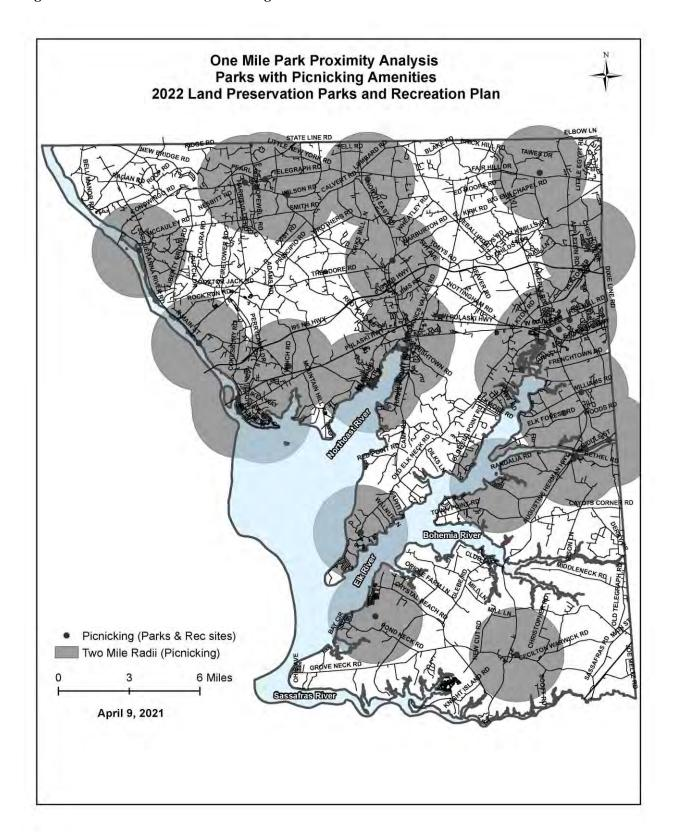


Figure B-8- One Mile Radii -Hunting

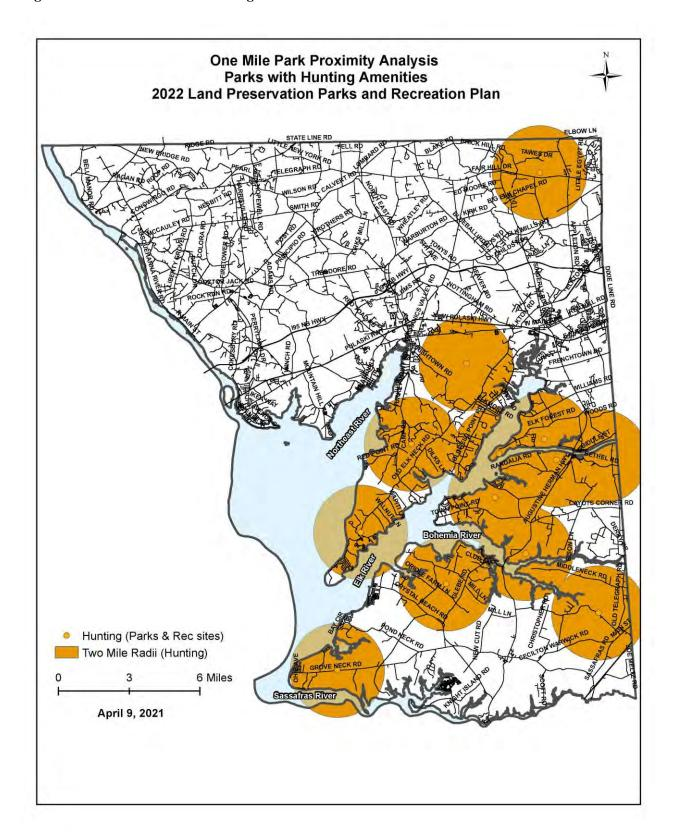


Figure B-9- One Mile Radii -Trails

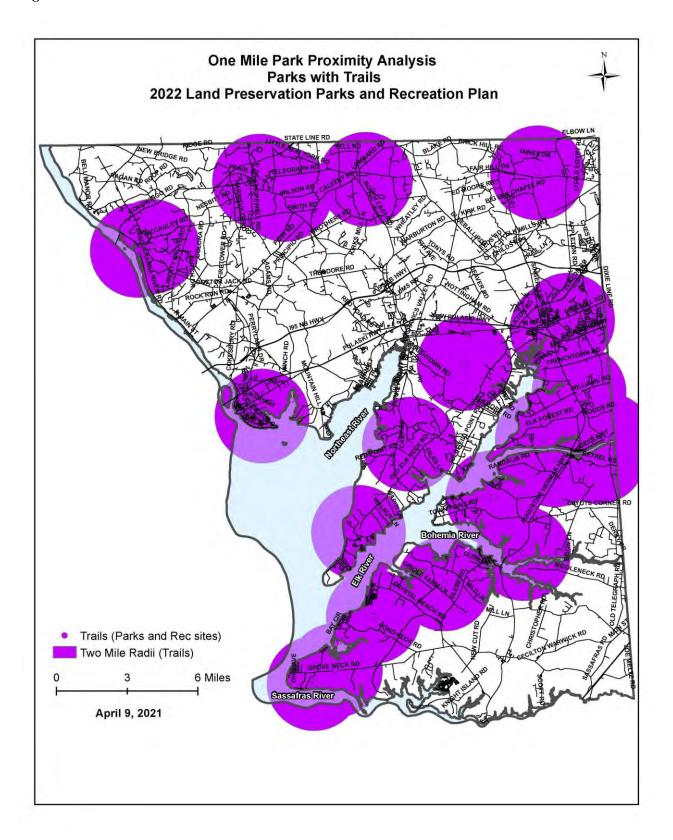
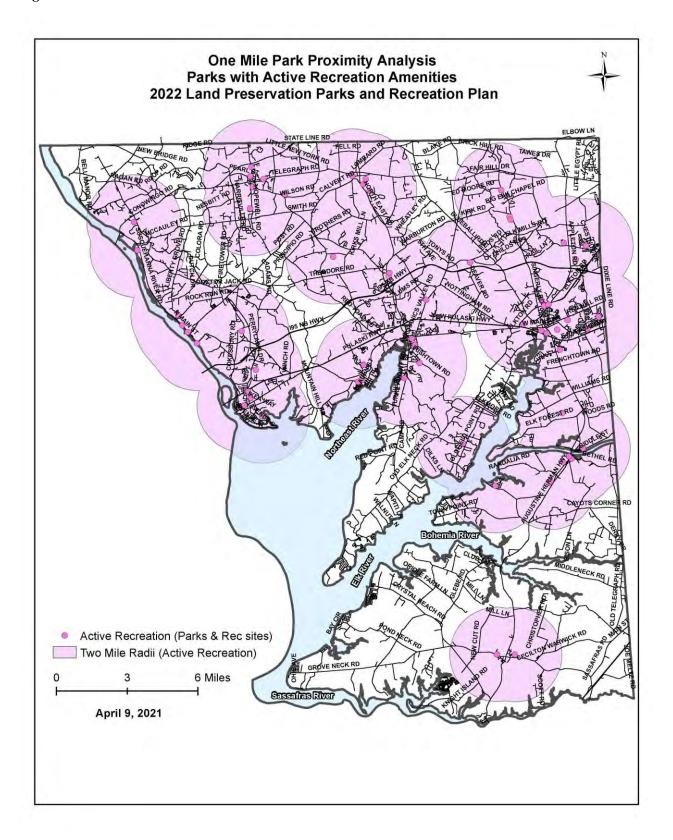


Figure B-10- One Mile Radii -Active Recreation



## **E. COUNTY PRIORITIES**

The Land Acquisition and Facility Development on the next page lists the County's Park and Recreation priorities for meeting its land acquisition and facility development needs through 2027. In developing the priorities consideration was given to need relative to:

- The supply and demand analysis and how the County can prioritize acquisition and facility development projects to meet identified needs.
- Needs by recreation service areas and how investment in land and facilities can be used to support County goals for locating facilities convenient to population centers while ensuring that all areas of the County are served by facilities.
- How a project can best satisfy recreational facility or activity needs in terms of meeting identified needs and in being located to maximize utilization.
- How a recreation need can best be accommodated by facilities such as through joint use agreements, and M.O.U.'s.
- How a project relates to the State's and County's broader visions and goals to use parks and recreation
  elements to complement County efforts in reinforcing designated growth areas as more desirable
  locations in which to live and to complement other open space investments in preserving rural and
  resource lands.

## Acreage Per Capita Goal

Being rural in nature with jurisdictional boundaries hindered by large masses of water and dense forest it is more than challenging to develop recreation resources that are accessible by foot for Cecil County residents. Larger population densities are mainly found along the rt.40 corridor and serviced by municipal, education, and county managed facilities. State and federal lands are in outlining areas making vehicular access more prevalent. The lowest population centers are predominantly located in the Southern end of the county. With the acquisitions of Brantwood Regional Park and Bohemia State Park all county residents are now within 8 miles of a recreation resource.

According to the latest research data, Cecil County provides just over 184 acres of local, State and Federal open space per 1,000 residents. In total, Cecil County will house 19,007 acres of open space and park land.

With the development of Calvert Regional Park being completed and with the acquisition of Brantwood Regional Park, the County now has not only met, but exceeded its Open Space requirement for its residents. With the County's open space acquisition goals being obtained, funding priorities will primarily concentrate on development projects. Providing open space only accomplishes part of the County's strategic plan. Developing those open spaces to provide both active and passive recreation opportunities is equally important.

Based on the quantity and location of the 19,007 acres of open space housed in Cecil County, whether it be State, Federal, or local, we have successfully met our goal of providing recreation opportunities for all populations and geographic locations of the County.

# F. LAND ACQUISITION AND FACILITY DEVELOPMENT GOAL

	I	Land Acquisition and Facility	y Dev	velopn	ent Recomi	nendation	s				
Projects	Location (area)	Description of Land Preservation and Recreation Recommendations	Tota	imated al Cost ,000's)	Fiscal Year Programmed	Acres to be Acquired	Acquisition		apital lopment	Re	hab
LAND ACQUISITION	N and DEVELOPMEN	T PROJECTS									
Parkland	Northwestern Region of the County	Potential parkland acquisition			2025-2026	40 +/-					
Parkland	Southwestern Region of the County	Potential parkland acquisition			2025-2026	100 +/-					
Acquisition Cost			\$				\$ -	\$	-	\$	-
Facility Cost			\$	-							
Total Cost			\$	-							
FACILITY DEVELOP		<u> </u>									
Calvert Regional Park	Rising Sun/North East	Pickleball Courts	\$	160	2023			\$	160		
Caivert Regional Park	Rising Sun/North East	Sensory Playground Equipment	\$	240	2023			\$	240		
Brantwood Regional Park	Elkton/Chesapeake City	24 x 36 Pavilion	\$	106	2023			\$	106		
Calvert Regional Park	Rising Sun/North East	Restroom Facility	\$	150	2023			\$	150		
Conowingo Park	Conowingo/Port Deposit	Expansion of Playground	\$	50	2023			\$	50		
Elkton High School	Elkton	Stadium Field Renovation	\$	1,100	2023-2024			\$	1,100		
	Rising Sun/North East	Stadium Field Renovation	\$	1,200	2023-2024			\$	1,200		
Icehouse Park	Perryville	Water Trail	\$	350	2024			\$	350		
North East Preserve	North East	Parkland and Trails			2025			T .			
Brantwood Regional Park	Elkton/Chesapeake City	Pickleball Courts	\$	350	2025			\$	350		
TBD	TBD	Ice Rink			2025						
Cecil Arena	Rising Sun/North East	Supplemental indoor multi-use structu	\$	550	2025			\$	550		
Total			\$	4,256		0	\$ -	\$	4,256	\$	-
FACILITY REHABILI	TATION PROJECTS		•				•	•		•	
	North East/ Rising										
Cecil Arena	Sun	Athletic floor replacement	\$	85	2023					\$	85
		-	\$	-						\$	-
Total			\$	85						\$	85
Grand Total			\$	4,341		0	\$ -	\$	4,256	\$	85

# **Proposed Facility Development Projects**

- a. Construction of Pickleball Courts.
- **b.** Construction of Sensory Playgrounds
- c. Installation of Park Pavilions
- d. Construction of Supplemental Indoor Multi Use Building.
- e. Replacement of Athletic Floor Surfacing.
- f. Installation of Park Playgrounds
- g. Feasibility Study Community Ice Rink
- h. Construction of Park Restroom Facility
- i. Completion of the Icehouse Water Trail in the Town of Perryville
- j. Construction of North East Preserve in the Town of North East

#### **Acreage Goals**

Open Space and Parks and Recreation Land Goals in 2017	Type and Specific Location	Acreage Needed	Acreage Acquired
100+ acres of parkland south of the Route 40 corridor.	Former Brantwood Golf Course, Open Space, corner of Williams Road and Rte. 213, Elkton	100+ acres	126 acres
State Parkland	Bohemia River State Park, 4030 Augustine Herman Hwy, Chesapeake City	460	460

With the acquisition of 126 acres at Brantwood Regional Park, Cecil County has met its land acquisition goal set forth in the 2017 LPPRP. The sparce population south of the C & D canal does not justify the need for another large acquisition. The recent addition of 460 +/- acres at Bohemia River State Park, as well as community parks within the municipalities, serve the residents in the southern portion of Cecil County.

Open Space and Parks and Recreation Land Goals in 2022	Type and Specific Location	Acreage Needed	Plan for Meeting Need
N/A	N/A	0	NA

## 1. Other projects

Expanded use of existing school facilities upon renovation or expansion. As new or expanded school facilities are planned, they provide opportunity for the County to provide additional land and recreational facilities. By building larger gymnasiums and/or adding community space, these schools can play an important role in meeting local recreation demand and save money that would otherwise be spent in developing separate recreation facilities. Many other Maryland counties are following this strategy.

#### 2. Trails

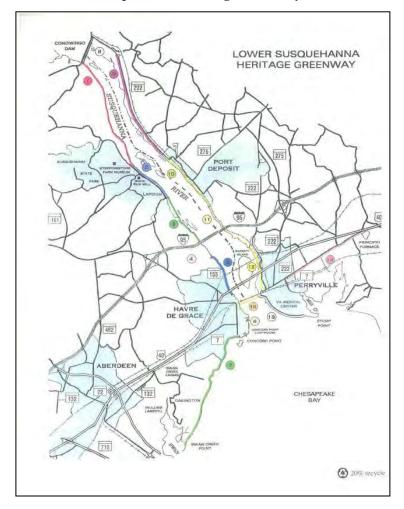
Overall the County has approximately 120 miles of natural trails, but a large portion of these are located in Fair Hill, Elk Neck State Forest, and Elk Neck State Park, and not easily accessible to many residents.

The County is very rural in nature and faces connectivity challenges. Although a countywide trail system providing connectivity to schools and municipalities is welcomed, monetary constraints preclude further mention of such resources for a five-year plan.

- a. Elk Neck Trail. This partially completed 12-mile long nature trail runs from Elk Neck State Forest to Elk Neck State Park. The Elk Neck Trails Association is a non-profit and volunteer effort dedicated to completing the missing four-mile trail segment. This facility is envisioned to be a soft surface trail with approximately one mile of paved surface in the Elk Neck State Forest to be handicapped accessible. The trail is being financed by donations, and volunteers build and maintain trail segments.
- **b. Lower Susquehanna Heritage Greenway Trail.** The Cecil County portion of this trail is approximately 16.5 miles between Perryville and Conowingo.

The Lower Susquehanna Heritage Greenway (LSHG) was approved in 2000 to promote heritage tourism and greenway development in Harford and Cecil counties. Cecil County comprises approximately one-third of the 45,532 acre LSHG.

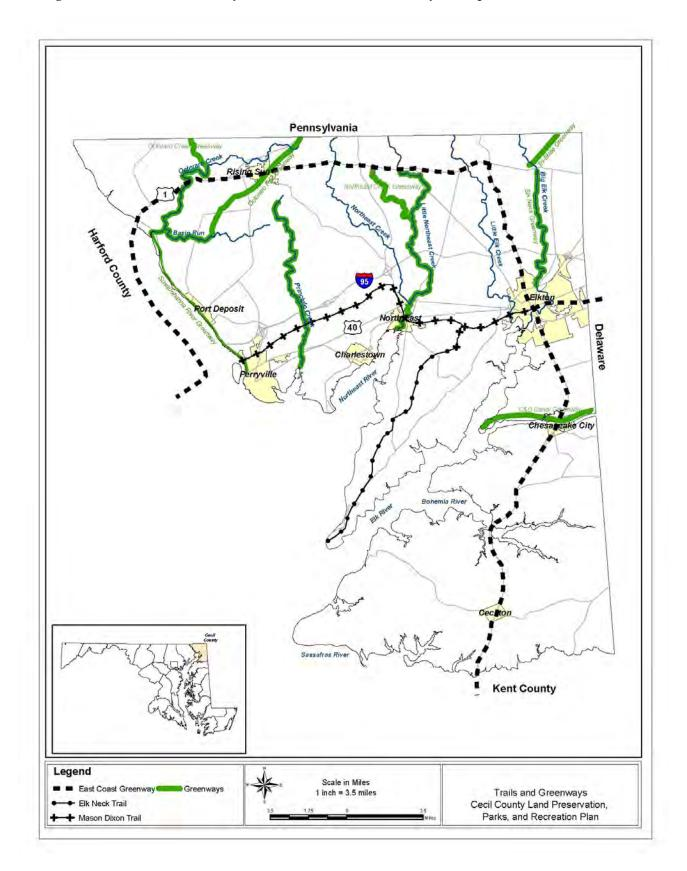
## The Lower Susquehanna Heritage Greenway



The LSHG Plan outlines strategies for enhancing historic, archeological, heritage, cultural, environmental, and recreational resources for the purpose of increasing tourism and compatible economic development that can help improve stewardship and insure long-term preservation and protection of these resources.

In Cecil County, the proposed trail begins at Conowingo Dam and connects the Towns of Port Deposit and Perryville, using both on and offroad trails, before connecting to the last segment leading to Principio Furnace. Pedestrian bridges over the Susquehanna would connect Cecil County with Harford County.

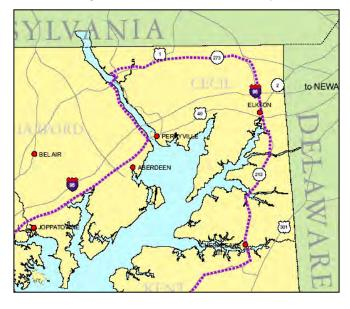
Figure II-8 Cecil County's Recreational Trails/Greenway Concept



East Coast Greenway. The East Coast

Greenway (ECG) is a planned 2,600-milelong trail geared to both bicyclists and hikers that would link the east coast cities from Maine to Florida. Portions of the trail, using existing trails, are complete but a complete designated ECG route does not vet exist. ECG planners hope to use off-road trails to the greatest extent possible and estimate that the trail will be 80 percent complete by 2010. The ECG has two routes in Cecil County, a western shore route and an eastern shore. The west shore route follows Susquehanna Greenway on the Harford County side and enters the County across the Susquehanna River at Conowingo. It then follows US Route 1 north and east to MD 273, before looping south to the Town of Elkton and north into Delaware. The eastern shore route comes up from Kent County and meets the west shore route in Elkton.

Figure II-9 East Coast Greenway



c. Mason Dixon Trail. The Mason-Dixon Trail runs from Pennsylvania to Delaware. The segment in Cecil County is an existing informal 20-mile trail from Perryville to the Elkton area. It is not officially sanctioned and portions of it follow an easement owned by AT&T. Although some easements exist along the trail route, the trail is not identified as a greenway in the Comprehensive Plan. Any pursuit of this trail will require resolving issues related to access, use, and maintenance with the utility owner and other property owners.

### 3. Funding

Although the County has supported funding for Recreation and Parks since FY2006, continued growth will require a greater investment to meet service area demands. The County primarily relies on State POS funding and provides limited matching funds for C.I.P. projects. The Department's operating budget is approximately .05% of the county's overall budget. With Parks and Recreation Department revenues from 2021 exceeding \$600,000 (to the general fund) it is obvious there is a positive return on investment.

Proposals shown for the 2022-2027 timeframe will most likely be funded by POS and County funds. The established 501c3 will assist in park beautification and youth scholarship endeavors.

The County's growing population is also creating demand for expanded/renovated and new schools. A new Technical High school was purchased and opened in FY2015. This site is not expected to add any recreation lands to the County's Park land inventory. More important, however, is the potential that school expansions and renovations can add additional indoor recreational facilities to help ease demand. There are 2 schools in the Cecil County Public School's list of "Potential Mid-Range Projects" proposed for construction. These facilities will create a major draw on the County's capital budget reducing available funding for other areas such as recreation. A positive aspect, however, is the potential to create new school recreation facilities that can also serve public recreation needs. Economies of scale could be realized by leveraging County Recreation and Park funds with educational funding to implement a coordinated park/school concept, as many counties are now doing.

Cecil County will continue to rely on the POS annual allocation for all development projects.

## 4. Organization and Staffing

Since the development of the 2005 LPPRP, a Department of Parks and Recreation was established that now consists of 13 full time employees and 50 part time staff and volunteers. The Department is responsible for implementation, oversight, facilitation and evaluation of the County's programs, facilities, and properties. The 2017 LPPRP recommended the following goal which has been incorporated into this LPPRP (see Section A,1.b.):

#### Create a leadership role for the County in the overall organization of recreation in Cecil County.

The plan noted that because coordination is needed countywide, county government is the only body that can truly fulfill this role. To implement this goal the following actions were taken.

- Part-time staff have been added to meet programming and service delivery needs.
- An M.O.U has been completed with the school system.
- New programs have been added and inherited from other service providers.
- A 501 board has been established to help provide scholarships, implement special interest programs and provide grass roots advocacy.

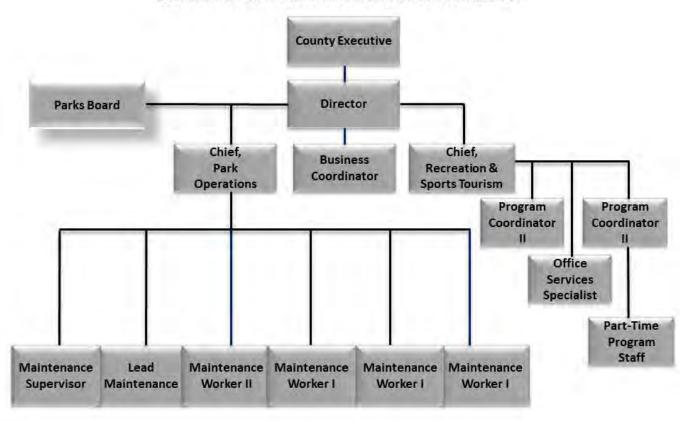
Define the role of the Parks and Recreation Board within the organizational structure. The Board's primary function is to assist staff with implementing policies and procedures, CIP development, County project oversight and grass roots advocacy.

Additional roles are being explored.

• Provide additional staff for continued growth and to meet County wide Recreation demand/needs.

Since the 2017 LPPRP, 5 full-time positions have been added. As County programs, parks, services, and sports tourism demands increase, the need for additional staff will be required.

# CECIL COUNTY DEPARTMENT OF PARKS AND RECREATION



## G. PUBLIC PARTICIPATION

Public participation in preparation of the LPPRP. Parks Board meetings are open to the public and are held on the third Tuesday of the month. The Friends of Cecil County Parks and Recreation also hold public meetings on the first Wednesday of the month. Historically, Cecil County residents do not attend public meetings. A Citizen Roundtable was held in March of 2020 where participants voiced their opinions on what park amenities and features are important to them and their familes. The needs and wants of residents are most often voiced through phone calls, communications with Parks Board members, public officials, staff, and social media.

## **Public Participation Summary**

Invitees	Summary of Participation	Date	Comments
Citizen Roundtable	100 + citizens	March 2020	Participants voiced opinions on amenities and features that are important to them and their families
Parks & Recreation Planning and Zoning Office	Reviewed document and made updates to text, charts, and graphs.	March 2021	Sent to Planning and Zoning office for review and update of documents.
Board of Parks & Recreation and Friends of CCPR	Planned	Monthly Public Meeting	Limited public input
All Cecil County Municipalities	Contacted 8 municipalities and survey completed.	May/June 2021	Surveys attached in Appendix B.
Parks and Recreation Planning and Zoning Office	Planned after DNR review of Draft	December 2022	Review and response to agency comments.
County Executive	Final Review		

The department held 2 meetings per month throughout the year whereby the public was given an opportunity to comment on current offerings and deficiencies, as well as make future request known.

# **H. SUMMATION**

In 2006 Cecil County adopted a new vision of building safe, healthy, and active communities for its residents. From this vision the Department of Parks and Recreation was conceived and the mission of enhancing the quality of life in Cecil County was launched. A county that invested very little in providing the services, programs, facilities, and open spaces that are required for successful, healthy, and enjoyable living, initiated a new movement. A monetary commitment was made to hire staff, acquire open space, renovate outdated improvements, construct parks, develop programming, and create partnerships. The dividend on investment has been unparalleled.

Since 2017, the County Department of Parks and Recreation has acquired an additional 150 acres of open space, expanded the Elk River DMP, completed phase 3 of Calvert Regional Park, installed 3 synthetic turf fields at county high schools, renovated Conowingo Park and the Cecil Sports Complex, erected a playground in Brantwood Regional, increased program offerings to exceed 200 annually, and launched a successful sports tourism campaign. These projects and acquisitions were completed with County and POS funds.

With the Brantwood acquisition the department now provides 97 percent of county residents some form of recreation and open space within 10 miles of their home.

Due to the tremendous growth in the aforementioned areas since 2006 the county has decided to alter its course. Over the next 5 years the department will strive to maintain and enhance its current inventory of recreation assets. Staffing in the Park Operations division will be evaluated to determine the numbers required to maintain the current level of user standards. The departments staffing needs in the programming

division will be evaluated as well. Should support be garnered, positions would be implemented to incorporate a Special Events Coordinator and a Therapeutic Recreation Specialist. With these 2 positions, park resources would be utilized to generate new revenues, attract tourists, and meet demands of an underserved demographic.

The most significant Capital Improvement Projects (C.I.P.) in the county's 5-year plan will be the possible installation of synthetic turf fields in the 2 remaining high schools, development of pickle ball courts, the inclusion of sensory playgrounds, and the construction of an indoor multi use structure. Long range goals should consider the development of an indoor recreation center and the further development of Chesland Park.

The Parks and Recreation Department takes tremendous pride in its public open space, facilities, and program offerings. These resources are utilized not only to enhance the quality of life for current residents, but to attract potential new homeowners and visitors alike. Safe, healthy, and active communities foster an environment of unity, pride, and stability. Through rentals, programs, and sports tourism events the department has, and should continue to create jobs and generate supplemental revenues into the foreseeable future. Success will be contingent upon end user demand, grass roots advocacy, current/new partnerships, political leadership, and a dedicated staff.

# **Chapter III Framework**

# A. Physical Characteristics

#### 1. Location

Cecil County is located at the north end of the Chesapeake Bay and extends easterly from the Susquehanna River, following borders with the States of Pennsylvania and Delaware, to the Sassafras River on the south (Figure III-1). The County's 350 square mile land area is shaped by several peninsulas formed by the Northeast, Elk, Bohemia, and Sassafras Rivers. Major north/south access is via I-95, US 40 and US 1 on the western shore, and MD 213 on the eastern shore.

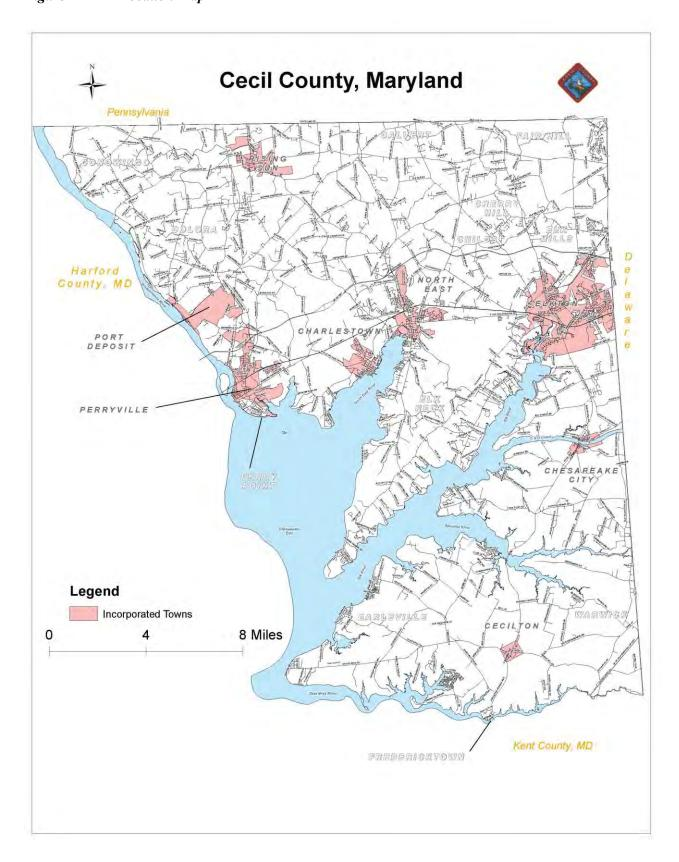
### 2. Land Cover

The most recent physical land use / land cover data released by the Maryland Department of Planning was issued in 2010. Said dataset divides Cecil County into the following categories:

Table III-1 Cecil County Physical Land Use (2010, MDP)

Land Use Type	Acres	Percent
Residential (low, medium, and high densities)	26,724	9.8%
Large lot subdivision (agriculture and forest)	13,987	5.1%
Commercial	2,983	1.1%
Industrial	1,825	0.70%
Institutional	2,503	0.93%
Extractive	1,849	0.68%
Open Urban Land	1,309	0.48%
Cropland	80,000	29.6%
Pasture	2,254	0.83%
Orchards and vineyards	1,200	0.44%
Feeding operations	500	0.18%
Agricultural buildings and facilities	1,303	0.48%
Row and garden crops	367	0.14%
Forest (deciduous, evergreen, and mixed)	78,118	28.9%
Brush	3,207	1.19%
Water and Wetlands	50,419	18.65%
Bare Ground	955	0.35%
Transportation	885	0.32%
Total	270,388	100%

Figure III-1 Location Map



As shown in Table III-1 and Figure III-2, resource lands (agriculture, forest, extractive, and water/wetland land uses) accounted for 81% of Cecil County's total acreage in 2010.

In 2016 and 2020, the Chesapeake Conservancy developed physical land use / land cover datasets for the State of Maryland. As of this writing (March 2021), the 2020 dataset has yet to be released. While its land cover / land use categories unfortunately differ from those of the 2010 MDP study (thus making direct comparisons difficult), the 2016 Chesapeake Conservancy dataset divides Cecil County into the following categories:

Table III-2 Cecil County Physical Land Use (2016, Chesapeake Conservancy)

Land Use Type	Acres	Percent
Tree canopy and forest	104,779	39.6%
Low vegetation and shrubland	100,605	38%
Water and Wetlands	44,750	16.9%
Impervious structures, surfaces, and roads	13,335	5%
Barren	1,259	0.5%
Total	264,728	100%

Compared to the 2010 MDP data (28.9%), the 2016 Chesapeake Conservancy data (39.6%) appears to overestimate the total amount of tree canopy and forest in Cecil County. Conversely, the 2016 data appears to underestimate the amount of water and wetlands (16.9%) compared to the 2010 data (18.65%).

Again, direct comparisons between the 2010 and 2016 datasets are difficult due to differences in methodology and study approach. Assuming that the 2020 Chesapeake Conservancy data (when released) has the same land use categories as the 2016 Chesapeake Conservancy data, comparisons will be possible in the future.

Figure III-3 visually depicts the land use categories from the 2016 Chesapeake Conservancy dataset.

Figure III-2 Physical Land Use – 2010 MDP data

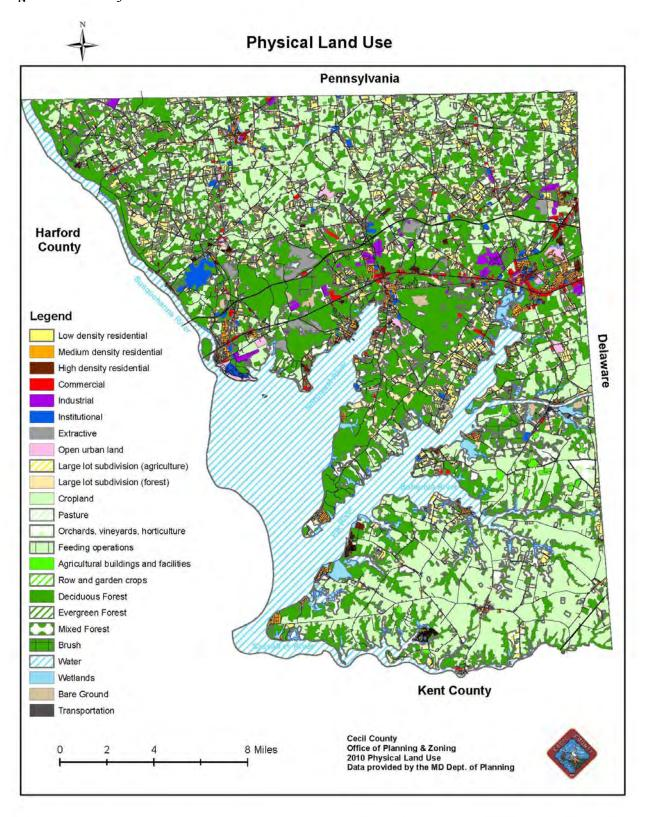
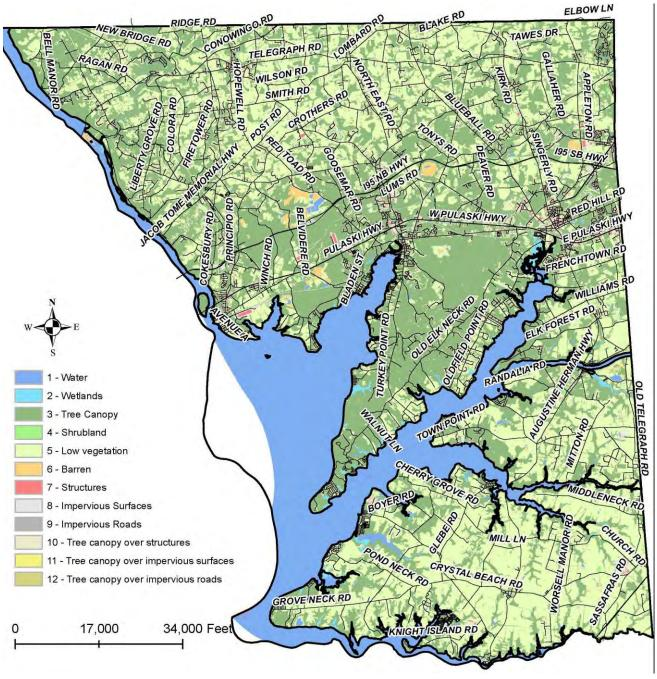


Figure III-3 Physical Land Use / Land Cover - 2016 Chesapeake Conservancy data



#### 3. Natural Resources

Environmentally sensitive areas occur throughout Cecil County, including floodplains, streams and their buffers, the Chesapeake Bay Critical Area, wetlands, and steep slopes (Figure III-4).

Cecil County's five major rivers (the Susquehanna, Northeast, Elk, Bohemia and Sassafras) and their tributaries form a series of peninsulas (also known as "necks") that contribute to the extensive shoreline of the Chesapeake Bay. Approximately 29,685 acres (12%) of the county is in the Chesapeake Bay Critical Area which adjoins the shorelines generally to the head of tide. There are twelve major (8 digit) watersheds in the County (Table III-3 and Figure III-4(b)).

Table III-3 Major Watersheds

	Watershed	Acres
Number	Name	
02120203	Octoraro Creek	22,196
02130609	Furnace Bay	13,623
02130608	Northeast River	40,377
02130605	Little Elk Creek	15,670
02130606	Big Elk Creek	10,933
02130603	Upper Elk River	19,872
02130601	Lower Elk River	25,388
02130604	Back Creek	8,729
02130602	Bohemia River	26,502
02130610	Sassafras River	48,326
02120201	Lower Susquehanna River	19,885
02120204	Conowingo Dam Susquehanna River	11,676
Total		263,177

Note: Acres for watersheds are for the entire watershed, which may include portions of other counties. Therefore the total acreage differs from total land areas shown in Tables III-1 and III-2. For example, the Lower Susquehanna River and Conowingo Dam Susquehanna River watersheds drain portions of Harford County.

### a. Topography

Cecil County is divided into two major physiographic regions along the Fall Line, which lies just north of the I-95/US 40 corridor.

The southern two-thirds of the County are in the Atlantic Coastal Plain. Generally this land shows little relief; its streams are small and sluggish and marshes and wetland areas are common. Underlying sediments are easily eroded, and wave action from the Chesapeake Bay, in addition to surface runoff, have created local areas of steep slopes and bluffs from 20 to nearly 100 feet in height.

Figure III-4 Selected Natural Resources

# Chesapeake Bay Critical Area

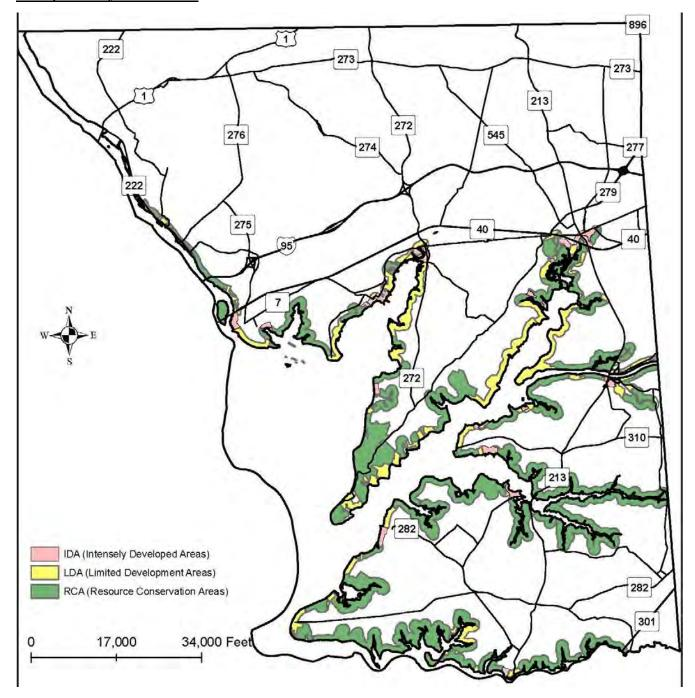


Figure III-4(b) Selected Natural Resources

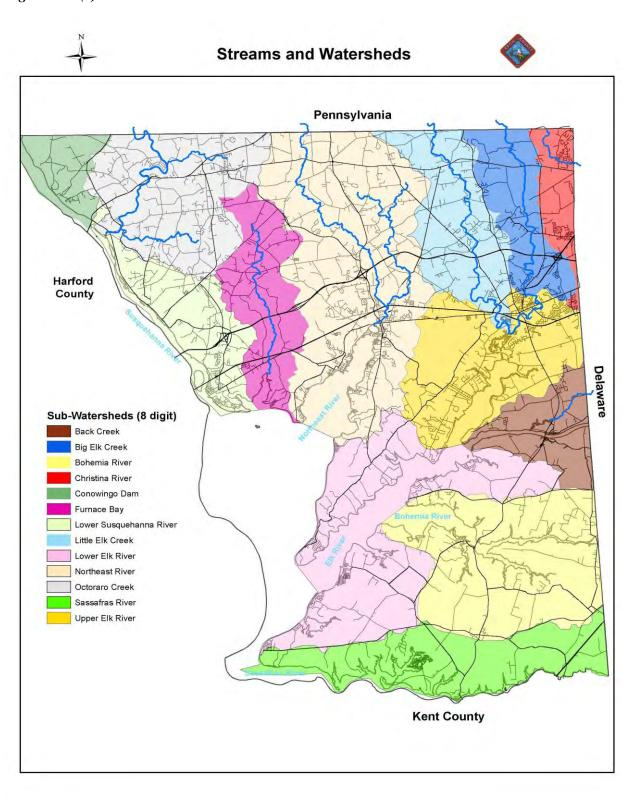


Figure III-4(c) Selected Natural Resources

# 100 Year Floodplain

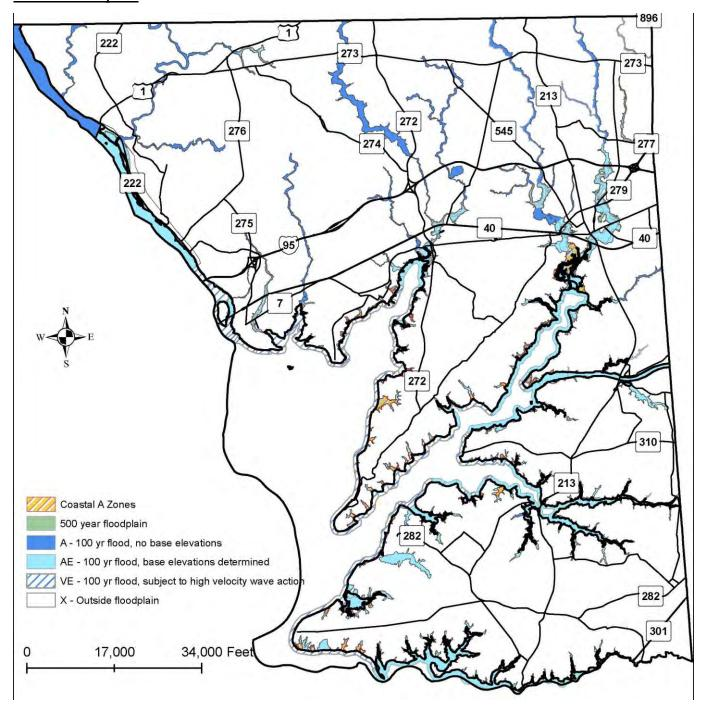
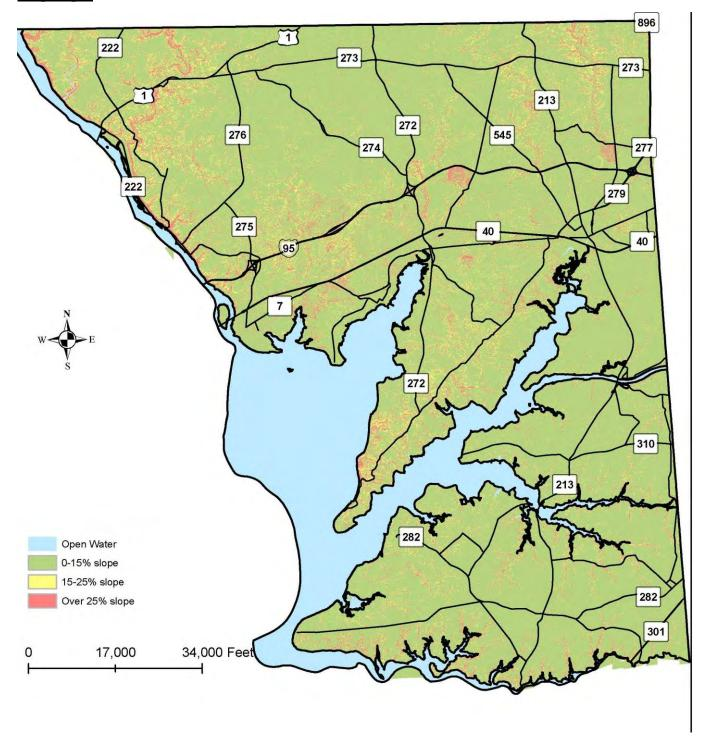


Figure III-4(d) Selected Natural Resources

<u>Steep Slopes</u>



The northern third of Cecil County lies within the eastern Piedmont, and is characterized by an uneven, hilly terrain punctuated by small-scale gorges, cliffs, and ridges. The northeastern portion of the County is moderately hilly, with the greatest relief provided by the gorges of the major stream valleys. The north-central section of the County is only slightly hilly with wide valleys and large-scale undulations in the terrain. The northwest section of the County provides the most varied topography. Near Port Deposit along the Susquehanna River, for example, are granite cliffs. Further north, the Octoraro and Conowingo Creeks form deep gorges as they flow to the Susquehanna. This region has the highest elevation in the County; 535 feet above sea level near Rock Springs.

### b. Forest Land

As noted in Table III-2, 39.6% of the County was forested in 2016. Forested areas occur throughout the County, including several large contiguous blocks in the Elk Neck peninsula that are in public ownership; Elk Neck State Forest and Elk Neck State Park. Another large forested area is located between the Towns of Perryville and North East along the I-95/US40 corridor.

# c. Floodplains and Streams

As defined by the Cecil County Zoning Ordinance, floodplains are "lands typically adjacent to a body of water with ground surface elevations that are inundated by the base flood (the 100 year frequency flood event as indicated on the most recent flood insurance study)." Cecil County has both tidal and non-tidal floodplains. The 100-year floodplain is shown in Figure III-4(c). Most non-tidal flooding occurs in August and September as a result of high intensity rainfall from hurricanes, tropical storms, and severe thunderstorms. Most tidal flooding is attributed to tidal surges and high coastal waters due to strong winds also associated with such storms.

# d. Significant Habitat Areas

The Maryland Department of Natural Resources has identified one Natural Heritage Area (NHA) in Cecil County (<a href="https://dnr.maryland.gov/wildlife/Pages/NaturalAreas/Natural-Areas-Statewide-Map.aspx">https://dnr.maryland.gov/wildlife/Pages/NaturalAreas/Natural-Areas-Statewide-Map.aspx</a>). As one of the "best remaining natural areas found within the State," the Plum Creek Natural Heritage Area is designated for special protection, pursuant to state rare, threatened and endangered species regulations for plants or wildlife. Located in and around the Elk Neck State Forest, the Plum Creek Natural Heritage Area (<a href="https://dnr.maryland.gov/wildlife/Pages/NaturalAreas/Central/Plum-Creek.aspx">https://dnr.maryland.gov/wildlife/Pages/NaturalAreas/Central/Plum-Creek.aspx</a>) contains a fire dependent pitch pine ecosystem with seepage wetlands and vernal pools.

# **B.** Demographic Characteristics

In 2010 United States Census found Cecil County's population to be 101,108 persons. As of this writing (March 2021), data from the 2020 U.S. Census has yet to be released.

December 2020 population projections prepared by the Maryland Department of Planning (<a href="https://planning.maryland.gov/MSDC/Pages/s3\_projection.aspx">https://planning.maryland.gov/MSDC/Pages/s3\_projection.aspx</a>) estimate the County's population at 103,100 persons, a 1.97% increase over the 2010 population.

Table III-4 contains population projections, in five year increments, through the year 2045.

Table III-4 Population Projections for Cecil County, Maryland

Year	Population	% change from 2020 population
2020	103,100	-
2025	106,100	2.9%
2030	112,050	8.7%
2035	119,200	15.6%
2040	125,450	21.7%
2045	131,550	27.6%

Source: Maryland Department of Planning, State Data Center

The 2045 population is projected to be 131,550, a 27.6% increase over the 2020 population. The projected growth reflects the central location and attractiveness of Cecil County along the I-95/US 40 corridor, its relative affordability, and its proximity to Pennsylvania and Delaware.

County and town population change between 2010 and 2019 is shown in Table III-5. In 2010, 70 percent of County residents lived in unincorporated areas and 30 percent lived in the eight municipalities. This percentage remained more or less constant in 2019, as the towns maintained their share of total county population.

Table III-5 County and Town Population, 2010 and 2019

	20	10	20	Change from 2010 to 2020	
	Population	% of County Total	Population	% of County Total	Number
Cecilton	663	1%	670	0.65%	7
Charlestown	1,183	1%	1,196	1.16%	13
Chesapeake City	673	1%	691	0.67%	8
Elkton	15,443	15%	15,622	15.19%	179
North East	3,572	4%	3,642	3.54%	70
Perryville	4,361	4%	4,419	4.29%	58
Port Deposit	653	1%	763	0.74%	110
Rising Sun	2,781	3%	2,781	2.7%	0
All Towns	29,329	30%	29,784	28.96%	455
Unincorporated Area	71,779	70%	73,071	71.04%	1,292
Cecil County Total	101,108	100%	102,855	100%	1,747

Source: U.S. Census Bureau (2010 data) and Maryland Dept. of Planning (2019 data)

Cecil County's age distribution is projected to change slightly through 2045 (Table III-6). The population age 19 and under is projected to increase by approximately 9,454 persons, but said age group will only post a modest 2.1% increase compared to the overall County population. The "middle ages" of 20-64 years old will see a decline, from 59.7% to 52.3% of the population. Posting the largest (5.3%) gain, the number of persons over age 65 will increase significantly. Specific impacts of this change in age demographics on land preservation and parks and recreation programming remain to be seen.

Table III-6 Population Projections by Age for Cecil County

Age	2020	% 2020	2035	% 2035	2045	% 2045
0-19	24,451	23.7%	28,041	23.5%	33,905	25.8%
20-64	61,511	59.7%	63,667	53.4%	68,889	52.3%
65+	17,136	16.6%	27,496	23.1%	28,755	21.9%
Totals	103,098		119,204		131,549	

Source: December 2020 population projections by the Maryland Department of Planning. https://planning.maryland.gov/MSDC/Pages/s3 projection.aspx

# C. Comprehensive Plan Framework

The Cecil County Comprehensive Plan adopted by the Board of County Commissioners on April 13, 2010 provides the policy framework for land use management policies and decisions. The Comprehensive Plan contains several goals related to agriculture and the protection of natural resources and, to a lesser extent, parks and recreation. The plan also contains performance standards and guidelines intended to prevent conflicts between land uses, protect natural resources, and manage stormwater quality.

Implementation of the 2010 Comprehensive Plan occurs primarily via the County's Zoning Ordinance and Subdivision Regulations.

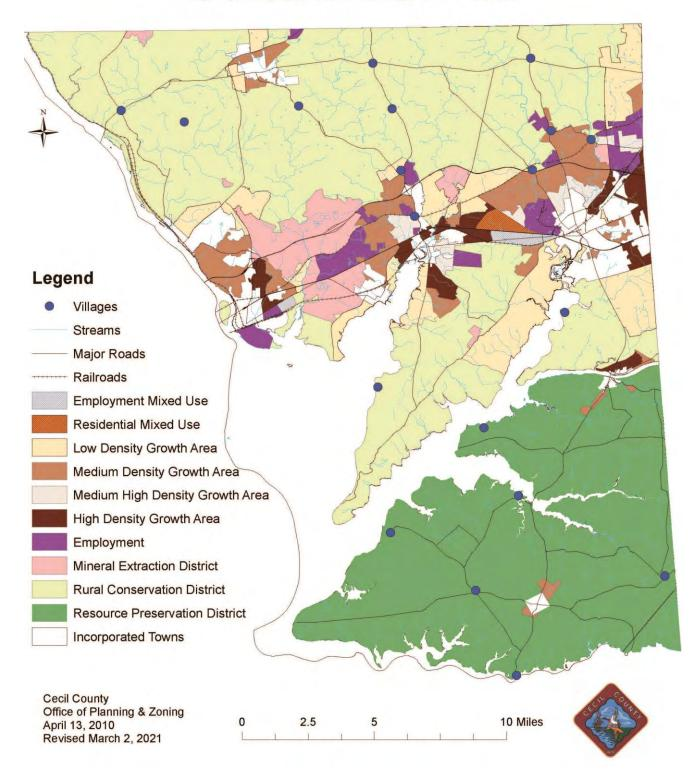
# **General Planning Strategy and Context**

The Comprehensive Plan divides the county into eleven land use districts as the basis for directing growth and development, infrastructure investment, and community enhancements. Under the plan, future growth is directed primarily to the Employment Mixed Use, Residential Mixed Use, Low Density Growth Area, Medium Density Growth Area, Medium High Density Growth Area, High Density Growth Area, and Employment districts (Figure III-5). Other Comprehensive Plan policies are intended to preserve open spaces, rural character and agricultural activities. The County's general land use planning framework and strategy has four basic elements:

1. Encourage intensive development within designated Growth Areas. The growth areas around the Towns of Elkton, North East, Perryville and Port Deposit are intended for high density development supported by available or planned water and sanitary sewer infrastructure. Smaller sized growth areas around Rising Sun, Chesapeake City and Cecilton are intended to be served by water and sanitary sewer infrastructure to serve new development that is compatible with each town's existing character. The growth areas are to be defined by surrounding farm and forest lands which complement the surrounding rural character and function as a transition between developed enclaves and rural areas. By concentrating growth in these areas, Cecil County's strategy is to relieve development pressure in the rural districts where public water and sewer is not planned and to discourage other significant public facility investment.

Figure III-5 Cecil County Comprehensive Plan Map

# CECIL COUNTY LAND USE MAP 2010 COMPREHENSIVE PLAN



- 2. Provide opportunities for development in historically settled areas outside of the Growth Areas. This is accomplished by designating Village Districts to protect the character of the County's historic villages by separating them from surrounding rural or developed areas. Villages are classified into two categories: crossroad villages and waterfront villages. Crossroad villages are located at intersections of existing historic roads, and waterfront villages are located along the shorelines of the Chesapeake Bay and its tributaries. The Comprehensive Plan recognizes 19 villages, and the villages make up less than one percent of the County's land area, approximately 1,600 acres.
- 3. Protect rural character by designating Rural Conservation Districts and a Resource Protection District. This strategy encourages agricultural and forest resource protection while discouraging development of rural areas. The Rural Conservation District (RCD) generally encompasses agricultural areas north of the Chesapeake and Delaware Canal and also includes much of the Elk Neck area south of the Town of North East. The RCD comprises approximately 43 percent of the County's land area. The primary purpose of this District is to maintain the rural character of the County by encouraging agricultural and forestry uses.

The Resource Protection District (RPD) encompasses most areas south of the Chesapeake and Delaware Canal except for Chesapeake City, Cecilton, and some small village districts. The RPD covers about 28 percent of the County's land area. The primary purpose of the RPD is to encourage retention of agricultural land and agricultural related activities and to support the County's agricultural economy. These areas are intended to be protected through zoning, the Transfer of Development Rights (TDR) program, and various land preservation programs.

4. **Protect environmentally sensitive resources in all areas of the County.** This strategy relies on regulatory controls to protect sensitive resource lands such as floodplains, wetlands, steep slopes, and forest land. The Comprehensive Plan provides performance standards and guidelines to protect sensitive lands and natural resources. These standards are implemented through the zoning ordinance and subdivision regulations.

### **Designated Conservation Areas**

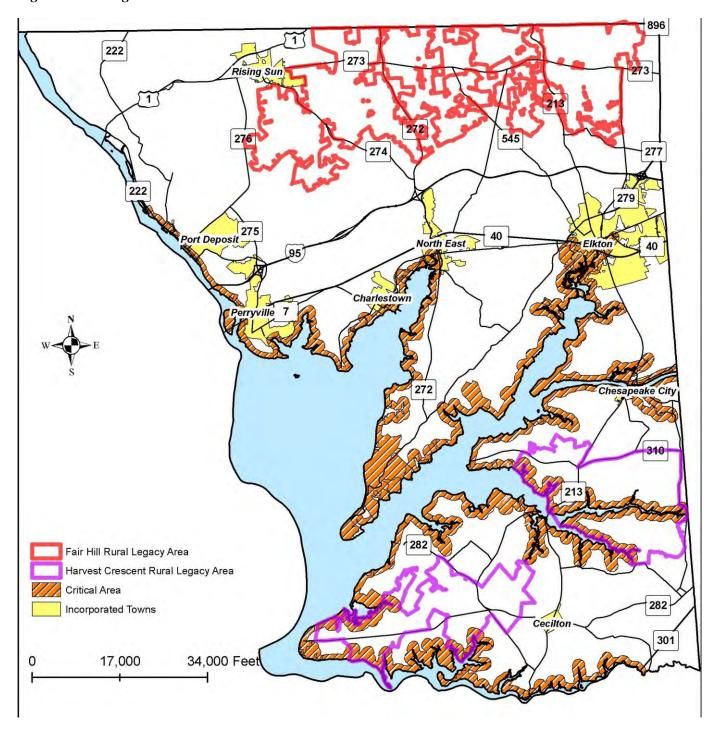
Figure III-6 shows Cecil County's designated conservation areas. These are the Fair Hill Rural Legacy Area and the Harvest Crescent (formerly Sassafras) Rural Legacy Area. Rural Legacy is a community driven program that leads to designation of large, contiguous blocks of rural lands, including agricultural, natural, cultural, and forestry resources after specific criteria are met. In rural legacy areas, land conservation is emphasized through the encouragement of fee-simple and easement purchases of land for permanent conservation. The Fair Hill RLA encompasses 27,307 acres, and the Harvest Crescent RLA contains 20,415 acres.

The Harvest Crescent RLA is part of a larger rural legacy area known as the mid-shore Agricultural Security Corridor. The purpose of this RLA is to focus local, regional, and national efforts on one of the largest contiguous blocks of highly productive farmland in the rapidly developing mid-Atlantic region.

The Fair Hill RLA is one of the County's most productive and economically important agricultural areas and much of it is under various forms of protection. The goal for the RLA is to improve water quality in the Big and Little Elk Creek watersheds while buffering and expanding the state-owned Fair Hill Natural Resource Management Area.

The Chesapeake Bay Critical Area contains approximately 29,685 acres of sensitive shoreline and streams, and it is subject to regulatory controls regarding land use, development, and natural resource disturbance in the County's zoning ordinance and subdivision regulations.

Figure III-6 Designated Conservation Areas



### **Chapter IV - Agricultural Land Preservation**

### Introduction

Resource lands are the dominant land use in Cecil County as 76 percent of land is comprised of agriculture, forest, & wetland uses<sup>1</sup>. The growth of Cecil County since the first European settlers arrived in 1608 has been based on the products derived from these land uses. Even today, agriculture is the County's largest industry, generating \$136.8 million dollars annually<sup>2</sup>. Cecil County has planned for preserving farmland since the adoption of its first Master Development Plan in 1962. Said plan states "...agricultural land and open space should be preserved through zoning for only farms and recreational uses in certain areas." Thus, Cecil County has been, and continues to be, committed to the agricultural industry and planning for its future protection and success.

The location of the county's major agricultural areas are:

- Northern A large area bounded by the Susquehanna River to the west; Interstate 95 to the south until it intersects with Maryland Route 213; Route 213 then serves as a part of the southeastern boundary through, but not including, the village of Cherry Hill; then leaving Cherry Hill and following Elk Mills and Brewster Bridge Roads south to Appleton Road; then following Appleton Road as the eastern boundary through and including the Fair Hill Natural Resources Management Area (Fair Hill NRMA). The Pennsylvania border serves as the northern agricultural area's northern boundary.
- Southern A large area bounded by the Chesapeake and Delaware (C & D) Canal to the north; the Elk River to the west; the Sassafras River to the south; and the Delaware border to the east. Excluded from this area are the Town of Cecilton and the southern half of the Town of Chesapeake City.
- Elk Neck Peninsula A large area south of the towns of North East and Elkton bounded by the Elk & North East Rivers.

In the County's current Comprehensive Plan all rural areas north of the C & D Canal, including the Northern and Elk Neck Peninsula areas, are in the Rural Conservation land use District (RCD). The RCD is intended to encourage the retention of agricultural and forestry uses to support the County's agricultural industry. Low density residential development is permitted in order to maintain the rural character of this area of the County. The areas south of the C & D Canal are in the Resource Protection land use District (RPD). The RPD is intended to encourage the retention of agricultural land and agricultural-related activities to support the County's agricultural industry. Very low residential development is permitted to maintain rural character.

The USDA Census of Agriculture defines a farm as "any place from which \$1,000 or more of agricultural products were produced and sold, or normally would have been sold, in the census year." The 2017 Census of Agriculture counted 73,793 acres of farmland in Cecil County. Compared to the

<sup>&</sup>lt;sup>1</sup> Source: Table 3-1 - Cecil County Comprehensive Plan - Adopted April 13, 2010

<sup>&</sup>lt;sup>2</sup> Source: 2017 Census of Agriculture

previous Census of Agriculture, this represents a decrease of 3.75% (from 76,667 acres). Other than the "Market Value of Agricultural Products Sold" in Cecil County increasing to \$136.8 million from \$113.8 million, the 2017 Census of Agriculture indicates that farming is on a decline in Cecil County.

The purpose of this chapter includes the following:

- 1) To review the goals and objectives of the State and County's goals for agricultural land preservation;
- 2) To identify where the goals are common, complementary, or simply different;
- 3) To evaluate the ability of implementation programs and funding sources to achieve goals and objectives; and
- 4) To identify and recommend to State and County legislatures and governing bodies changes needed to overcome shortcomings, achieve goals, and ultimately ensure a good return on public investment.

To address these issues, this chapter will be divided into the following four sections:

- A. Goals
- B. Current Plan Implementation
- C. Evaluation of the Implementation Program, and
- D. Strategy for Future Program Development

### A. Goals

### 1. State Goals

There are a variety of easement acquisition programs that invest in agricultural land preservation. They include the Maryland Agricultural Land Preservation Foundation (MALPF), the Rural Legacy program, the Maryland Environmental Trust, and the Forest Legacy program. Each program and associated funding source has its own specific goals articulated in enabling legislation or in supporting program statements.

In addition, the Maryland General Assembly passed a resolution in 2002 establishing a statewide goal to preserve approximately 1,030,000 acres of productive agricultural land by 2020. In 2021, the Maryland General Assembly passed a bill to extend that deadline to 2030, include acres preserved through the Maryland Environmental Trust as contributing towards the goal, and establish the goal in statute, effective October 1, 2021. The resolution recognized the importance of protecting productive agricultural land through the combined efforts of State, County, and non-profit easement acquisition programs. The expectation behind the 1.03 million acre goal is that it will provide a long-term frame of reference for funding and improving land preservation efforts by State and County governments.

Overall, the state's goals for agricultural land preservation are:

 Permanently preserve agricultural land capable of supporting a reasonable diversity of agricultural production;

- Protect natural, forest, and historic resources associated with the rural character of Maryland's farmland;
- Concentrate preserved land, to the greatest degree possible, in large, relatively contiguous blocks to effectively support long-term protection of resources and resource based industries;
- Limit the intrusion of development and its impacts on rural resources and resource-based industries;
- Ensure good return on public investment by concentrating state agricultural land preservation funds in areas where the investment is reasonably well supported by both local investment and land use management programs; and
- Work with local governments to achieve the following:
  - Establish preservation areas, goals, and strategies through local comprehensive planning processes that address and complement state goals;
  - Develop, in each area designated for preservation, a shared understanding of goals and the strategy to achieve them among rural landowners, the public-at-large, and state and local government officials;
  - Protect the equity interests of rural landowners in preservation areas by ensuring public commitment and investment in preservation through easement acquisition and incentive programs.
  - O Use local land use management authority effectively to protect public investment in preservation by managing development in rural preservation areas; and
  - Establish effective measures to support profitable agriculture, including assistance in production, marketing, and the practice of stewardship, so that farming remains a desirable way of life for both the farmer and public at large.

# 2. County Goals

Cecil County's land preservation goals recur throughout a variety of adopted planning documents including the 2010 Cecil County Comprehensive Plan, the agricultural zoning included in the 2011 Cecil County Zoning Ordinance, and the 2014 Cecil County Strategic Plan.

Cecil County Comprehensive Plan - April 2010

Agricultural protection is discussed in chapters 3 and 7 of the Cecil County Comprehensive Plan. Two rural areas, Rural Conservation and Resource Protection, are established in the land use chapter. The Rural Conservation district (located north of I-95 but including the Elk Neck peninsula) seeks to maintain the rural character of the area and allow very low density development (1 du/10 ac). The Resource Protection District (located south of the C&D Canal), seeks to protect agriculture and has the most restrictive zoning at 1du/20acres. The plan notes that the biggest challenge to agriculture related economic development is generational. Specifically, younger members of farm families are generally less interested in farming and are attracted to more lucrative opportunities found in metropolitan areas. The

Priority Preservation Area (PPA) map contained in Chapter 7 of the Comprehensive Plan is included as an interim map with plans for further refinement. The map places most of the RCD and RPD districts, which the exception of portions of the Rural Legacy Areas, into the interim PPA.

### Chapter 3 of the County Comprehensive Plan (Land Use)

Chapter 3 of the 2010 Comprehensive Plan discusses the county's rural areas in depth, noting that they make up approximately 71 percent of the County. The County intends for these areas to remain rural for the agricultural and other natural resources within them to remain viable and economically productive. The County will continue to support the permanent preservation of these areas via the County's purchase of development rights program, transfer of development rights program, or by supporting easement acquisitions by government agencies and private organizations.

Chapter 3 describes the two major land use categories with their current conditions and envisioned future. The Rural Conservation District (RCD) is intended to encourage the retention of agricultural land and support the County's agricultural industry. A very low residential development density, one dwelling unit per ten acres, is permitted in the RCD to maintain the area's rural character. The Resource Protection District (RPD) is intended to retain agricultural land and agricultural-related activities and to support the County's agricultural industry. A restrictive residential development density, one dwelling unit per twenty acres, is permitted in the RPD to maintain the rural character of this area.

The discussion in Chapter 3 continues by describing mechanisms to maintain community character in rural areas through clustering residential development, protecting open spaces, creating an effective Transfer of Development Rights (TDR) program, and protecting private property rights. As stated in the plan, "... it has been the goal of the County to balance the need to manage growth with the rights of private property owners. Although achieving such as balance is a challenge, this plans seeks to protect property rights to the extent possible as it address the County's need to manage future residential, commercial, and industrial growth for the County's overall benefit."

The goals applicable to agricultural land preservation include:

- Incentivize development within Growth Areas;
- Discourage development outside of Growth Areas;
- Encourage the conservation of agricultural and forested lands;
- Encourage sustainable agribusiness and other natural resource based industries;
- Maintain the equity value of agricultural land;
- Maintain the rural character of the County; and
- Protect private property rights.

The policies and actions applicable to agricultural land preservation include:

• Review the Transfer of Development Rights (TDR) program, including the sending and receiving rates, to incentivize its use to the greatest degree possible; and

 Continue to use all means to preserve land in the rural areas for agricultural and natural resource pursuits.

### Chapter 7 of the County Comprehensive Plan (Sensitive Areas)

This chapter includes: discussion of sensitive areas such as agricultural and forestland, the County's preservation acreage goals (discussed later), and the Priority Preservation Areas (PPAs). PPAs can include forestland being preserved for its environmental values. In these areas, the emphasis is on forest conservation rather than silvaculture.

Cecil County has three distinct unrefined placeholder PPAs; the Northern, the Elk Neck, and the Southern. In total, these three PPAs cover approximately 125,800 acres, or 57% of Cecil County. The total preservation goal of these three areas is approximately 79,000, which represents 80% of the undeveloped lands within the designated PPAs. Currently, approximately 43,000 of those acres are not yet protected. The preservation goal of the PPAs (79,000 acres) exceeds the County's current agricultural preservation goal (55,000 acres). The County is currently working on refining the PPAs as recommended by the 2010 Cecil County Comprehensive Plan.

The goals applicable to agricultural land preservation include:

- Protect 80% of the remaining undeveloped land in the designated Priority Preservation Area; and
- Conserve agricultural and forest resource land, with special focus on the County's Priority Preservation Area.

The applicable policies and actions include:

- Refine the Priority Preservation Area map and acreage goals as part of the recertification of the County's agricultural land preservation program;
- Review the Transfer of Development Rights (TDR) program. Aggressive use of the TDR program will be critical to preserving the PPA especially in the Rural Conservation District, which has less protective zoning than the Resource Protection District.
- Continue to participate in land preservation programs including the Maryland Agricultural Land Preservation Foundation, Program Open Space, Rural Legacy, Forest Legacy, and those operated by land trusts and other land preservation organizations.
- Continue to fund the County's Purchase of Development Rights (PDR) program and seek to increase funding.
- Consider other types of land preservation, including PDR by parties other than the county or state.

### 2020 Strategic Plan

The Cecil County 2020 Strategic Plan represents the County's vision, mission, values, and priorities for the near future. The Strategic Plan is the overarching framework that drives tactical planning advanced through departments, agencies, and organizations throughout the County. Agricultural preservation is part of the plan in the following goals:

### Infrastructure Priority

<u>Goal 4.1</u> - Promote and use the local, state, federal, and private agricultural land preservation programs to keep farming viable in the County.

Goal 4.4 - Cecil County will implement improvements in infrastructure, consistent with the County Comprehensive Plan, that result in creating an enhanced quality of life for citizens and opportunities for residential and economic development while protecting rural character and the environment.

# **Economic Development Priority**

<u>Goal 5.1</u> - Support efforts to expand the agriculture business sector.

# Fiscal Stability Priority

<u>Goal 2.2</u> - Advance budget strategies that consider the needed support to advance priorities in the County's Strategic Plan.

Goal 4.2 - Provide priority consideration to the funding needs associated with the County's Strategic Plan.

Agricultural Preservation Protection Goals

In September 2000, the Cecil County Board of County Commissioners adopted a resolution that set a goal of preserving 55,000 acres of farmland (25,000 in the RCD and 30,000 in the RPD) by 2025.

In order to facilitate this goal, the County's Agricultural Preservation Advisory Board adopted the following goals and objectives on November 12, 2015 to shape and form the policies on the County's agricultural land preservation programs.

### Mission

Preservation of agricultural lands provides the base for which the economic, environmental, and societal benefits are sustained in Cecil County for current and future generations.

# Goals & Objectives

**Goal I - Preserve a land base for agriculture with the advantageous location relative to the Delmarva Peninsula and Lancaster farming communities.** 

- A. Protect agrarian lands to maintain the agricultural presence for future generations.
- B. Recognizing the strength of agriculture to the economic stability of Cecil County, an investment in land preservation provides the opportunity for agriculture to continue as a top industry.
- C. Maintain the rural character and equity value of land.

# Goal II- Pursue agricultural lands of the highest quality.

- A. Preserve lands with the highest quality soils.
- B. Preserve contiguous acres of farm land.
- C. Maintain proper nutrient management, soil conservation, and water quality.

# Goal III - Safeguard the Cecil County taxpayers' investment.

- A. Acquire a dedicated revenue source that provides consistent funding so that use of taxpayer dollars can be planned, be more efficiently used, and leveraged to obtain other public and private funding sources.
- B. Incentivize landowners to sell development rights in a manner that is fair to both the landowner and taxpayer.
- C. Cultivate resident awareness that protecting agricultural properties keeps property taxes down for all citizens.

# Goal IV - Meet the 55,000 acre agricultural preservation goal by 2025.

- A. Set interim acreage marks for continual assessment of the program's needs.
- B. Setup or refine a secondary program that purchases easements to achieve the acreage goal by 2025.
- C. Encourage and support other active land preservation programs to protect Cecil County agriculture.

### Consistency between County and State Goals

Overall, County and State goals are complementary to each other. The County and State share the goals of preserving lands to support agricultural pursuits, protect rural character, preserve large relatively contiguous blocks of land, limit the intrusion of development, and ensure a good return on public investment.

The State and County have different philosophies on similar goals. The State's goal to "Protect the equity interests of rural landowners in preservation areas by ensuring public commitment and investment in preservation through easement acquisition and incentive programs," and the County's goal of protecting private property rights (as stated in the County's comprehensive plan) initially appear not to conflict. However, it is difficult to reconcile these philosophies with the State's recent legislation and administrative initiatives that have sought to protect farmland by regulation rather than through easement acquisition and incentive programs. The County believes that having a truly voluntary program that incentivizes landowners to place their properties in preservation provides a partnership to accomplish the land preservation goals together. This reinforces the notion that there exists a public commitment to land preservation and that the taxpayers' investment is supported.

### **B.** Current Implementation Program

The implementation program, as defined for purposes of this plan, is comprised of all of the programs and mechanisms currently operating in Cecil County to achieve County and State agricultural land preservation goals.

### 1. Designated Preservation Areas

*Fair Hill Rural Legacy Area* – The FHRLA is located in the northeastern part of Cecil County. Properties within can qualify for preservation easements through the Rural Legacy Program.

<u>Priority Preservation Area</u> – There are three separate areas designated as Priority Preservation Areas on the interim PPA map contained in the County's Comprehensive Plan. These areas consist of over 125,000 acres.

<u>Agricultural Security Corridor – Harvest Crescent Rural Legacy Area</u> – Also known as the Harvest Crescent Rural Legacy Area, this area is located in the southern part of Cecil County. Properties within can qualify for preservation easements through the Rural Legacy Program.

### 2. <u>Easement Acquisition Mechanisms</u>

Maryland Environmental Trust (MET) - Started in 1967, MET is operated by Department of Natural Resources (DNR) staff, but easements are accepted by donation only. MET provides support to smaller land trusts throughout the state. Interested in easements on lands having scenic value, MET's goal is "to conserve, improve, stimulate, and perpetuate the aesthetic, natural, health and welfare, scenic, and cultural qualities of the environment, including, but not limited to land, water, air, wildlife, scenic qualities, [and] open spaces."

**Program Open Space (POS)** - Established in 1969, Program Open Space epitomizes Maryland's long-term commitment to conserving natural resources while providing exceptional outdoor recreation opportunities. POS preserves natural areas for public recreation and wildlife protection across Maryland through the purchase of fee-simple and easement acquisitions. Fee simple purchases are funded by DNR and administered as State Parks, Forests, and Wildlife and Fisheries Management Areas.

Maryland Agricultural Land Preservation Foundation (MALPF) - Started in 1977, MALPF is the most popular agricultural preservation program in Cecil County. Funded through the Maryland Department of Agriculture (MDA), MALPF focuses on preservation of productive agricultural land. Between 2015 and 2020 the average appraisal price for an easement was \$7,136.21 per acre.

### **Land Trusts**

**Eastern Shore Land Conservancy (ESLC)** - ESLC was founded in 1990 as a result of widespread concern that the Eastern Shore's important wildlife habitat and prime farmland were being consumed by sprawling development. The decision was made by the founders to preserve land on Maryland's Eastern Shore in order to keep prime farmland in agriculture, to protect

unique natural areas, and to perpetually monitor those lands to ensure that preservation is permanent. ESLC is a non-profit 501(c)(3) organization. In Cecil County, the ESLC works solely in areas south of the C&D Canal.

Cecil Land Trust (CLT) - Founded in 1999, CLT is a non-profit 501(c)(3) organization that provides assistance to landowners wanting to preserve their properties. Working solely in areas north of the C&D Canal, CLT seeks easements that preserve farmland, woodlands, natural habitat, and historic rural communities in Cecil County.

Rural Legacy Program - Established in 1997, Maryland's Rural Legacy Program provides funding to preserve large, contiguous tracts of land and to enhance natural resource, agricultural, forestry and environmental protection while supporting a sustainable land base for natural resource-based industries. Land conservation investments are targeted to protect the most ecologically valuable properties that most directly impact Chesapeake Bay and local waterway health. This program is funded by DNR. Cecil County has two Rural Legacy Areas.

Fair Hill RLA - The CLT is the sponsor of this area.

Agricultural Security Corridor – Harvest Crescent Rural Legacy Area - The ESLC is the sponsor of this area.

Purchase of Development Rights - Established in 2005 by the Cecil County Board of County Commissioners, the program's purpose is to provide landowners with another option to preserve their land. Its mission is to provide the base through which the economic, environmental, and societal benefits are sustained in Cecil County for current and future generations. Funding, which comes from a portion of the recordation tax, can include up to one million dollars per year, but actual funding levels are subject to County Council budgetary decisions each year.

**Transfer of Development Rights** - There are currently two methods to execute the TDR program:

**TDR** through the development process - A developer seeking extra density in areas of the County where growth is desired (receiving area) will buy development rights from a landowner where preservation is desired (sending area). To incentivize the sending area landowner, they can sell more development rights than what would be permitted if the property was actually subdivided. Similarly, the receiving area developer gains additional density if TDRs are used.

**TDR Bank** - The County may purchase development rights from a sending area landowner to sell, hold, or retire. The receiving area landowner then may buy the development rights from the County for up to 120% of fair market value. Initially planned to be funded through Video Lottery Terminal and Budgetary outlays, the program is envisioned as ultimately being self-sustaining through the acquisition and sale of development rights.

**Preservation District** - Until 2007 enrollment in this program was required in order for a property to be considered for a MALPF easement, but that requirement has since been eliminated. Cecil County Government has continued the program to provide landowners a tax incentive to get into the preservation program. Enrollment shows a commitment by the landowner towards preservation, and studies have shown that preservation districts keep landowners interested in preservation six years longer than those

not in a district. Landowners in this program are provided a 50% property tax credit on their property's land value, and in return, they voluntarily commit not to develop their properties for a minimum of five years. After completion of the five year commitment, landowners may opt to continue or to exit the program.

# 3. Funding for Easement Acquisition

Funding for MALPF, Rural Legacy, POS, and the administrative costs for MET come from Program Open Space funds. These funds come from a 0.5 cents tax on the consideration associated with land transfers throughout the state. Program Open Space monies also fund parks and trail programs for local jurisdictions.

Funding for the County's PDR and TDR programs can come from the County's recordation tax. Eighty cents of every \$500 of consideration, up to 1 million dollars per year, may be used for land preservation. The County is also certified which allows 75% of agricultural transfer tax revenues to remain in Cecil County for land preservation programs. In the past, the County has also used funds generated from the video lottery terminals (VLT) in Perryville to fund the program.

The ESLC and CLT are non-governmental organizations that receive their funding through non-government sources. Easement acquisitions for these programs are either through donation, grant funds, matching programs, or a mix of the aforementioned sources.

Table IV - 3 Summary of Funds for Acquisition

The table below summarizes the various sources of funding used for land preservation efforts in Cecil County over the past 21 years.

	•	<u> </u>		County	Federal		D 17			
Fiscal	Agricultural	County General		Purchase of Development	Farmland Protection		Rural Legacy - Harvest	Rural Legacy -	Program Open Space	
Year	Transfer Tax	Fund	MALPF	Rights	Program	Other	Crescent	Fair Hill	(Stateside)	Total
2000	\$156,697		\$1,505,122						,	\$1,661,819
2001	\$197,015	\$50,000	\$1,042,280			\$280,000	\$529,886		,	\$2,099,181
2002	\$185,449	\$50,000	\$742,007		\$132,250	\$571,368	\$ 1,314,588	\$1,377,340	,	\$4,373,002
2003	\$220,386	\$60,000	\$2,088,073		\$220,100		\$ 630,792		,	\$3,219,351
2004	\$207,489	\$130,000	\$2,695,027		\$397,400		\$789,931		,	\$4,219,847
2005	\$528,042			\$1,000,000	\$310,800				,	\$1,838,842
2006	\$1,020,756		\$96,480	\$1,074,250	\$559,826				•	\$2,751,312
2007	\$586,816		\$3,307,470	\$1,000,000	\$844,433				,	\$5,738,719
2008	\$773,834		\$3,414,460	\$500,000					,	\$4,688,294
2009	\$89,440		\$3,802,760		\$630,541				,	\$4,522,740
2010	\$25,132		\$865,607				\$3,504,961	\$1,885,095	,	\$6,280,796
2011	\$23,841		\$2,195,837				\$2,371,639		,	\$4,591,318
2012	\$9,579				\$132,074	\$500,000			\$5,017,813	\$5,659,466
2013	\$15,792		\$1,257,540		\$244,000	\$400,000			,	\$1,917,332
2014	\$14,053		\$1,295,260		\$720,000				,	\$2,029,313
2015	\$10,893								\$1,174,734	\$1,185,627
2016	\$26,144.25								,	\$26,144
2017	\$57,480.50		\$471,750							\$529,231
2018	\$8,491.50		\$1,488,492						,	\$1,496,984
2019	\$71,233.66		\$821,224			\$89,000		\$1,606,230	•	\$2,587,688
2020	\$95,658		\$697,291				\$2,800,000	\$1,374,673		\$4,967,622
2021			\$710,611	\$497,915*				\$910,280		\$1,620,891
Total	\$4,324,221	\$290,000	\$27,786,678	\$3,574,250	\$4,191,424	\$1,840,368	\$11,941,797	\$6,243,338	\$6,192,547	\$68,005,515

In addition, Table IV-4 (shown on the following page) lists the amount of yearly acreage of easement acquisitions that have occurred in Cecil County since 1980.

Table IV-4 - Easement acquisitions by program each year (all numbers are in acres)

				Rural Legacy - ASC- Harvest	Rural Legacy - Fair					Program Open	
	Yearly Total	MALPF	PDR	Crescent Area	Hill Area	Legacy	MET	CLT	ESLC	Space	Other Easemen
1980	544						400				144
1984	131						131				
1985	33										33
1986	221						210				11
1987	102	102									
1988	194	194									
1989	284	30					254				
1990	919	822					97				
1991	1,281	183					1,099				
1993	771	647					125				
1994	1,089	1,076									13
1995	1,205	896					55				254
1996	1,827	1,827									25.
1997	672	672									
1998	754	425					181	148			
1999	2,074	1,374				668	31	170			
2000	568	454				000	31	114			
2001	909	277		87			179	87	279		
2002	3,067	1,753		879	243		1/9	192	219		
		979		147	243		42	192	63		
2003	1,231	540		387			198	66	03		
2004	1,191	80		38/		106	198	66			
2005	266	80	100		127	186					-
2006	250	607	108	470	137		117	C 4	200		5
2007	1,648	607	202	479	171		117	64	209		
2008	1,682	718	202		172		590				
2009	550	142			52				355		
2010	872	308	146		303			115			
2011	577									577	
2012	370	220						143			7
2013	483							483			35
2014	617	307					139			171	
2015											
2016	662	120	542								
2017	349						347	2			
2018	1,516	486			554			29			447
2019	206				206						
2020	1,028	219		441	368						
2021											
	30,143	15,456	998	2,420	2,207	854	4,196	1,443	907	748	949

January 2022 IV-12 Cecil County 2022 LPPRP

# 4. Land Use Management Authority

### **Zoning**

The Comprehensive Plan's Resource Protection District and Rural Conservation District are implemented through the County's Zoning Ordinance. The Southern Agricultural-Residential District (SAR) largely follows the RPD, and the Northern Agricultural-Residential District (NAR) largely follows the RCD. The purposes of the zoning districts are as follows:

- NAR "...maintain the existing rural character of the County by encouraging the continuation of agricultural and forestry uses......Low density residential development is permitted."
- SAR "...encourage the retention and maintenance of agricultural land, agricultural industry and agriculturally-related uses, forestry and compatible rural uses to support the agricultural economy of the County...... Low density residential development is permitted."

The table below summarizes the permitted residential development densities in these districts.

Table Summary of Permitted Residential Development Density in Agricultural-Residential Districts

Zoning	Minor Subdivision	\ \ \ \ \ \ \ \ \ \ \ \ \ \ \ \ \ \ \			
District	(up to 5 lots from the 1976 lot of record)	Standard	Permitted density with additional Open Space		
NAR	1 du per acre	1 du per 10 acres	No bonus density permitted.		
SAR	1 du per acre	1 du per 20 acres	No bonus density permitted.		

du = Dwelling unit.

### Right-to-Farm

Cecil County's Zoning Ordinance first included right-to-farm legislation in 1993. It was amended in 2000 to create an Agricultural Reconciliation Committee to arbitrate and resolve disputes, and it requires that purchasers or lessees of property sign a disclosure statement regarding the existence of the right-to-farm ordinance.

# 5. Farming Assistance Programs

In 2000 an agricultural coordinator position was established in the Cecil County Office of Economic Development to assist in the development and marketing of Cecil County agricultural products. In 2002 an Agricultural Advisory Board was established as part of the County's Economic Development Commission to work with the agricultural coordinator. Also in 2002 an equine industry task force was established to measure and track the economic impact of this industry on the County.

Among the coordinator's achievements have been establishing two farmers' markets in Fair Hill and in Chesapeake City, establishing an internet web site (www.cecilbusiness.org), marketing new agricultural businesses, and working with the County Commissioners on changes to agricultural fees and permits.

# C. Evaluation of Agricultural Land Preservation Program/Policy Implementation

### 1. Overall strategy

Cecil County's overall preservation strategy contains many of the elements necessary to be effective in securing a land base for the agricultural industry and, in doing so, protect the agricultural heritage and rural character of the County. However, full implementation of the strategy is not yet complete and much work remains to be done.

Cecil County has made incremental strides since the 2017 Land Preservation, Parks and Recreation Plan. Specifically, the County has:

- Maintained its State certification of the County's agricultural land preservation activities;
- Permanently preserved approximately 6,198 acres of farmland since the 2017 report.
- Continued support of preservation within the County's two rural legacy areas.
- Provided exactly \$215,712.13 in tax credits to landowners in MALPF easement or district properties since FY 2017.

### 2. <u>Funding</u>

Current funding levels will be insufficient to meet County goals. Based on current funding levels, it would take the County 98.05 years to acquire easements on an additional 24,716 acres (Table IV-5). There is significant interest in selling easements. Between 2016 and 2021 there were 98 applicants to the MALPF program and 8 preservation districts established in Cecil County.

Table IV-5 Funding Analysis

Need/ Funding		Explanation/Source
Acres required by	24,716	55,000-acre goal (30,284 acres are
2025		already preserved.)
Average easement	\$7,136.21 per acre	Average of all appraisals for the MALPF
cost		program in FY15, FY17, FY19 & FY20.
Total need	\$176,378,566.36	24,716 acres x \$7,136.21 per acre
Average annual	\$1,798,882	Table IV-3.
funding FY15 to		
FY20		
Years required	98.05	\$176,378,566.36/\$1,798,882

### 3. Land Use Management Tools

As described in Section B (Current Implementation Program) Cecil County's key land use management tool for agricultural land preservation are the NAR and SAR zoning districts. Residential densities permitted in these districts are one dwelling unit per ten acres and one dwelling unit per twenty acres, respectively.

In 2010, the Cecil County Planning Commission adopted a new Comprehensive Plan. The Commission made several major recommendations relating to agricultural land preservation. The Planning Commission's recommendations recognize that setting the conditions for and encouraging growth in designated growth areas is a necessary complement to land preservation.

Since that time Cecil County has adopted a new Zoning Ordinance that continues the residential densities of the NAR and SAR zoning districts. A tier map as required by the Sustainable Growth and Agricultural Preservation Act of 2012 has been adopted, and a new Master Water & Sewer Plan was adopted (August 2015) to further plan for growth in the appropriate areas of the County.

In addition to the County's designated preservation areas (see IV.B.1), these land management tools work together to encourage the conservation of agricultural and forested lands; encourage sustainable agribusiness and other natural resource based industries; maintain the equity value of agricultural land and the rural character of the County; and protect landowners' property rights.

## 4. Combined performance of preservation tools

The tools Cecil County currently uses are partially successful in preserving farmland. Since 1980 almost 30,300 acres of farmland have been permanently protected in Cecil County, and the rate of farmland loss has been less than in other counties. However, trends indicate that unless much more is done, Cecil County will not achieve its farmland protection goal.

To illustrate this, Figure IV-4 shows trends in preservation versus loss of farmland. Taken from the Census of Agriculture, farmland acreage is shown from 1982 to 2017. The rate of farmland loss is projected over time along with the current rate of easement protection of agricultural land. The County's goal of 55,000 acres by 2025 is noted and the timeframe (2022) relates to the State of Maryland's target date to have protected 1.03 million acres of farmland statewide.

Conclusions from the analysis are as follows:

- Cecil County will not achieve its farmland protection goal unless the rate of easement acquisition increases substantially.
- In 1982, there were 94,866 acres of farmland in Cecil County.
- While the data provided by the Census of Agriculture varies, between 1982 and 2017 over 22% of the County's farmland has been lost. Conversely, over 31% of farmland has been permanently protected.

• The County's goal is to preserve an additional 30% of the 1982 acreage. If successful this would leave 16% unprotected farmland in Cecil County. It took the county over 40 years to protect 31%, while in the same period 22% of farmland was lost. If this trend continues, the County will no longer have a pool of farmland sufficient to meet its goal.

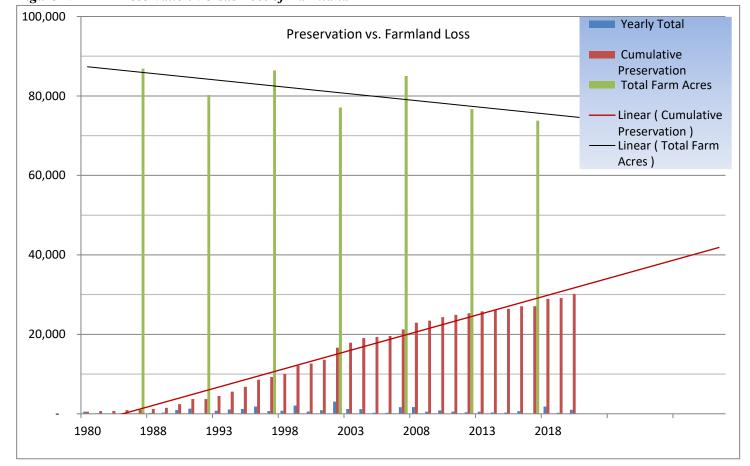


Figure IV-4 Preservation Versus Loss of Farmland

Source: Cecil County Department of Planning, Zoning; NASS, US Department of Agriculture

### 5. Farming and farming assistance programs

The County's farming assistance activities are diverse. They include the work of the Soil Conservation District, the Cecil County Farm Bureau, the Maryland Cooperative Extension Service, Cecil County Farmers' Market Association, and the Office of Economic Development. Advisory boards and commissions include the Economic Development Commission (EDC), Agricultural Advisory Board, Equine Industry Task Force, the Business and Education Partnership Advisory Council, and the Career Preparedness Education Committee (CPEC).

### 6. Summary of needed improvements in the implementation program

In summary, the needed improvements in the implementation program are as follows:

- 1. Acquire a dedicated revenue source that provides a consistent funding source so that the use of taxpayer dollars can be planned, be more efficiently used, and be leveraged to obtain other private and public funding sources;
- 2. Increase preservation acquisitions through the County's Purchase of Development Rights (PDR) and Transfer of Development Rights (TDR) programs;
- 3. Increase MALPF funding for agricultural easement acquisition to meet the demand to sell easements;
- 4. Refine and increase funding for the County's Purchase of Development Rights (PDR) program;
- 5. Review and refine the County's Transfer of Development Rights (TDR) program; and
- 6. Continue to work with partner organizations to meet mutually beneficial acreage and land use goals.

# D. Program Development Strategy

This section describes Cecil County's program development strategy for agricultural land preservation. Recommended actions on the part of the State are noted. The program strategy is based in part on the evaluation in this chapter, but it relies heavily on the extensive research, planning, and analysis conducted over the past three years in the following efforts:

- 2010 Cecil County Comprehensive Plan
- Purchase of Development Rights program
- Transfer of Development Rights program
- Cecil County 2018 Recertification Report.
- Cecil County Agricultural Preservation Advisory Board 's 2015 Land Preservation Program Review.
- Transfer of Development Rights (TDR) Committee Report, February 2016 Maryland Department of Planning.

# 1. Land use management

a. Continue to support and refine the Transfer of Developments Rights (TDR) Program.

TDR is a tool that allows a landowner to transfer the right to develop a property located in one part of the County to another property located in another part of the County. A key benefit of a TDR program is that it can preserve agricultural land at zero public cost. Cecil County's TDR program was adopted in 2007, and it continues to need refinement to incentivize its use. The Maryland Department of Planning formed a committee in 2015-2016 to study the use of TDRs throughout the state. Cecil County staff served on this committee which resulted in a final report that outlines the necessary elements and best practices of a successful TDR program. Cecil County should review its land use policies necessary to implement a successful TDR program.

b. Incentivize development opportunities in designated growth areas.

While the pressure to develop rural land has slowed since the downzoning of 2007, using tools to guide growth to desired areas is just as vital to protecting agricultural lands. Growth is inevitable, and thus, guiding where it occurs has long term benefits to the County. The key to guiding growth is having adequate water and sewer infrastructure. The most recent Cecil County Master Water & Sewer Plan (MWSP) provides for immediate expansion within the County's designated growth corridor. Multiple private and public entities have water and/or sewer facilities that can accommodate the growth. It is important that expansion of these systems occur in a coordinated manner.

### c. Reconsider permitted development policies.

While there is success in keeping growth to a minimum in the NAR & SAR zoning districts, there is a significant number of approved, but un-built subdivisions in these areas. The County's 2018 certification report found that while only five new lots were created between July 1, 2014 and June 30, 2017, there is a backlog of 591 proposed lots within the PPA. Approved by the Planning Commission prior to the recent recession, certain approvals associated with these lots do not expire. A review of the County's development policies should be completed to ensure that development proposals meet the County's land use goals at the time of construction.

### 2. <u>Easement acquisitions</u>

a. Increase State funding for the state land preservation programs.

In the 2016 the Maryland General Assembly passed a bill that repays \$60 million dollars diverted from land preservation programs during the recession. While this does not represent full payback of the diverted funds, it does assist the programs to get back on track. MALPF's FY2017 cycle was the last time that applications were accepted on a biennial basis. In subsequent fiscal years, application cycles have returned to an annual basis. The Rural Legacy program experienced years where no money was set aside for acquisitions but has been funded consistently in recent years.

Cecil County can assist in MALPF efforts via MALPF's matching funds program. For every two dollars that the County contributes to a MALPF application cycle, the state adds an additional 150% to that amount. Normally, Cecil County has used funds collected through the agricultural transfer tax for this purpose, but in years prior to the recession, operating budget funds were added to that contribution. In order to acquire additional MALPF easements, Cecil County should return to said policy. Increased funding would enable the County to ramp up the pace of easement acquisition.

### b. Acquire a dedicated revenue source for County Programs

A dedicated revenue source requires setting aside funds from a specific revenue stream solely for expenditures associated with land preservation. The most successful programs have a dedicated revenue source. The State of Maryland uses a half penny transfer tax to fund Program Open Space, of which the

land preservation programs are a part. Harford County uses half of the County transfer tax for land preservation efforts (the other half goes toward new school construction). Currently the PDR program may be funded using a portion of the recordation tax, but it is subject to annual budgetary decisions.

The PDR program was redesigned in 2020 to allow for optimum use of funds. Applications would be ranked according to percentage of discount between the owner's asking price and the average value of two appraisals. As funding allows, the highest discounted properties would be ranked highest. As funding allows, the highest discounted properties would be ranked highest. The offers extended would be either the owner's asking price, or the average of the two appraisals – whichever is lower. Without a dedicated revenue source, however, the PDR program has not been able to acquire any easements since Fiscal Year 2015.

There are several options for the County to use as a dedicated revenue source, but since doing so requires legislative and budgetary action, the County Council of Cecil County must approve it.

# c. Ramp up the pace of easement acquisitions

As noted in Section C.4, because of the rate of farmland loss, the next few years will be critical to agricultural land preservation efforts. Increased funding as described above, together with an aggressive outreach program, will be needed to increase the pace of easement acquisitions.

# CHAPTER V – NATURAL RESOURCES CONSERVATION

### Introduction

This chapter evaluates Cecil County's implementation strategy to achieve State and County goals for protecting and conserving natural resource lands. These lands contain the forests, wetlands, floodplains, stream buffers and other sensitive natural features identified in Chapter III that help create the County's rural character.

Natural resource lands provide significant benefits. They help maintain the County's rural character, the physical attractiveness of developed areas, and provide wildlife habitat, natural filtration for air and water pollutants, and opportunities for resource-based recreation. They form the natural framework around which the built environment is planned and developed, and help provide flood, erosion and sediment control. In return, natural resource lands require few government services, provide opportunities for eco-tourism, and help enhance property values in developed areas.

### A. Goals for Natural Resource Land Conservation

This section describes the State's and County's goals for natural resource conservation.

### 1. State Goals

The State of Maryland's goals for conservation of natural resource lands include:

- 1. Identify, protect and restore lands and waterways in Maryland that support important natural resources and ecological functions, through combined use of the following techniques:
  - Public land acquisition and stewardship;
  - Private land conservation easements and stewardship practices through purchased or donated easement programs;
  - Local land use management plans procedures that conserve natural resources and environmentally sensitive areas and minimize impacts to resource lands when development occurs:
  - Incentives for resource-based economies that increase the retention of forests, wetlands or agricultural lands;
  - Avoidance of impacts on natural resources by publicly funded infrastructure development projects; and
  - Appropriate mitigation response, commensurate with the value of the affect resource. .
- 2. Focus conservation and restoration activities on priority areas, according to a strategic framework such as Targeted Ecological Areas (TEAs) in GreenPrint (which is not to be confused with the former easement program also called GreenPrint).
- 3. Conserve and restore species of concern and important habitat types that may fall outside of designated green infrastructure (examples include: rock outcrops, karst systems, caves, shale barren communities, grasslands, shoreline beach and dune systems, mud flats, not forested islands, etc.)
- 4. Focus conservation and restoration activities on priority areas within the statewide green infrastructure.
- 5. Develop a more comprehensive inventory of natural resource lands and environmentally sensitive areas to assist State and local implementation programs.

- 6. Establish measurable objectives for natural resource conservation and an integrated state/local strategy to achieve them through state and local implementation programs.
- 7. Assess the combined ability of State and local programs to achieve the following:
  - Expand and connect forests, farmlands, and other natural lands as a network of contiguous green infrastructure;
  - Protect critical terrestrial and aquatic habitats, biological communities, and populations;
  - Manage watersheds in ways that protect, conserve, and restore stream corridors, riparian forest buffers, wetlands, floodplains, and aquifer recharge areas and their associated hydrologic and water quality functions;
  - Adopt coordinated land and watershed management strategies that recognize the critical links between growth management and aquatic biodiversity and fisheries production; and
  - Support a productive forestland base and forest resource industry, emphasizing economic viability of privately owned forestland.

# 2. County Goals

Cecil County's Comprehensive Plan provides the framework and foundation for the County's natural resource conservation goals and strategies. These goals in turn form the basis for policies, resource protection performance standards and guidelines in the zoning ordinance subdivision regulations, and regulations for wetlands, floodplain protection, stormwater management, sediment and erosion control, etc. Together, each contributes to a framework for natural resource conservation that is compatible with State goals.

Cecil County's efforts to protect natural resources are grounded in following the Comprehensive Plan's major goal statements for natural resources. These goals complement the State's goals pertaining to protection of waterways; using land use management techniques and regulations to protect sensitive areas; and working with others to achieve natural resource goals. Chapter 7 of the Comprehensive Plan lists specific goals and objectives, including:

- Protect environmentally sensitive resources and natural features in all areas of the County, comprising steep slopes, streams, wetlands, floodplains, and habitat including the habitats of threatened or endangered species;
- Protect 80 percent of the remaining undeveloped land in the designated Priority Preservation Area;
- Conserve agricultural and forest resource land, with special focus on the County's Priority Preservation Area;
- Develop a systematic approach to protect the County's green infrastructure resources; and
- Manage watersheds in ways that protect, conserve and restore their hydrologic and water quality functions.

Three of the Comprehensive Plan's eleven land use districts particularly emphasize land conservation and resource protection (see Figure III-5).

- The Rural Conservation District (RCD) covers most of the Elk Neck peninsula and rural areas north of the I-95/US 40 corridor. This district contains approximately 43% of the County's land area. The primary purpose of the RCD is to "encourage the retention of agricultural and forestry uses and to support the County's agricultural industry."
- The Resource Protection District (RPD) located south of the Chesapeake and Delaware Canal comprises about 28% of the County's land area. This area's focus involves "encouraging retention of agricultural land and agricultural related activities to support the County's agricultural industry."

• The Mineral Extraction District (MED), the majority of which is within the I-95/US 40 corridor, contains 8,400 acres. The MED serves to protect the County's economically important mineral resources, protect surrounding land uses from the effects of mining, and provide for the restoration of mineral extraction sites after mining.

In addition, through the Chesapeake Bay Critical Area Program, the County limits growth in approximately 29,200 acres, or 12 percent of the County's land area, of sensitive Critical Area lands to help minimize impacts on water quality and habitat.

The Comprehensive Plan also contains performance standards for natural resource and stormwater management goals. These standards are implemented through the County's zoning ordinance and subdivision regulations and help support State goals. The goals and standards restrict development in floodplains, on steep slopes, and in other sensitive areas to protect water quality and plant and animal habitat. The performance standards address stream, wetland, and sensitive soils setbacks and buffers, steep slopes, rare, threatened and endangered species, forest cover, and habitat enhancement. The zoning ordinance includes provisions pertaining to natural resources, such as:

- Establishment of a 110 foot perennial stream buffer (with expansion to 160 feet in certain instances) and a 25 foot intermittent stream buffer;
- Restricting development on steep slopes;
- Protection of rare, threatened and endangered species (RTES);
- Requiring afforestation and/or reforestation in new subdivisions;
- Establishment of resource protection policies to concentrate development in cluster subdivisions while encouraging measures such as wildlife corridors, open space, forest retention, farmland preservation, and stormwater protections as essential underpinnings of policies to protect the Chesapeake Bay; and
- Establishment of a greenways policy of open space corridors to provide for water quality protection, wildlife habitat, aesthetic relief, recreation, pedestrian transportation and environmental education.

These policies support the State's green infrastructure goals and help implement State goals to preserve cultural and economic values of natural resource lands.

The 2010 Comprehensive Plan further includes, as incorporated by reference, the Lower Susquehanna Heritage Greenway Management Plan. Said plan promotes heritage tourism and greenway development in Harford and Cecil Counties, and it suggests several methods of pursuing acquisition of easements or land.

The 2010 Comprehensive Plan also includes elements relating to watershed protection, groundwater resources, rural legacy areas, greenways, and tourism.

# **B.** County Implementation Program for Natural Resource Land Conservation

This section discusses major policy components of the County's implementation program for natural resources conservation.

### 1. Comprehensive Planning

The Comprehensive Plan establishes the countywide framework for planning and regulatory functions. The framework has three basic elements: concentrating development in designated areas; preserving open space in rural areas; and protecting sensitive areas.

a. Concentrating development in designated Growth Areas

The designated growth areas contain 24% of the County's land area (see Table 3.5 of the Comprehensive Plan). The Comprehensive Plan's land use designations are intended to direct growth toward existing population centers and areas adjacent to these centers by setting appropriate densities and coordinating growth with public infrastructure. All designated growth areas ultimately could be served by public sewer, but some areas (i.e. the low density growth areas) are not anticipated to be served by public sewer or water by the current Master Water and Sewer Plan. In general, high growth areas are located along major roads and adjacent to towns, with step down areas (i.e. medium-high, medium, low) that transition to the edges of the designated growth areas.

The strategies espoused by the Comprehensive Plan to concentrate development in the County's designated growth areas, and conversely discouraging development in rural areas, have been incorporated into the zoning ordinance and subdivision regulations.

### b. Preserving open space in rural areas

Approximately 95,800 acres (43% of the County's total land area) are in the Rural Conservation District (RCD), and 63,500 acres (28%) are in Resource Protection District (RPD). The best opportunities to preserve open space and natural resources are in these less developed areas of the County. The Comprehensive Plan's intent is to preserve these areas from development and encroachment in order to maintain the County's rural character and agricultural land base. In 2020, only 36 building permits for new dwellings, 18% of the total number of similar permits, were issued within these areas.

### c. Protecting sensitive areas.

The County's sensitive area resource protection regulations address protection of steep slopes, floodplains, wetlands, streams and their associated buffers, hydric soils, and habitats of rare, threatened, and endangered species (see Section B.5 of this chapter for further details).

### Green Infrastructure

The County has some large and contiguous areas of green infrastructure that have remained intact from development. An action item from the Sensitive Areas chapter of the Comprehensive Plan was to consider appointing a broad-based committee to study and evaluate the County's Green Infrastructure Plan. The 2007 Green Infrastructure Plan was replaced in August 2019. As seen on Map 1 of that plan (see Figure V-1), the largest core areas in the county are:

- The Elk Neck peninsula including Elk Neck State Park, Elk Neck State Forest and the Plum Creek Natural Heritage Area
- The Mineral Extraction District west and north of the Town of Charlestown
- Along the banks of the Susquehanna River in Pilottown, Conowingo, and Port Deposit; and
- Along some the County's larger streams, especially Octoraro Creek, Northeast Creek, Elk Creek, and the Bohemia and Sassafras Rivers.

Greenways are incorporated into the Comprehensive Plan, as evidenced by Sections 5.4 and 7.2.2 of said plan. Additionally, the Lower Susquehanna Heritage Greenway Management Plan is incorporated by reference.

An oft overlooked "green" asset owned by the County is the railbed of the former Philadelphia and Baltimore Central Railroad. Beginning at the Maryland-Pennsylvania state border near Sylmar Road, the roughly 9 mile railbed connects to another inactive railbed owned by the Bainbridge Development Corporation in Port Deposit. In addition to having value as wildlife habitat, the railbed is planned to become a corridor for walking and hiking enthusiasts.

### 2. Use of resource data and inventories

The County's planning and development review process uses available State and County inventories of land cover, natural resource lands, protected lands, habitats of rare, threatened and endangered species, and other environmental features. Forest stand delineation plans require review by the Department of Natural Resources to identify the presence habitats of rare, threatened and endangered species (RTES). If RTES are identified, the County requires habitat studies prior to any development approvals.

# 3. Designated conservation and other natural resource areas

Cecil County's designated conservation areas are the Fair Hill and Harvest Crescent Rural Legacy Areas (RLA) and the Chesapeake Bay Critical Area (see Figure III-6).

The Fair Hill and the Harvest Crescent RLAs were discussed in Chapter IV as their goals are primarily agricultural preservation related.

# 4. Easements and Funding

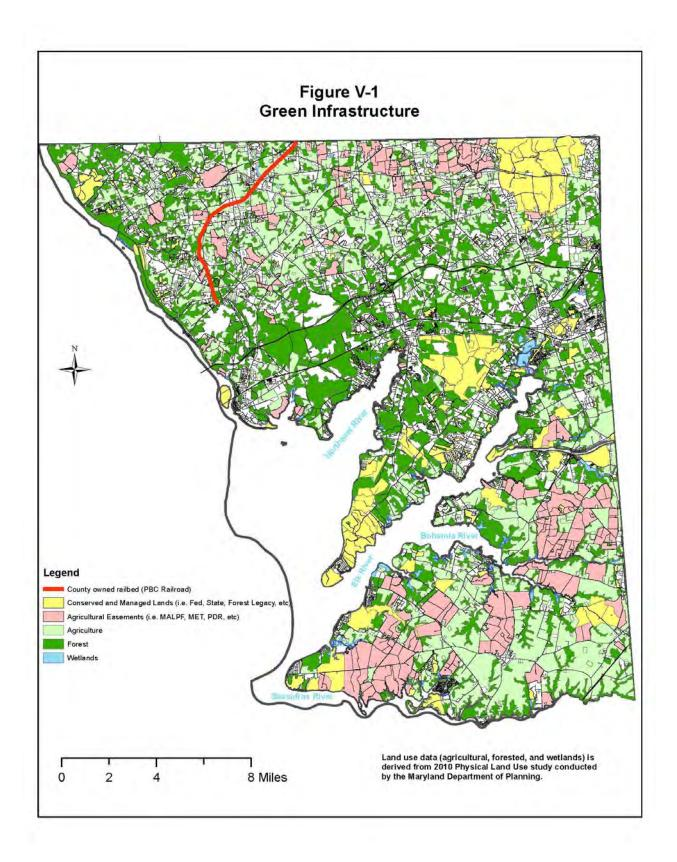
Cecil County has established the goal of protecting 80% of the remaining undeveloped land in its designated Priority Preservation Area. As discussed in Chapter IV, the County's easement acquisition efforts have been geared primarily to agricultural land preservation. This is due to the Board of County Commissioners adopting, in the year 2000, a farmland preservation goal of 55,000 acres by 2025:

Of a total of approximately 51,884 acres of protected lands in the County, approximately 29,328 acres are primarily agricultural lands. Easements on natural resource lands include 854 acres of forest legacy easements, 4,225 acres of common open space, and 18,542 acres of easements and fee simple holdings held by various government entities.

The Rural Legacy Program has been valuable in that it has enabled the conservation of both farmland and natural resource land. As of February 2021, over 4,626 acres of land has been preserved using Rural Legacy funding.

Of the land in the County's recreation and open space inventory (Appendix D), approximately 14,219 acres are state and federal natural resource lands including 5,613 acres in the Fair Hill Natural Resources Management Area and 5,718 acres in the Elk Neck State Park and State Forest.

No County funds are currently specifically dedicated for natural resource land easement acquisition or easement protection, although agricultural easements frequently also contain natural resource land. For example, an easement purchased on an agricultural property via the County's PDR program may contain woodlands, wetlands, or sensitive habitats.



# 5. Planning and Land Use Management Authority

The major components of the County's planning strategy to implement natural resource goals are its land use management, zoning and subdivision authority, and various easement acquisition programs.

Key zoning and subdivision regulations relating to natural resources protection are summarized in Table V-1. As development occurs, these regulations help protect sensitive resource lands, and provide opportunities to add to the County's greenways network.

Some natural resource and watershed inventory and assessment work has been completed by the State and by others that, in combination with the County's existing green infrastructure, provides a basis for achieving the County's natural resource protection goals.

#### Subwatersheds

A watershed is a land area that contributes runoff to a particular waterway. Because watersheds for large water bodies (such as the Chesapeake Bay) can be extensive, watersheds are broken down into smaller geographic units called subwatersheds. The County's subwatersheds are identified in Table III-3.

According to Maryland's Searchable Integrated Report Database (sometimes known as the Combined 303(d)/305(b) List), Cecil County's watersheds exhibit a range of health characteristics. The database describes five different categories of water quality, including:

Category 1 - waters attaining all standards;

Category 2 - waters attaining some standards;

Category 3 - waters with insufficient information to determine if water quality standards are attained;

Category 4 – impaired or threatened waters that do not need or have already completed a TMDL; and

Category 5 - impaired waters for which a TMDL (total maximum daily load) is required.

None of Cecil County's subwatersheds have a Category 1 rating, but however, seven subwatersheds (Big Elk Creek, Conowingo Dam, Furnace Bay, Lower Susquehanna River, Northeast River, Octoraro Creek, and the Sassafras River) have a Category 2 rating, according to data from 2014. The remaining six subwatersheds (Back Creek, Bohemia River, Christina River, Little Elk Creek, Lower Elk River, and Upper Elk River) all have a Category 3 rating.

Specific TMDLs exist for high water temperature (Furnace Bay, Lower Susquehanna River, and Octoraro Creek) and PCB found in fish tissue (Conowingo Dam and Lower Susquehanna River).

### Tributary Strategies

Tributary Strategies are State coordinated programs that describe ways in which nutrient pollution loads can be reduced in subwatersheds that drain into the Chesapeake Bay. Cecil County is at the head of the Chesapeake Bay and is thus located in two tributary watersheds: the Upper Eastern Shore Watershed and the Upper Western Shore Watershed.

Table V-1 Cecil County Natural Resources Protection Regulations Summary

Subject	Code Reference	Criteria  For the actual wording of the requirements, please see Cecil County's Zoning Ordinance and Subdivision Regulations
Environmental Standards	Zoning Ordinance Article IX, Section 174	<ul> <li>Establishes 110 foot perennial stream and 25 foot intermittent stream buffers, expandable to 160 feet if associated with hydric or highly erodible soils and slopes greater than 15 percent; dedication to the County is required if land is designated on Greenways Plan.</li> <li>Requires a minimum 25-foot non-tidal wetlands buffer.</li> <li>Prohibits development on slopes over 25 percent and restricts development on 15-25 percent slopes;</li> <li>Protects all rare, threatened and endangered species designated in MD DNRs Natural Heritage Program; and</li> <li>Requires meeting forest conservation standards.</li> </ul>
Chesapeake Bay Critical Area (CBCA)	Zoning Ordinance, Article XI	• Requires maximum protection of natural resources and shoreline areas within the designated CBCA by establishing minimum 110 foot buffers beyond the Critical Area boundary; applies to all land and water within 1,000 feet beyond private wetland and heads of tide boundaries
		<ul> <li>Many other requirements such as land use, density limits, habitat and greenway corridor protections, and buffer requirements apply in the CBCA's three designated areas: Intensely Developed, Limited Development, and Resource Conservation Areas.</li> </ul>
Floodplains	Zoning Ordinance, Part III, Sections 224-244	<ul> <li>Requires site plans, stormwater management, erosion and sediment control plans, and permits for all development within the 100-year flood elevation for tidal and non-tidal areas. Sediment and stormwater management and ground cover remediation plans are required for any disturbances to floodplains.</li> <li>Requires a Flood Protection Setback for waters of the State. 100 foot minimum setback if a floodplain; 50 feet from all</li> </ul>
Greenways	Zoning Ordinance Section 183	<ul> <li>other tributaries.</li> <li>Requires any minor or major subdivision, or site plan, proposing development on land shown on the County's Greenways and Unofficial Bikeways Map to dedicate the necessary portion of land for public use or provide an easement.</li> </ul>
Open Space	Zoning Ordinance Sections 176- 182	<ul> <li>Requires open space in all major subdivisions over 10 units and all planned unit developments to serve recreational purposes, preserve significant site features and open space;</li> <li>Must consider natural, and cultural/historic features. May include up to 40 percent nontidal or tidal wetlands;</li> <li>May require dedication if deemed necessary for general public use.</li> </ul>
Cluster Subdivision	Subdivision Regs, Article VI, Section 6.1	• Cluster subdivisions are intended to encourage the set aside of usable open space by allowing smaller lot sizes on land not preserved for open space. Cluster subdivision design is often used in the Northern and Southern Agricultural Residential zoning districts where preserving 60 percent of the subdivision as permanent open space is required.
Forest Conservation	Subdivision Regs, Article VI, Section 7.6	• Forested lands to be subdivided must have Soil Conservation District approved sediment control plans, County grading permits and must comply with specific reforestation and/or afforestation plans. The county has a Forest Conservation Technical Manual that establishes performance standards for preparing forest stand delineations and conservation plans.

January 2022 DRAFT V-8 Cecil County 2022 LPPRP

#### Other Initiatives

Several non-regulatory initiatives and approaches to natural resource conservation have been pursued both by Cecil County Government and by private organizations. While the private organizations listed herein are not endorsed by the County, they are included here as examples of initiatives in which the County could partner in the future (see Section D. Recommendations).

#### Subwatershed Assessments and Plans

The Cecil County Department of Public Works, as part of its Watershed Implementation Plan (WIP) strategy, has prepared subwatershed assessments for many of the County's subwatersheds. As a precursor to these more detailed plans, land use assessments for each subwatershed were conducted These land use assessments provide valuable "information at a glance" including population, total acreage, and the acreage associated with fourteen standardized physical land uses.

Since the last Land Preservation, Parks, and Recreation Plan, the following detailed subwatershed assessments have been conducted:

- Northeast River watershed (March 2013; June 2019 Update)
- Back Creek, Bohemia River, and Lower Elk River (July 2016)
- Christina River; Conowingo & Octoraro Creek watershed (June 2017)

Additionally, since the last LPPRP the County has used previous assessments to obtain grant funding to commence in creating the North East Creek Master Watershed Plan with an anticipated in 2022.

#### Watershed Associations

These non-governmental organizations, comprised of civic minded and environmentally conscious citizen volunteers, are dedicated to protecting and conserving the natural resources of individual watersheds. With varying membership sizes and various interests, the watershed associations in Cecil County include:

Elk and North East Rivers Watershed Association
 Friends of the Bohemia, Inc.
 Sassafras River Association
 The Octoraro Watershed Association
 http://www.friendsofthebohemia.org/
 http://www.sassafrasriver.org/
 http://theowa.org/

#### Watershed Stewards Academy (WSA)

Begun in 2014 as a cooperative effort between the Cecil County Department of Public Works and the University of Maryland Cooperative Extension, the WSA is a program that trains adult community leaders in ways to reduce polluted stormwater runoff, improve local water quality, and help Maryland to meet its requirements for reductions in nitrogen, phosphorus, and sediment under the Chesapeake Bay TMDL.

WSA participants complete an intensive 16-course training program consisting of classroom and hands-on field work, a class project, and an individual capstone project. Once trained, Master Watershed Stewards work with other members of their communities to:

- Assess watersheds to help identify sources of pollution and restoration opportunities;
- Educate their community on pollution sources and how to reduce them;

- Implement small-scale stormwater management practices such as installing rain barrels or constructing rain gardens;
- Inspect and/or maintain small-scale stormwater management Best Management Practices (BMP's); and
- Connect communities with environmental resources and people who can help restore watersheds.

# 6. Other Programs, Eco-Tourism and Resource-Based Recreation

The Comprehensive Plan encourages both heritage tourism and resource-based recreation in support of State goals.

Both activities are complementary components to the County's natural resource conservation program strategy. The Lower Susquehanna Heritage Greenway Management Plan's incorporation into the Comprehensive Plan documents the Susquehanna River's cultural, natural, and recreational resources and is designed to increase and enhance visitation in the region.

Cecil County has an active historic preservation program. There are approximately 1,100 historic sites and structures, of which 50 are listed in the National Register of Historic Places.

## C. Evaluation of the Natural Resource Land Conservation Program

This section examines the ability of the County to achieve natural resource goals by evaluating strengths and weaknesses of both the County's and State's natural resource implementation strategies and programs.

# 1. Strengths and Weaknesses of the Natural Resources Implementation Program

#### a. Comprehensive planning process

#### Strengths

Natural resource conservation goals, objectives and polices are well integrated into the comprehensive planning process. Although qualitative in nature, they provide the framework in which to implement planning strategies, programs, regulations, and decision-making. Implementation of the Comprehensive Plan's policies and action items (page 11-9) seeks to ensure that standards derived from the Comprehensive Plan goals are measurable and can be translated into reality (see Table V-1 for a summary of standards used to regulate development). The County's natural resource goals and policies are compatible with the State's goals.

In the future, the County's Comprehensive Plan amendment process can also provide opportunities to incorporate new policies that can assist with natural resource conservation. There are currently no recommended revisions to the Comprehensive Plan, as the plan was adopted twelve years ago.

#### Weaknesses

The Comprehensive Plan is a countywide policy plan that establishes general goals and objectives. It does not provide detailed guidance to direct development in specific areas other than establishing general land use policies for the eleven districts designated in the plan. The comprehensive planning program does not include more detailed small area planning efforts in which natural resource protection can be integrated into the broader planning scheme for development, agricultural preservation, and public facilities such as transportation, schools, and recreation. Presently, development proposals are only reviewed against existing zoning and subdivision regulations as they apply to individual properties, with little emphasis on tracking cumulative effects on a watershed or small area basis. Regulations and performance standards only apply to individual developmental submittals and do not facilitate comprehensive reviews based on area-wide objectives, such as tributary strategies or watershed impacts.

#### b. Use of resource data and inventories

#### Strengths

With limited resources, the County has built a commendable geographic information system (GIS) of relevant land use and natural resource inventory information. The County has a comprehensive, parcel-based GIS that can support and facilitate the type of small area or watershed-based planning that is recommended by the Comprehensive Plan and this plan. The County has the ability to easily create accurate maps showing environmental features such as wetlands, steep slopes, hydric and highly erodible soils in relation to other natural and man-made features.

In 2019, the County adopted a Green Infrastructure Plan which inventoried Cecil County's natural resources to assist in the decision-making process.

#### Weaknesses

Although the County has a good working relationship with the Department of Natural Resources in tracking rare, threatened and endangered species impacts, the County has found that the review process is often not timely. Accordingly, there is a need to speed DNR's development review time for RTES.

## c. Designated conservation and other natural resource areas

## Strengths

The County's designated conservation areas together with other large protected natural resource areas form a good basis for the County's natural resource conservation efforts. Combined, these areas account for approximately one third of the County's land area and form a largely continuous north-south swath through the central portion of the County (Table V-2)

These areas can be connected with the greenways designated in the Comprehensive Plan and the stream buffer protection regulations to form an interconnected network of natural resource land, consistent with State goals for creating a green infrastructure network (see Chapter VI).

Table V-2 Summary of Designated Conservation and Major Natural Resource Areas

	Acres
Fair Hill Rural Legacy Area	30,987
Sassafras Rural Legacy Area	8,290
Critical Area	29,200
Elk State State Forest	3,856
Elk State Park	2,127
Bohemia Manor Wildlife Management Areas	1,864
Total	76,324
Total County	223,000

#### Weaknesses

The major weaknesses in implementing the network described above are i) completing protection of the two rural legacy areas and ii) the need for better integration of the areas listed in Table V-2 with the greenways designated in the this plan (Figure III-4).

Approximately 50.8% (13,860 acres/27,307 acres) of the Fair Hill Rural Legacy Area has been protected, and roughly 52.8% 10,641 acres/20,415 acres of the Harvest Crescent Rural Legacy¹ Area has been protected. Greater efforts and funding will be needed to fully protect these areas. The greenways designated in this plan are very conceptual in nature. Policies need to be established regarding the proposed uses for these greenways (conservation versus recreation, for example) and more detailed maps need to be prepared showing areas already protected and areas that should be targeted for protection.

## d. Easements and funding

## Strengths

Largely through the efforts of the MET and the CLT, some easements have been acquired on natural resource land but, as noted above, the County's easement acquisition efforts have been geared primarily toward agricultural land preservation.

#### Weaknesses

Lack of funding for explicit natural resource conservation, especially for fee simple and easement acquisitions, is a major weakness.

Program Open Space (POS) funding has been limited in recent years. Although the County would like to conserve natural resource lands through POS, it has primarily used these funds to acquire park land to meet the increasing demand for recreation.

## e. Planning and land use authority

## Strengths

The County's zoning ordinance and subdivision regulations' natural resource protection requirements are generally effective in addressing impacts related to specific development projects. The regulations address all required sensitive resources, as summarized in Table V-1.

#### Weaknesses

Greenways are integrated into the County's planning process through the Comprehensive Plan and the zoning ordinance and subdivision regulations. However, green infrastructure, watershed protection, restoration strategies, and related initiatives are not. The County needs to develop better integration between these initiatives and the comprehensive planning process. Striving to fulfill the recommendations contained in the detailed sub watershed assessments (mentioned in page V-9) would be a good starting point towards improved integration. It should be noted, however, that the County has limited financial resources and will thus need to prioritize the recommended initiatives.

## f. Other programs, eco-tourism and resource-based recreation

#### Strengths

The County's historic sites, together with the many heritage tourism programs and projects contained in the Lower Susquehanna Greenway Management Plan, provide a solid base for eco-tourism and resource-based recreation.

The County's recreation sites inventory (Appendix D) includes many sites that either currently offer or could offer significant resource-based recreational opportunities (e.g., Calvert Park, Elk River Park, Stoney Run, Conowingo Park, Wallace-Carters Mill Park, and the County owned railbed of the former Philadelphia and Baltimore Central Railroad).

<sup>&</sup>lt;sup>1</sup> This area was amended and expanded in 2019 thus the decrease in protected land percentage.

#### Weaknesses

The major weakness is the slowness in implementing capital projects in the Susquehanna Heritage Area Management Plan, Town of Elkton, and other locations due to lack of funding and competing priorities. The Comprehensive Plan recommends developing a coordinated and proactive partnership among the State, County, and municipalities to attract tourists.

# 2. Summary of Needed Improvements in the Implementation Program

The County has the basic physical structure, planning, and regulatory framework in place to achieve both its and the state's goals for natural resource conservation. The large State parks and forests, two Rural Legacy Areas, stream valleys, Chesapeake Bay Critical Area, and designated greenways provide the physical structure, while the Critical Area and other zoning and subdivision regulations provide the regulatory framework. Easement acquisition and other land preservation programs are in place but lack copious funding from both the State and the County.

In summary, the needed improvements in the implementation program are as follows:

- County support for small area planning efforts in which natural resource protection can be integrated into the broader planning scheme.
- Better integration of green infrastructure concepts, greenways, and watershed protection goals and policies into the zoning and subdivision ordinances.
- A more proactive, leadership role on the part of the County with respect to grassroots natural resource protection initiatives.
- Completing protection of the County's two rural legacy areas.
- Increasing funding for natural resource lands conservation.
- Increasing use of GIS data to support and facilitate small area and watershed-based planning.
- Improving coordination of development review for RTES with the Department of Natural Resources.
- Improving coordination among the State, County, and municipalities to attract tourism.

## D. Program Development Strategy for Natural Resource Conservation

This section describes Cecil County's program development strategy for natural resource conservation based on the evaluation in this chapter. Recommended actions on the part of the State are noted.

# 1. Comprehensive planning

a. Review development proposals with increased emphasis on tracking cumulative effects on a watershed or small area basis.

As discussed in Section C.1, the comprehensive planning program does not include more detailed small area planning efforts in which natural resource protection can be integrated into the broader planning scheme for development and agricultural preservation. Presently, development proposals are only reviewed against existing zoning and subdivision regulations as they apply to individual properties.

b. Incorporate small area and watershed-based planning into the County's comprehensive plan.

As discussed above, the County's comprehensive planning program does not include small area planning efforts in which natural resource protection can be integrated in a detailed fashion into the broader planning scheme for development, agricultural preservation, and public facilities such as transportation, schools, and recreation. This LPPRP recommends the County develop such plans. Planning efforts should begin in candidate areas that have demonstrated needs and that also have grassroots support.

For example, candidate areas could include watersheds that have both a recent subwatershed assessment and an active non-governmental watershed association. Such watersheds include the Northeast River and Elk River, both of which have assessments that are less than three years old and an active association in the Elk and North East Rivers Watershed Association.

c. Adopt a broad, countywide approach to natural resource conservation.

To date, the County's approach to natural resource conservation has been largely site and area-specific – focused on protecting specific resources such as stream buffers. Through this LPPRP a broader strategy has been identified connecting the County's existing protected areas (state parks and forests, Critical Areas, wildlife management areas) into a broader, interconnected framework of protected land (RLAs, greenways, agricultural lands, and parks and recreation areas). This framework is described in Chapter VI.

## 2. Resource data

a. Develop a secure funding source for the geographic information system (GIS) data used to support and facilitate both small area and watershed-based planning

With limited financial resources the County has developed a commendable wealth of GIS data related to development and natural resource protection. Securing a long term funding source for continued maintenance and upkeep of the data, and the GIS system as a whole, would enable the County to support small area and larger scale planning well into the future. Benefits would include the easy creation of accurate maps and analyses showing environmental features such as wetlands, steep slopes, hydric and highly erodible soils in relation to other natural and man-made features.

b. Improve the coordination of development review for RTES with the Department of Natural Resources

Although the County has a good working relationship with the Department of Natural Resources in tracking rare, threatened and endangered species impacts, the County has found that the review process is often not timely. Accordingly, there is a need to speed DNR's development review time for RTES.

## 3. Designated conservation and other natural resource areas

Complete protection of the County's two rural legacy areas – Harvest Crescent and Fair Hill **STATE and COUNTY ACTION** 

Efforts to protect the RLAs need to continue. Special emphasis should be placed on Fair Hill, which has a smaller percentage of overall area protected than the Harvest Crescent Rural Legacy Area.

## 4. Easements and funding

a. Increase state funding for natural resource conservation STATE ACTION.

County funding for land preservation is extremely limited. Local funds that are allocated for land preservation are targeted to agricultural land preservation which, as discussed in Chapter IV, is in immediate need of attention. Increasing state funding for natural resource conservation through various existing programs is critical to escalate the pace of natural resource conservation.

#### b. Continue to support land trusts

Land trusts have proven very effective in Cecil County with over 6,100 acres of agricultural and natural resource land preserved by the Maryland Environmental Trust, Cecil Land Trust, Eastern Shore Land Conservancy and others. Further, land trusts often protect land at little or no cost, since easements are frequently donated.

c. Develop measurable objectives to assess natural resource conservation implementation **STATE** and **COUNTY** ACTION.

This LPPRP recommends the incorporation of measurable objectives into County plans that can be used to assess natural resource conservation implementation and achievement of goals.

The State can help the County develop measurable natural resource objectives by working with the County to translate qualitative concepts into county-specific and area specific objectives. Such objectives could be incorporated into future Comprehensive Plans or the zoning ordinance and subdivision regulations. This strategy has the added benefit of facilitating and coordinating efforts with the County's Watershed Implementation Plan.

## 5. Planning and land use authority

a. Integrate greenways and the State's Green Infrastructure concepts more comprehensively into the County's planning and development review processes.

While greenways designated in the Comprehensive Plan are integrated into the County's zoning ordinance and subdivision regulations, the level of integration is limited. As discussed in Section C.1.c. the greenways concept needs to be expanded beyond the simple lines on a map to:

- Establish uses for these greenways (conservation versus recreation, for example),
- Incorporate the state's green infrastructure concepts, and
- Form the basis for a stronger emphasis on greenways in subdivision and land development review and approvals.

#### 6. Eco-tourism and resource-based recreation

Develop a coordinated and proactive partnership among the State, County, and municipalities to attract tourists.

This recommendation is consistent with Table 11.2 of the Comprehensive Plan.

# **Appendix**

- A. Cecil County State Goals Park Equity Analysis
- **B.** Cecil County State Goals Park Proximity Analysis
- C. Cecil County Survey Results
- **D.** Cecil County Park Inventory
- E. Cecil County Municipal Data
- F. Protected Lands

# Appendix A – Park Equity Analysis

## A. Introduction

The Maryland Department of Natural Resources' guidelines for 2022 Land Preservation, Parks, and Recreation Plans recommend that said plans "should include...equity analyses to identify deficiencies and opportunities for meeting recreational goals and addressing deficiencies." In order to facilitate said recommendation, DNR developed an interactive, GIS based "Park Equity Mapper" application. Said application is available at <a href="https://dnr.maryland.gov/pages/parkequity.aspx">https://dnr.maryland.gov/pages/parkequity.aspx</a> and <a href="https://p1.cgis.umd.edu/mdparkequity/">https://p1.cgis.umd.edu/mdparkequity/</a>

Defined as the quality of being fair and impartial, an equity analysis examines the spatial distribution of parks and recreation opportunities relative to groups of persons having similar characteristics. Essentially, an equity analysis seeks to ensure that access and opportunity are provided for all. These opportunities include access to amenities such as water recreation, natural areas, picnicking, trails, hunting, fishing, etc. Historically, communities of color and low wealth communities have had less access to parks and recreation amenities.

In order to facilitate these equity analyses, DNR provided County and local governments with census block group level GIS data that includes rankings/scores in such categories as:

- <u>Low wealth</u> a ratio of households at or below 185% of the County's poverty level (Higher values represent areas having concentrated poverty).
- <u>Youth</u> The ratio of children to the entire population of a given census block group. (Higher values represent areas with more children under the age of 17.)
- <u>Adults over 65</u> The ratio of older adults to the entire population of a given census block group. (Higher values represent areas with more adults over the age of 65.)
- <u>Population Density</u> Defined as the number of people per unit of area, higher values represent higher densities.
- <u>Walkability</u> Measuring the accessibility of recreational opportunities to individuals without access to private vehicles, higher values indicate that a census block group is less walkable.
- <u>Public Transit</u> Again measuring the accessibility of recreational opportunities to individuals without access to private vehicles, higher values indicate less access to public transit opportunities.
- Non-White Higher values represent a higher concentration of non-white individuals.
- <u>Park Distance</u> Greater distances to parks are signified by larger values. Lower values in this category indicate less distance to parks and recreation opportunities.
- <u>Linguistic Isolation</u> Higher values indicate an increased number of non-English speaking residents.

Using these nine values, DNR then developed a "total equity score" for each census block group.

The sections and maps that follow provide an overview of DNR's Cecil County specific data and discusses the data's implications to parks and recreation opportunities.

## **B.** Census Block Groups

Cecil County contains 57 census block groups. Smaller sized block groups are found in the more urbanized areas of the County (i.e. the Towns of Elkton, North East, and Perryville). Larger sized block groups are found in the more rural parts of the County (i.e. Conowingo, Earleville, and Warwick).

DNR's park equity data is compiled on the census block group level, and the figure below depicts the geographic locations of Cecil County's census block groups.



Figure A-1 Cecil County Census Block Groups

## C. Low Wealth

DNR's park equity data shows areas of concentrated poverty in and around the Towns of Elkton, North East, and Perryville. Some might argue that poverty is concentrated within the Route 40 and I-95 corridors of Cecil County. Areas of rural poverty exist, however, in southern Cecil County and areas near the towns of Rising Sun and Port Deposit.

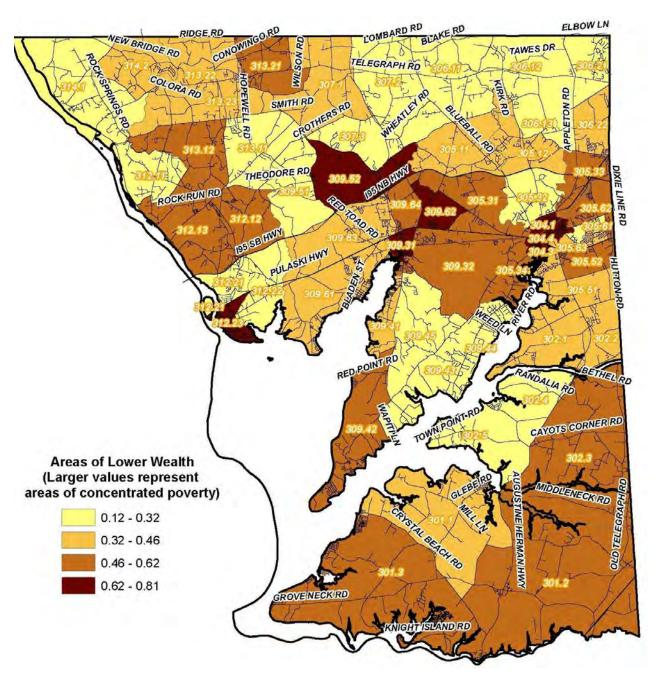


Figure A-2 Areas of Lower Wealth

## D. Youth

Perhaps unsurprisingly, areas with larger concentrations of children tend to correlate with recent subdivision activity. Census Block Groups 309.63 (with the Bedrock, Northwoods, and Chesapeake Ridge subdivisions) and 309.52 (with the Bay View Woods, Beaver Lodge, and Mongtomery Oaks subdivisions) lead the way, with the highest scores in Cecil County. Large scores are also present in the 305.51 (Kensington Courts) and 305.62 (Patriots Glen) census block groups.

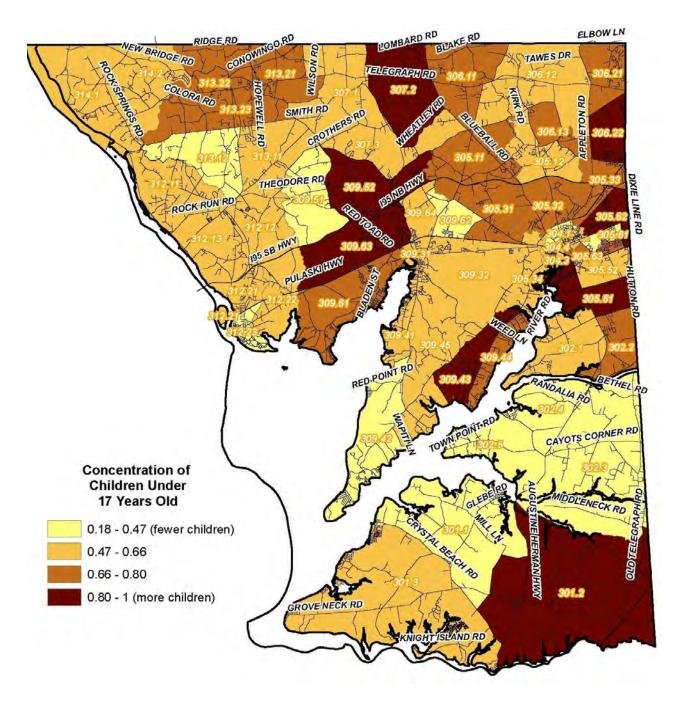


Figure A-3 Children Under 17 Years Old

# E. Adults over 65

The distribution of older county residents has no discernable pattern. With portions of Warwick (301.2), the Elk Neck Peninsula (309.42), and Perryville (321.23) having high concentrations, recreational opportunities geared towards this age group should be offered in these areas.

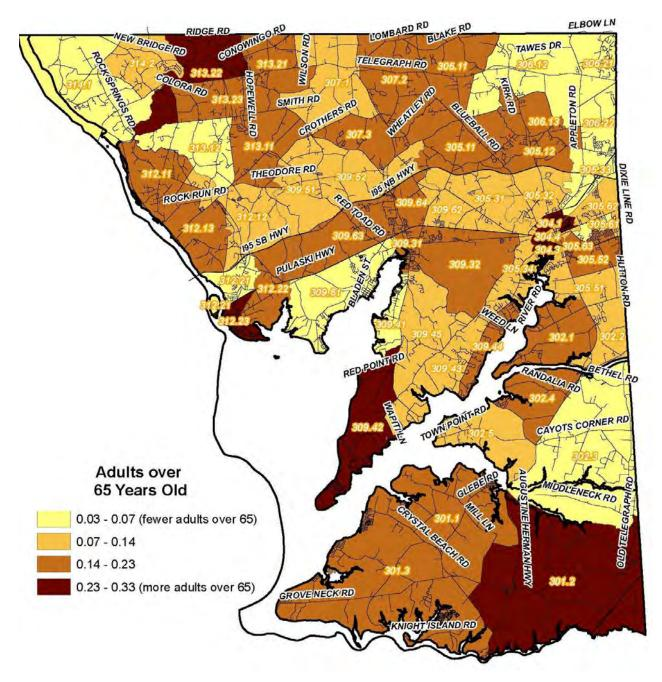


Figure A-4 Adults Over 65 Years Old

## F. Population Density

Nicely mirroring the land use map from Cecil County's current comprehensive plan, DNR's population density equity data shows concentrated populations within the Route 40 and I-95 growth corridor. Transition areas of medium density radiate outwards, forming a transition between the urban growth corridor and the rural conservation district (in the north) and resource preservation district (in the south).

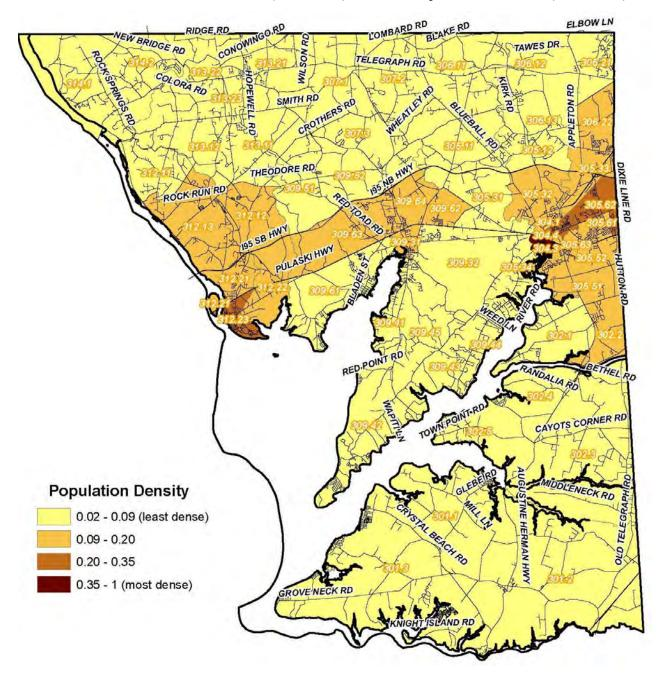


Figure A-5 Population Density

## G. Walkability

Of Cecil County's 57 census block groups, 49 fall within the two "least walkable" categories. Only four of the census block groups are within the "most walkable" category. They include block groups 304.1, 304.2, 304.4 (all in the downtown Elkton area) and block group 312.23 (located in the downtown Perryville area).

Not surprisingly, the rural development patterns in southern Cecil County, the Elk Neck Peninsula, and the Conowingo, Colora, and Rising Sun zip codes make these areas difficult to traverse for persons on foot.

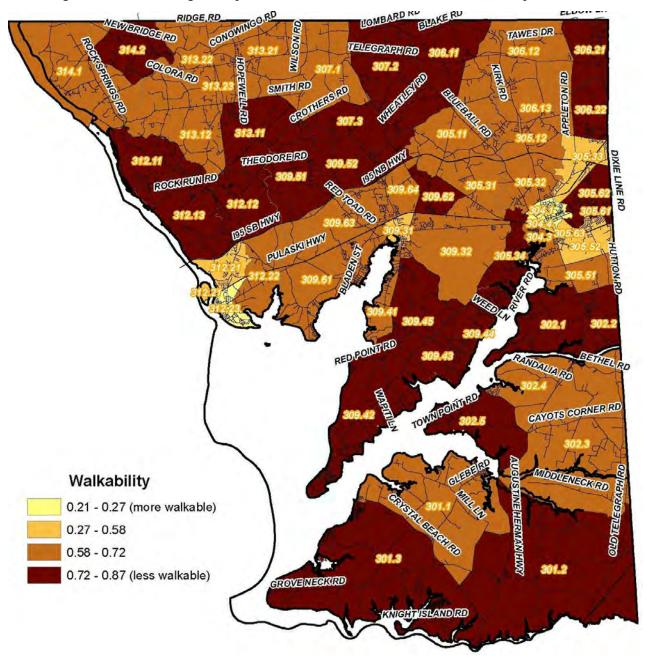


Figure A-6 Walkability

#### H. Public Transit

With lower values representing more access to public transit opportunities, equity scores again mirror the land use map from Cecil County's current comprehensive plan. The majority (if not all) public transit opportunities exist within the Route 40 – Route 7 – I-95 growth corridor connecting the incorporated towns of Perryville, North East, and Elkton. Public transit is nonexistent in the Conowingo, Earleville, and Warwick zip codes located in the extreme north and south ends of the County. Cecil Transit, which provides the majority of Cecil County's public transit, makes its route maps and schedules available online at https://www.ccgov.org/government/community-services/cecil-transit

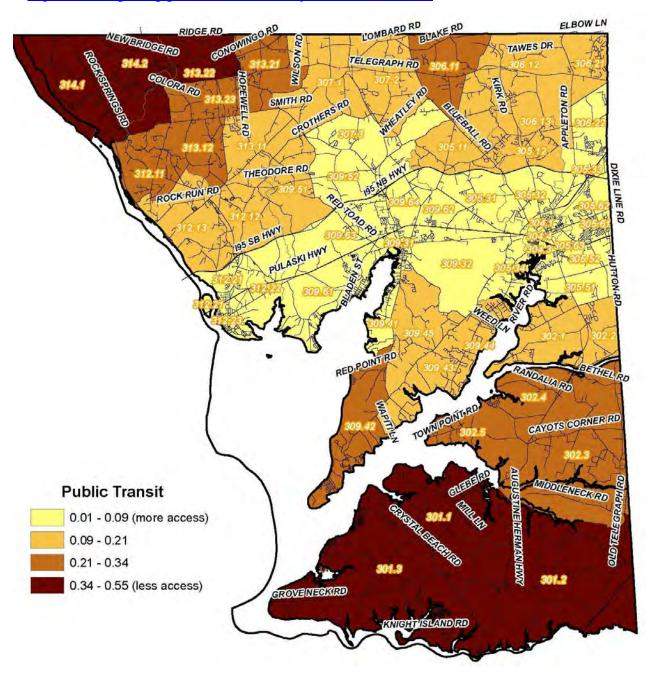


Figure A-7 Public Transit

# I. Non-White Population

The 2019 American Community Survey estimates that Cecil County has 102,855 residents. 90,902 residents (88%) are white, and the remaining 11,953 residents (12%) belong to a non-white race. The DNR equity data, and the map below, bear this fact out. 41 of the 57 Census Block Groups are classified within the first two "most white" categories. The largest concentrations of non-white population occur in the census block groups east and north of the incorporated Town of Elkton (i.e. 304.2, 305.62, and 306.22).

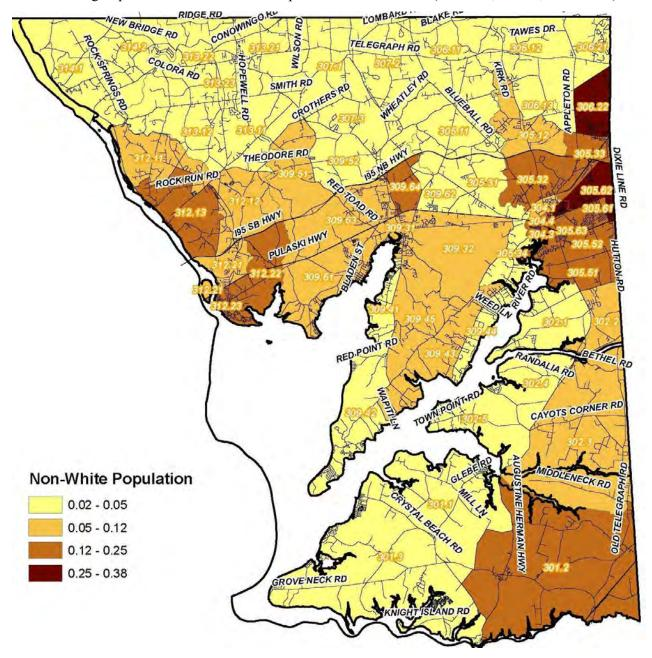


Figure A-8 Non-White Population

#### J. Park Distance

With darker colors representing greater distances from parks and recreation opportunities, visual depiction of this aspect of park equity is baffling. Many of the Census Block Groups having "greater distance" values have parks or wildlife management areas within them. Examples include Block Group 301.2 (which contains the 1,040 acre Old Bohemia Wildlife Management Area and town parks in Cecilton), Block Group 302.3 (which includes Bohemia River State Park and town parks in southern Chesapeake City), and Block Group 309.52 (which includes the Bard Cameron sports complex).

County staff recommends that this variable be calculated more carefully in future equity analyses.

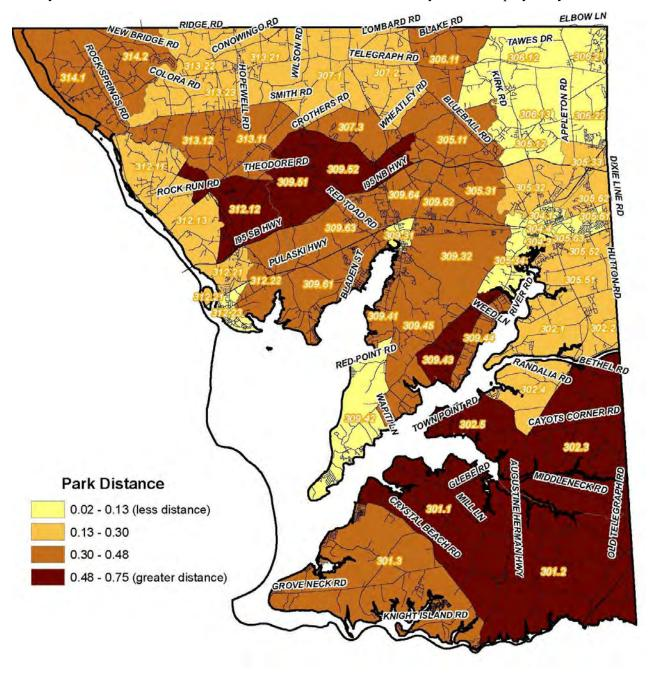


Figure A-9 Park Distance

## K. Linguistic Isolation

Table S0601 of the 2019 American Community Survey indicates that 94% of Cecil County's total population speaks English "very well." The park equity data agrees with this finding. 54 of 57 Census Block Groups are considered "not isolated" by language. The most linguistically isolated census block group is 302.3, located in the Cayots Corner Rd corridor of the Chesapeake City zip code. The equine and industrial agriculture sectors' reliance on migrant labor likely contributes to the linguistic isolation of this area.

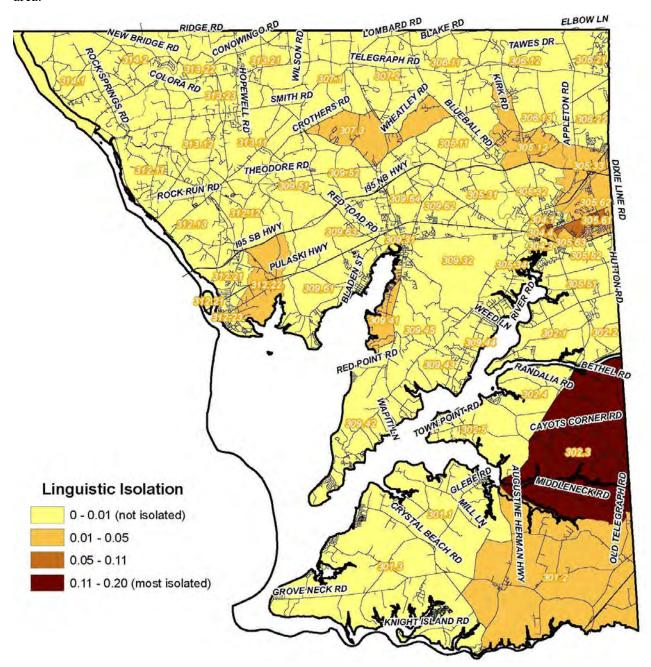


Figure A-10 Linguistic Isolation

## L. Total Equity Score (Conclusion)

An equity analysis seeks to ensure that access and opportunity are provided for all persons, regardless of income, race, language spoken, age, etc. The map below depicts areas of high recreation need (the "low equity" numbers shown in the darker colors) and low recreation need (the "high equity" numbers shown in the lighter yellow colors).

The sum of the nine individual components discussed previously, this map indicates that more equitable parks and recreation opportunities are needed in southern Cecil County (Census Block Groups 301.1, 301.2, and 302.3) and the Theodore Rd corridor (Census Block Groups 309.51, 309.52, and 312.12). High equity already exists in the Fair Hill Area (306.12, 306.13, and 306.21), parts of Elkton (305.61), and the southernmost point of the Elk Neck Peninsula (309.42).

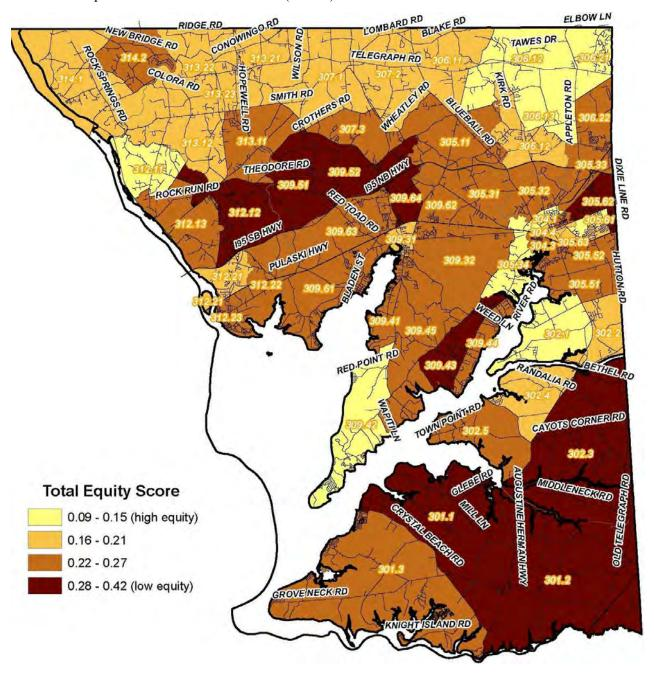


Figure A-11 Total Equity Score

# Appendix B – Park Proximity Analysis

## A. Introduction

Also known as a "level of service" analysis, a park proximity analysis provides insight into where citizens have greater or lesser access to public parks and recreational sites. Conducting a park proximity analysis has five steps:

- 1) Map the locations of all parks and recreational sites;
- 2) Identify available amenities (i.e. trails, water recreation, picnicking, etc) at each site;
- 3) Define a catchment area (the area from which a given park attracts a population that uses its service);
- 4) Examine the extent to which park catchment areas include the entire population. (For example, residents located outside of catchment areas do not have easy access to the type of recreation site being examined.); and
- 5) Develop recommendations to resolve any identified deficiencies.

Cecil County staff followed these five steps in completing the park proximity analysis for the 2022 Land Preservation, Parks, and Recreation Plan.

# B. Map the locations of all parks and recreational sites

The 2017 Land Preservation, Parks, and Recreation Plan contained a map of all available parks and recreation locations in Cecil County. Staff updated said map for the 2022 plan by adding and new parks developed since then. The result is shown in Figure B-1, and specific additions include:

- 1) Bohemia River State Park Roughly 460 acres in size, the Department of Natural Resources purchased the land for this park in September 2017. While not fully open to public use, the park has 14,000 feet of water frontage on the Bohemia River and permits deer hunting in specified areas.
- 2) Brantwood County Park A former golf course, Cecil County Government purchased Brantwood in March 2018. Divided by Williams Road, the north side is open to the public for passive recreation (walking, hiking, biking, and nature observation). On the south side, the former golf cart paths provide great walkways and running trails.
- 3) South Stream Park Purchased by the Town of Elkton in September 2018, this 46 acre parcel is located north of South Stream Drive and west of Manor Rd. Currently unimproved and fully forested, plans to connect this parcel to other lands owned by the Town along Big Elk Creek (including Marina Park) may be considered in the future.
- 4) Mackall Street Park Overlooked by previous plans, this two acre parcel in the 200 block of Mackall St is owned by the Town of Elkton. Consisting of mowed grass and forest, no amenities are present on site.
- 5) Rising Sun Community Pond Also inadvertently excluded by previous plans, this 2.4 acre parcel owned by the State of Maryland Game and Inland Fish Commission contains a large pond stocked with trout and other fish species. The parcel has a small parking area and benches near the pond where anglers may sit and fish.

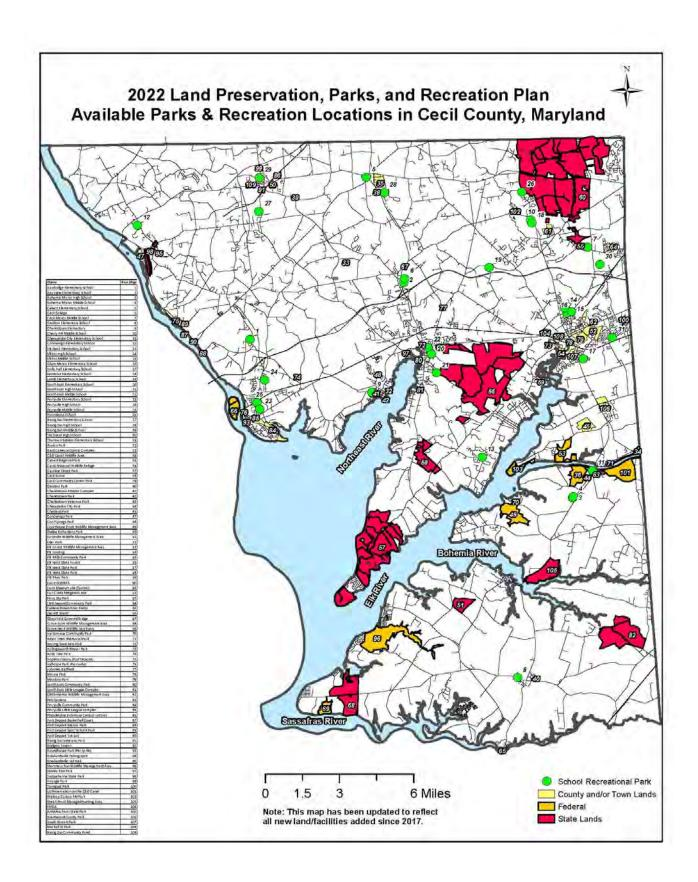


Figure B-1 Available Parks & Recreation Locations in Cecil County, Maryland

In addition to these new parks, County staff notes that a few existing parks (such as Calvert Regional Park and the Elk Neck State Forest) grew in size during 2017-2022. As acreage on the periphery became available, decision makers purchased adjoining lands in order to enlarge the existing parks' sizes. In no case, however, did the purchase of adjoining lands significantly alter the types of available amenities.

# C. Identify available amenities at each site

The State of Maryland's 2019-2023 Land Preservation and Recreation Plan identifies six types of amenities. They include:

- 1) *Natural Areas* Areas left to nature, these areas typically favor passive recreation over active recreation.
- 2) Water and Fishing Recreation Parks having boat ramps, beaches, canoeing, or swimming opportunities are included in this amenity category. The State plan included "fishing" as a separate amenity category, but due to fishing's considerable overlap with the "water recreation" category, County staff combined the two.
- 3) *Picnicking* Somewhat difficult to categorize, any park having a picnic table or a sufficient grassy area for spreading a blanket met the "picnicking" qualification.
- 4) *Hunting* Usually larger parks or wildlife areas, these parks have designated hunting areas and/or regulated hunting seasons.
- 5) *Trails* A trail can be for hikers, horses, or cyclists. Any park having any sort of trail was included.
- 6) Active Recreation Whether it be a basketball court, soccer field, or baseball field, active recreation sites have significantly different design characteristics compared to passive recreation sites.

A park can have one type of amenity, or it can have multiple. Recognizing that all parks provide valuable recreational opportunities, albeit different ones, County staff categorized all 100+ identified parks.

All "school recreational parks" (as shown on Figure B-1) were categorized as active recreation sites. The remaining parks and recreation areas are categorized into at least one (but usually multiple) amenity category. For example, Welch Point Managed Hunting Area is categorized as having natural area and hunting amenities.

Figure B-2 lists the amenity categorization for each parks and recreation site.

Figure B-2 – Amenity Categorization

		Amenity Types					
Label	Name	Natural Areas	Water and Fishing	Picnic	Hunting	Trails	Active Recreation
1	Bainbridge Elementary School	No	No	No	No	No	Yes
2	Bay View Elementary School	No	No	No	No	No	Yes
3	Bohemia Manor High School	No	No	No	No	No	Yes
4	Bohemia Manor Middle School	No	No	No	No	No	Yes
5	Calvert Elementary School	No	No	No	No	No	Yes
6	Cecil College	No	No	No	No	No	Yes
7	Cecil Manor Middle School	No	No	No	No	No	Yes
8	Cecilton Elementary School	No	No	No	No	No	Yes
9	Charlestown Elementary	No	No	No	No	No	Yes
10	Cherry Hill Middle School	No	No	No	No	No	Yes
11	Chesapeake City Elementary	No	No	No	No	No	Yes
12	Conowingo Elementary School	No	No	No	No	No	Yes
13	Elk Neck Elementary School	No	No	No	No	No	Yes
14	Elkton High School	No	No	No	No	No	Yes
15	Elkton Middle School	No	No	No	No	No	Yes
16	Gilpin Manor Elementary School	No	No	No	No	No	Yes
17	Holly Hall Elementary School	No	No	No	No	No	Yes
18	Kenmore Elementary School	No	No	No	No	No	Yes
19	Leeds Elementary School	No	No	No	No	No	Yes
20	North East Elementary School	No	No	No	No	No	Yes
21	North East High School	No	No	No	No	No	Yes
22	North East Middle School	No	No	No	No	No	Yes
23	Perryville Elementary School	No	No	No	No	No	Yes
24	Perryville High School	No	No	No	No	No	Yes
25	Perryville Middle School	No	No	No	No	No	Yes
26	Providence/ Cecil Co. High School	No	No	No	No	No	Yes
27	Rising Sun Elementary School	No	No	No	No	No	Yes
28	Rising Sun High School	No	No	No	No	No	Yes
29	Rising Sun Middle School	No	No	No	No	No	Yes
30	Technical High School	No	No	No	No	No	Yes
31	Thomson Estates Elementary School	No	No	No	No	No	Yes

Figure B-2 – Amenity Categorization (page 2)

		Amenity Types					
Label	Name	Natural Areas	Water and Fishing	Picnic	Hunting	Trails	Active Recreation
32	Avalon Park	Yes	Yes	Yes	No	No	No
33	Bard Cameron Sports Complex	No	No	No	No	No	Yes
34	C&D Canal Wildlife Area	Yes	No	Yes	No	Yes	No
35	Calvert Regional Park	Yes	No	Yes	No	Yes	Yes
36	Canal National Wildlife Refuge	Yes	No	No	Yes	Yes	No
37	Caroline Street Park	No	No	Yes	No	No	No
38	Cecil Arena	No	No	No	No	No	Yes
39	Cecil Community Center Park	No	No	Yes	No	Yes	Yes
40	Cecilton Park	Yes	No	Yes	No	No	Yes
41	Charlestown Athletic Complex	No	No	Yes	No	No	Yes
42	Charlestown Park	No	Yes	Yes	No	No	No
43	Charlestown Veterans Park	No	Yes	Yes	No	No	No
44	Chesapeake City Park	No	No	No	No	No	Yes
45	Chesland Park	Yes	No	Yes	No	No	Yes
47	Conowingo Park	Yes	No	Yes	No	Yes	Yes
48	Cool Springs Park	No	No	No	No	No	Yes
49	Courthouse Point Wildlife Management Area	Yes	No	No	Yes	Yes	No
50	Diddie Richardson Park	No	No	Yes	No	No	Yes
51	Earleville Wildlife Management Area	Yes	No	No	Yes	Yes	No
52	Eder Park	Yes	No	Yes	No	Yes	Yes
53	Elk Forest Wildlife Management Area	Yes	No	No	Yes	Yes	No
54	Elk Landing	Yes	No	Yes	No	No	No
55	Elk Mills Community Park	Yes	No	No	No	No	No
56	Elk Neck State Forest	Yes	No	No	Yes	Yes	No
57	Elk Neck State Park	Yes	Yes	Yes	Yes	Yes	No
58	Elk Neck State Park	Yes	No	No	Yes	Yes	No
59	Elk River Park	Yes	Yes	Yes	No	No	No
60	Fair Hill NRMA	Yes	No	Yes	Yes	Yes	No
61	Farm Museum site (former)	Yes	No	No	No	No	No
62	Farr Creek Mitigation site	Yes	No	No	No	No	No

Figure B-2 – Amenity Categorization (page 3)

		Amenity Types					
Label	Name	Natural Areas	Water and Fishing	Picnic	Hunting	Trails	Active Recreation
63	Ferry Slip Park	Yes	No	Yes	No	No	Yes
64	Fletchwood Community Park	No	No	Yes	No	No	Yes
65	Fredericktown Boat Ramp	No	Yes	No	No	No	No
66	Garrett Island	Yes	Yes	No	No	No	No
67	Gilpin Falls Covered Bridge	No	No	Yes	No	No	No
68	Grove Farm Wildlife Management Area	Yes	No	No	Yes	Yes	No
69	Grove Neck Wildlife Sanctuary	Yes	No	No	No	Yes	No
70	Harborview Community Park	No	No	Yes	No	No	Yes
71	Helen Titter Memorial Park	No	No	Yes	No	No	Yes
72	Herring Snatchers Park	Yes	Yes	Yes	No	No	No
73	Hollingsworth Manor Park	Yes	No	No	No	No	No
74	Holly Tree Park	No	No	Yes	No	No	No
75	Hopkins Quarry (Port Deposit)	Yes	No	No	No	No	No
76	Icehouse Park (Perryville)	No	Yes	Yes	No	No	No
77	Johnnies Ballfield	No	No	No	No	No	Yes
78	Marina Park	No	Yes	Yes	No	No	Yes
79	Meadow Park	Yes	No	Yes	No	Yes	Yes
80	North East Community Park	No	Yes	Yes	No	No	No
81	North East Little League Complex	No	No	No	No	No	Yes
82	Old Bohemia Wildlife Management Area	Yes	No	No	Yes	No	No
83	Pell Gardens	No	No	Yes	No	No	No
84	Perryville Community Park	Yes	No	Yes	No	Yes	Yes
85	Perryville Little League complex	No	No	No	No	No	Yes
86	Philadelphia Baltimore Central rail trail	No	No	No	No	Yes	No
87	Port Deposit Basketball Court	No	No	No	No	No	Yes
88	Port Deposit Marina Park	No	Yes	Yes	No	No	Yes
89	Port Deposit Spot N' Rock Park	No	No	No	No	No	Yes
90	Port Deposit Tot Lot	No	No	No	No	No	Yes

Figure B-2 – Amenity Categorization (page 4)

		Amenity Types					
Label	Name	Natural Areas	Water and Fishing	Picnic	Hunting	Trails	Active Recreation
91	Rising Sun Veterans Park	No	No	Yes	No	No	Yes
92	Rodgers Tavern	No	Yes	Yes	No	No	No
93	Roundhouse Park (Perryville)	No	No	Yes	No	No	No
94	Rowlandsville Fishing Spot	No	Yes	No	No	No	No
95	Rowlandsville rail trail	No	No	No	No	Yes	No
96	Stemmers Run Wildlife Management Area	Yes	Yes	Yes	No	Yes	No
97	Stoney Run Park	Yes	No	No	No	No	No
98	Susquehanna State Park	Yes	No	No	No	No	No
99	Triangle Park	No	No	No	No	No	Yes
100	Turnquist Park	No	No	No	No	No	Yes
101	US Reservation on the C&D Canal	Yes	No	No	Yes	Yes	No
102	Wallace Carters Mil Park	Yes	No	No	No	No	No
	Welch Point Managed Hunting						
103	Area	Yes	No	No	Yes	No	No
104	YMCA	No	No	No	No	No	Yes
105	Bohemia River State Park	Yes	Yes	No	Yes	Yes	No
106	Brantwood County Park	No	No	Yes	No	Yes	No
107	South Stream Park	Yes	No	No	No	No	No
108	Mackall St Park	No	No	No	No	No	Yes
109	Rising Sun Community Pond	No	Yes	Yes	No	No	No

## D. Define a catchment area

The State of Maryland's 2019-2023 Land Preservation and Recreation Plan suggests that catchment areas for rural counties (such as Cecil County) be created from five mile "as the crow flies" radii. The five mile radii is equivalent to a fifteen minute drive according to State Department of Natural Resources' guidelines.

After performing a proximity analysis using five mile radii, County staff found that the entirety of Cecil County is located within five miles of an existing park/recreation site. This can mean that either:

- 1) Cecil County contains an adequate number of spatially distributed parks and recreation sites; or
- 2) The five mile radii is too large to provide meaningful insight.

Assuming the latter, County staff performed proximity analyses using smaller sized radii. Only when the radii is reduced to two miles do results show anything meaningful. As shown in Figure B-3, portions Conowingo, Glen Farms, Colora, southern Chesapeake City, Grove Neck Rd, and the portion of Cecil County south of Route 301 are the outside the two mile radii.

Figure B-3 – Two Mile Radii – All Parks

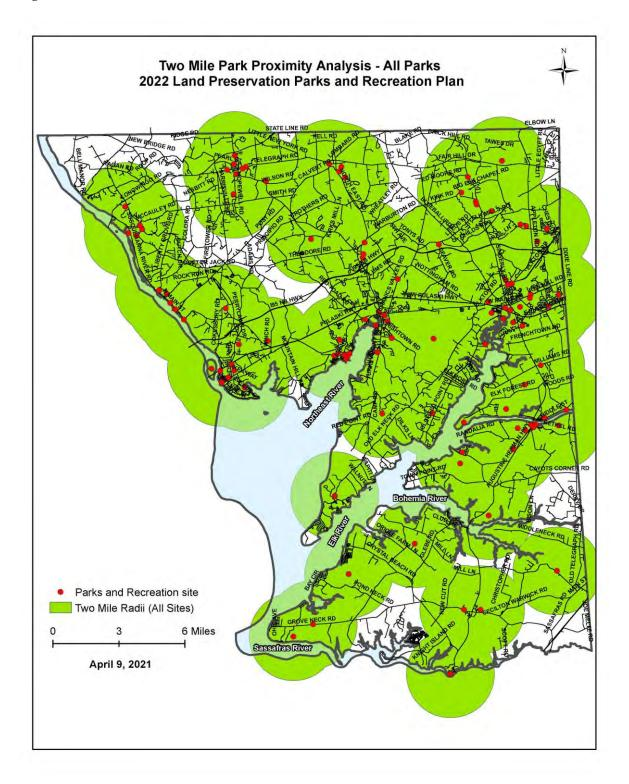
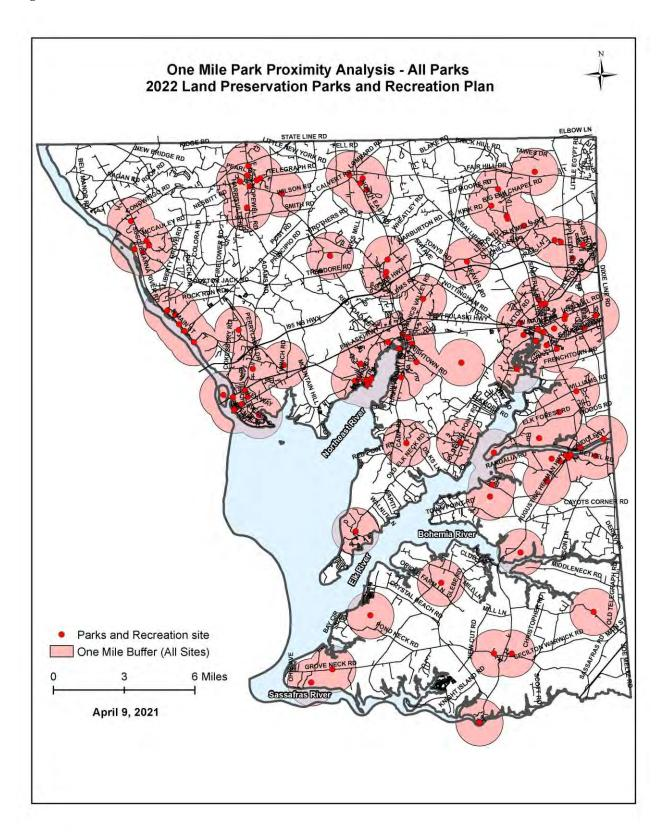


Figure B-4 – One Mile Radii – All Parks



At a one mile radius level, as shown in Figure B-4, the regional draw of a majority of Cecil County's parks (i.e. Calvert Regional Park, Elk Neck State Park, Fair Hill NRMA, etc) is not depicted realistically. In fact, DNR suggests that radii of one mile or a half mile are more suited to urban areas in which individuals do not have access to automobiles.

For these reasons, County staff decided to use two mile radii to adequately depict the spatial area from which a given park attracts a population that uses its service. The spatial analysis of park amenities that follows is based on two mile radii.

# E. Analysis of catchment area by amenity type

Recognizing that all parks provide valuable recreational opportunities, albeit different ones, proximity analyses were performed for each of the six amenity types discussed in Section C (i.e. natural areas, water and fishing recreation, picnicking, hunting, trails, and active recreation. Results are shown in Figures B-5 through B-10.

## Figure B-5 – Natural Areas

Of the 108 parks and recreation sites, 38 have amenities meeting the "natural areas" criteria. The opposite of active recreation sites, the purpose of natural areas is primarily passive recreation (i.e. the enjoyment of nature). Sufficient natural areas amenities exist in park sites located in Chesapeake City, Elkton, Fair Hill, the Elk Neck Peninsula, and southern Cecil County. The western part of Cecil County (i.e. Rising Sun, the Theodore Rd corridor, and the Tome Hwy corridor) lack parks with natural area amenities. Other than the large land holdings of York Building Products and Principio Iron Company, the fragmented and smaller sized parcels in these areas will make the creation of a natural area park site difficult and expensive.

## Figure B-6 – Water and Fishing Recreation

As one might expect, the 17 parks and recreation sites having water and fishing recreation amenities are almost exclusively located along Cecil County's five major rivers. (The sole exception is the Rising Sun Community Fishing Pond located on Rising Sun Rd). Supplemented by numerous private marinas, Cecil County doesn't lack for sites at which residents and tourists can access the Chesapeake Bay and its tributaries.

## Figure B-7 – Picnicking

An amenity with an ambiguous definition, picnicking amenities are available at 37 of the 108 parks and recreation sites. Ample picnicking opportunities exist in the Perryville, Port Deposit, North East, and Elkton areas. Southern Cecil County, the Elk Neck Peninsula, and Conowingo lack opportunities.

# Figure B-8 – Hunting

Primarily located on the Elk Neck Peninsula and southern Cecil County (i.e. Chesapeake City, Warwick, and Earleville), Cecil County's hunting sites are spatially clustered. As shown in Figure B-8, almost the entire portion of Cecil County located west of the Town of North East lacks publicly owned hunting parks and recreation sites. As larger, forested tracts of land become available in the western part of the County, their use as potential hunting focused parks and recreation sites should be investigated.

## Figure B-9 – Trails

Twenty three of Cecil County's parks and recreation sites have trails amenities. With adequate coverage in the Calvert, Perryville, Fair Hill, Elkton, and Chesapeake City portions of the County, trails are typically associated with the regional County owned parks or the larger State owned parks. Almost all of the existing parks with trails amenities have "internal focused trails," meaning that the trails do not extend offsite. Only one of the County owned sites (the mostly undeveloped Philadelphia Baltimore Central Rail Trail) has the potential to connect multiple sites. Portions of regional trails exist in Cecil County. These include the:

- C&D Canal Trail (part of site #34, the C&D Canal Wildlife Area);
- East Coast Greenway (located on parts of Route 1 and Route 213); and
- Mason Dixon Trail (located in the Route 40 and Route 7 corridors).

## Figure B-10 – Active Recreation

Over half of Cecil County's recreation sites (62 out of 108) have active recreation components. Almost mirroring the overall spatial distribution of recreation sites, deficiencies exist only in the Earleville and Warwick zip codes.

## F. Conclusion

Cecil County Government's two mile radii park proximity analysis shows that portions Conowingo, Glen Farms, Colora, southern Chesapeake City, Grove Neck Rd, and areas south of Route 301 are distant from existing parks and recreation sites. However, increasing the distance to five mile radii results in the entirety of Cecil County being located within a fifteen minute drive of an existing park/recreation site. Classifying park sites by the types of amenities offered provides more meaningful insight, as discussed more fully in Section E.

Figure B-5 – Two Mile Radii – Natural areas

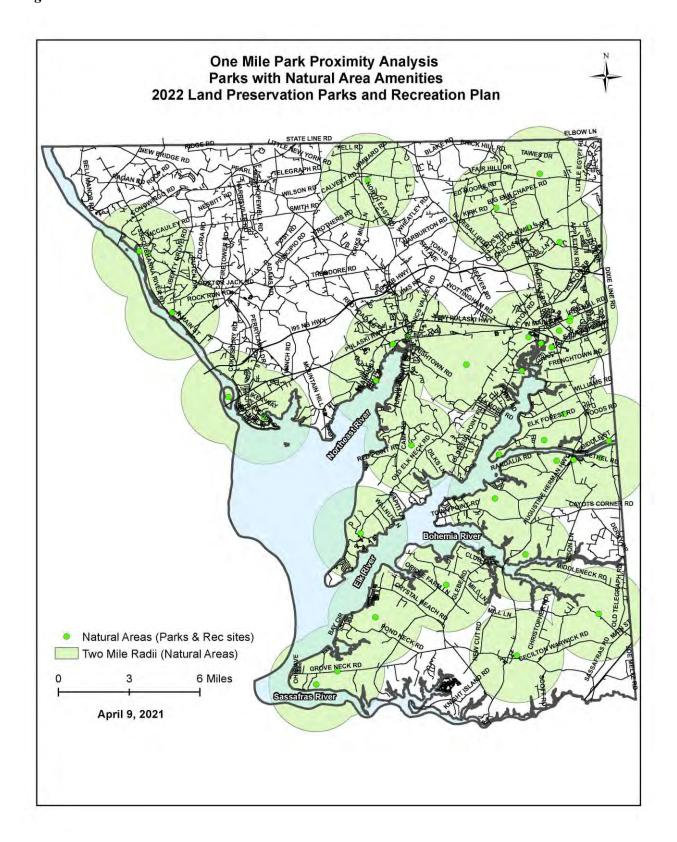


Figure B-6 – Two Mile Radii – Water and fishing recreation

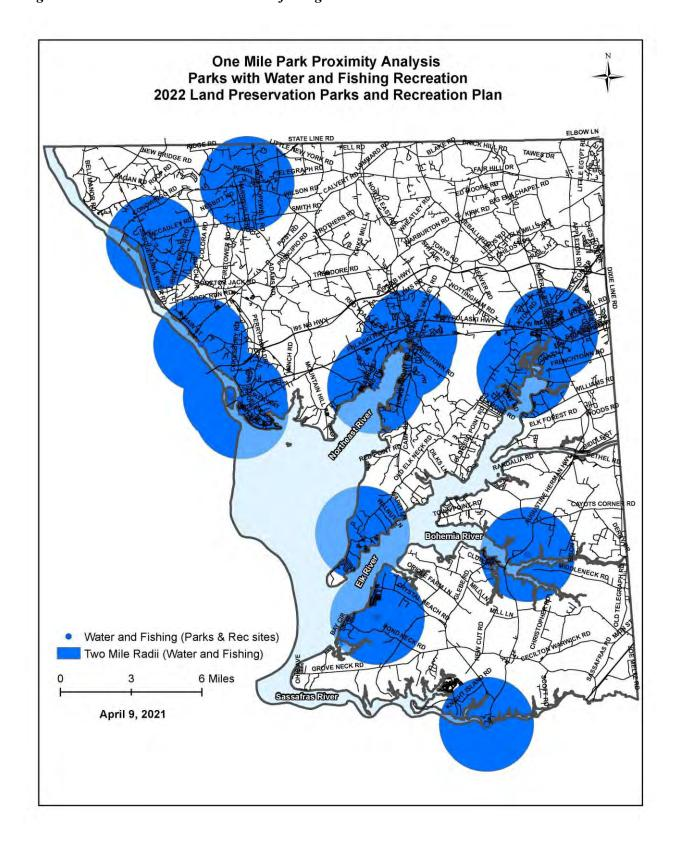


Figure B-7- Two Mile Radii - Picnicking

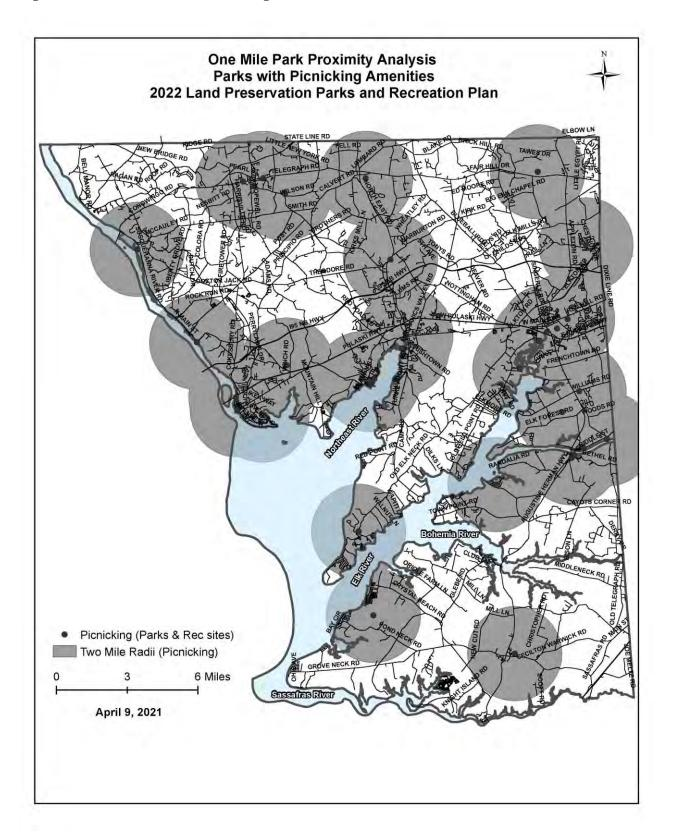


Figure B-8- Two Mile Radii -Hunting

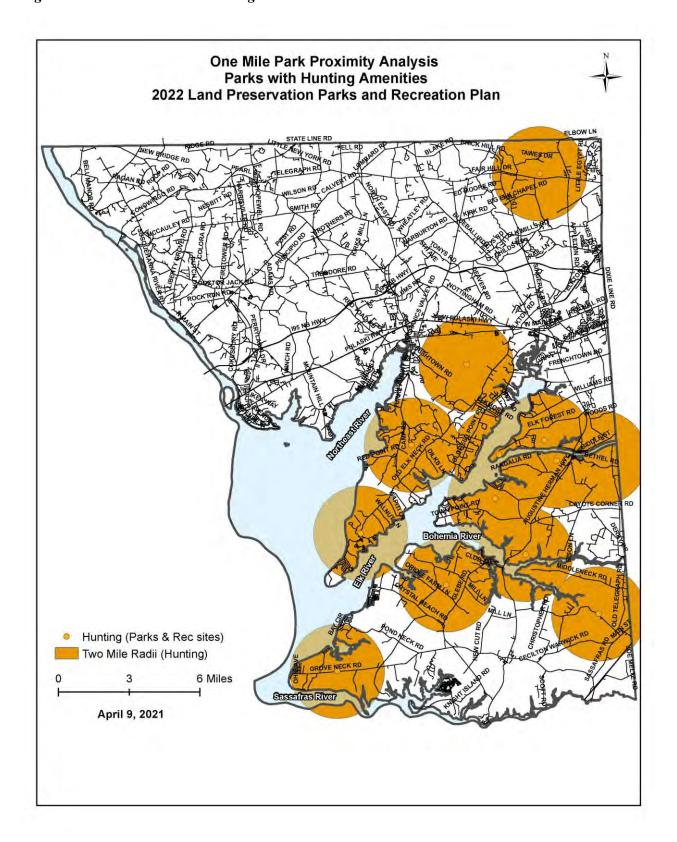


Figure B-9- Two Mile Radii -Trails

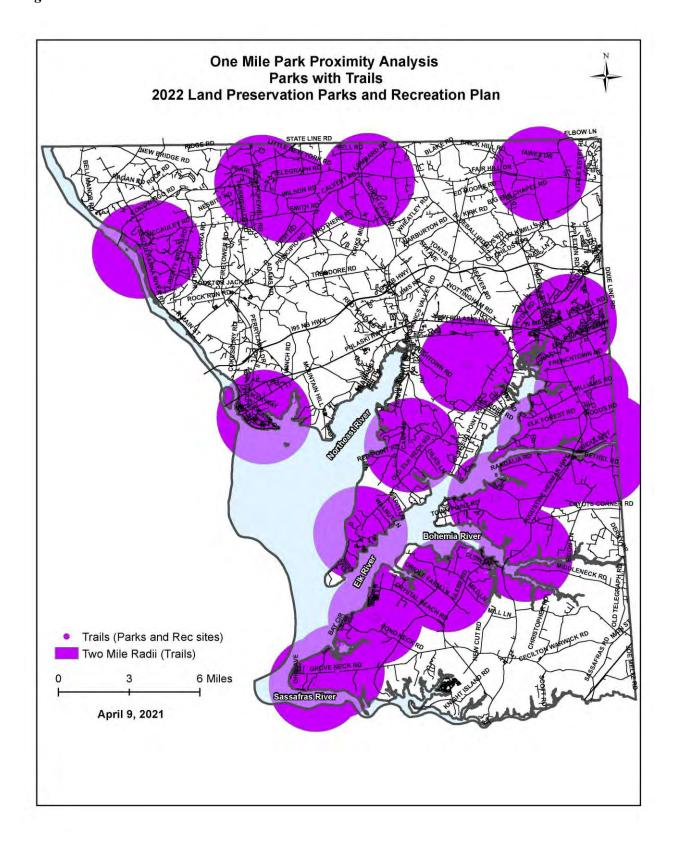
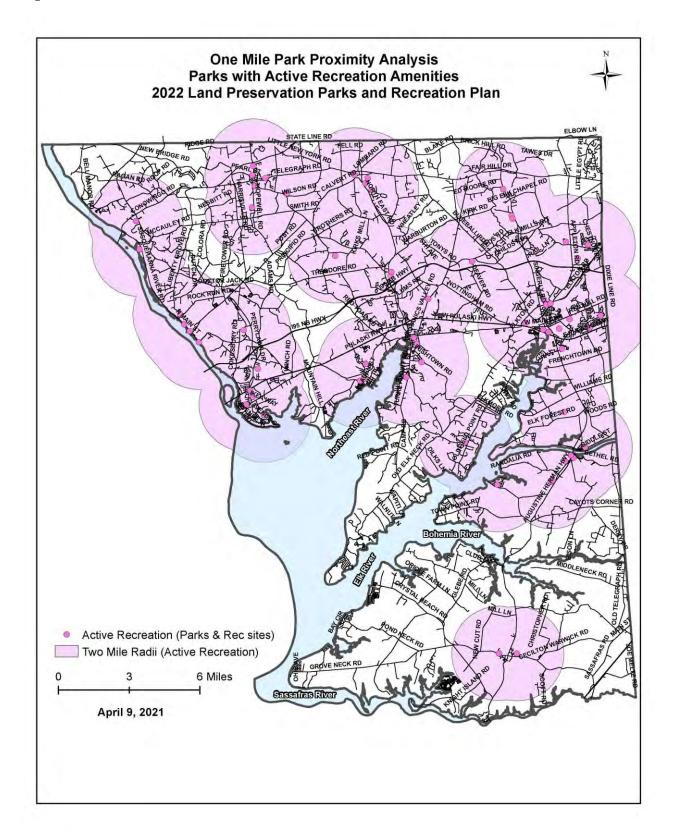


Figure B-10- Two Mile Radii -Active Recreation

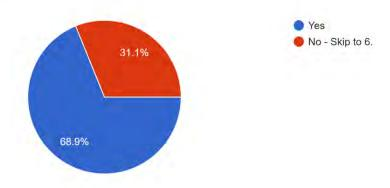


# Appendix C

# Cecil County Parks and Recreation Survey - 273 Respondents

Did you, or members of your family, participate in Cecil County Parks and Recreation Programs during the past year?

273 responses



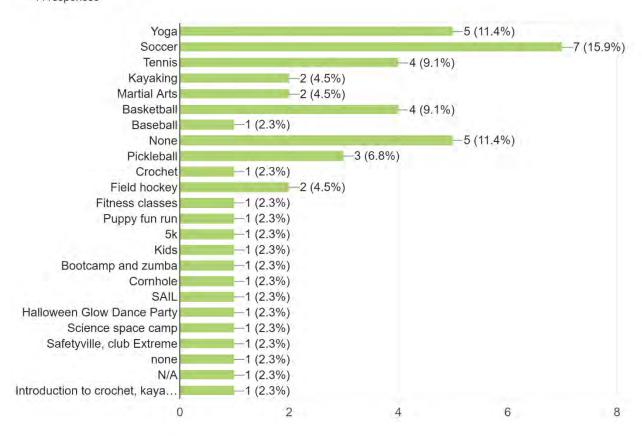
# 1.) What youth program(s) did your family participate in this year?

183 responses

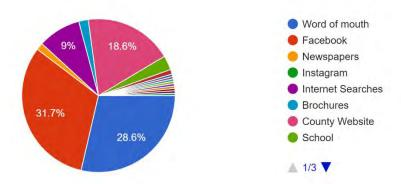
```
Summer Camps
                                                                                   -51 (27.9%)
                               4 (2.2%)
                  Dance
                                    -9 (4.9%)
                Wrestling
                 Hockey
                                 6 (3.3%)
                  Tennis
                                       -12 (6.6\%)
            Flag Football
                                                       26 (14.2%)
                 Baseball
                                 6 (3.3%)
      Pre-School Classes
                                      10 (5.5%)
              Martial Arts
                             2 (1.1%)
                     Golf
                             2 (1.1%)
       Elementary Movers
                                            -16 (8.7\%)
                Lacrosse
                                                           29 (15.8%)
      Sports & Arts Clubs
                                        12 (6.6%)
High School Sports Lea..
                                                    23 (12.6%)
                  Soccer
                                 6 (3.3%)
                Wiffle ball
                              -4 (2.2%)
               Basketball
                           3 (1.6%)
                    Tball 2 (1.1%)
          Puppy Fun Run 1 (0.5%)
                 Football 2 (1.1%)
                  soccer 1 (0.5%)
Track & Field and Baske...
                          -1 (0.5\%)
             Field hockey 1 (0.5%)
                   Cheer 1 (0.5%)
    Fall Soccer skills clinic 1 (0.5%)
    soccer; indoor soccer 1 (0.5%)
     Art class/slime camp 1 (0.5%)
                    None 1 (0.5%)
              Track Clinic 1 (0.5%)
                Wiffleball 1 (0.5%)
                Volleyball 1 (0.5%)
        Wolf pack football -1 (0.5%)
            Indoor soccer 2 (1.1%)
              Fall soccer 1 (0.5%)
             Arts & crafts 1 (0.5%)
                Pickleball 1 (0.5%)
        Wolfpack Football 1 (0.5%)
     Use your Imagination 1 (0.5%)
Speed and agility clinic,... 1 (0.5%)
                    Track 1 (0.5%)
            Tacke football 1 (0.5%)
        Velocity track club ─1 (0.5%)
  Wiffleball and Safetyville 1 (0.5%)
       Pole vaulting clinic 1 (0.5%)
         Basketball camp 1 (0.5%)
Wiffle Ball T-Ball and run... ►1 (0.5%)
     Summer field hockey -1 (0.5%)
Track and speed and ag... 1 (0.5%)
 track with Travon Morgan 1 (0.5%)
Girls field hockey, Track... 1 (0.5%)
Two-year old t-ball wiffle... 1 (0.5%)
Intro Crochet , cardiokic... 1 (0.5%)
Track and Field Velocity... 1 (0.5%)
            Safety Camp 1 (0.5%)
                                              20
                                                                    40
                                                                                          60
```

# 2.) What adult program(s) did your family participate in?

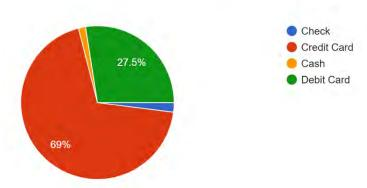
44 responses



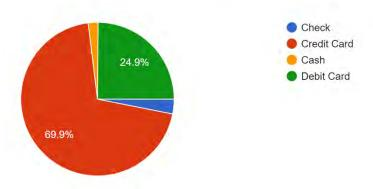
# 3.) How do you usually hear about Parks and Recreation events and programs? 199 responses



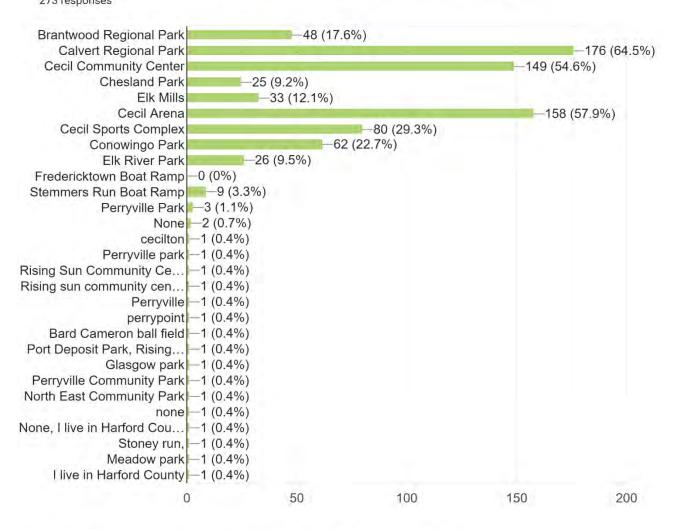
4.) If there is a fee for a program, what would be the most convenient way for you to pay? 200 responses



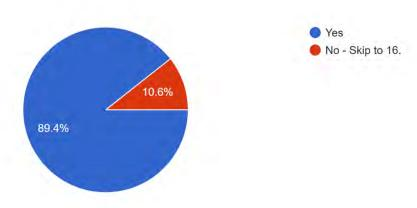
5.) If there is a fee for a program, what would be the most convenient way for you to pay? 193 responses



# 6.) Please select the County Park(s) that are located within 10 miles of your residence. 273 responses

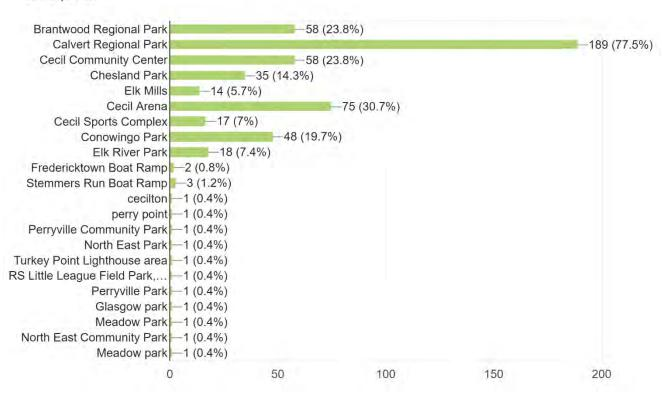


# 7.) Do you or a household member use any of the County Parks? 273 responses



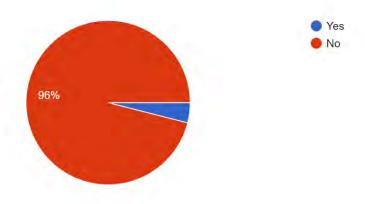
### 8.) Please select the County Park(s) you use.

244 responses

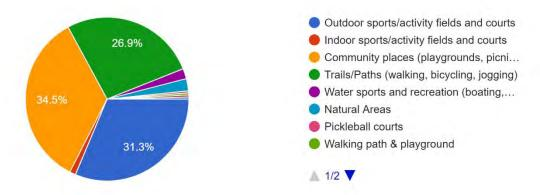


9.) Do you or any members of your household have any disabilities that require a need for ADA - accessible facilities or services?

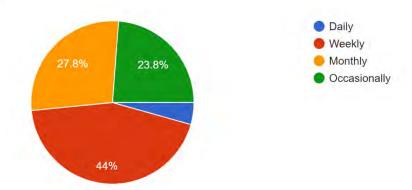
252 responses



# 10.) What facilities or amenities do you use most often when you visit a park? <sup>249</sup> responses

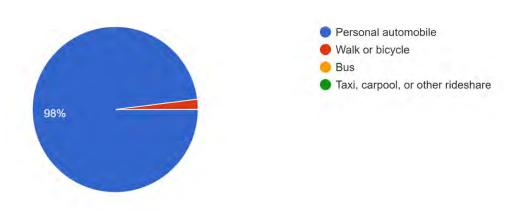


# 11.) How often do your visit our County Parks? 252 responses

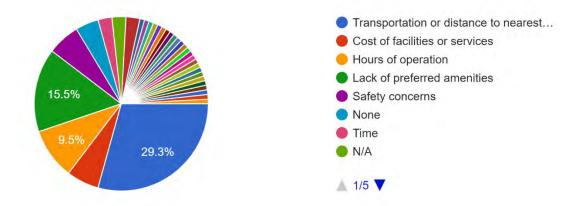


# 12.) What mode of transportation do you use most frequently to access parks or recreation facilities?

250 responses



# 13.) Are there any obstacles that prevent you from using parks or facilities more frequently?



### 14.) What additional activities/ events would be of interest to you in County Parks? -

### Please List:119 responses - Top 10 Responses

More Kids Events/Community Days

After School Activities

More Youth Sports

More Playgrounds

More Shade

Pickleball

Drop In Sports for Youth

**Adult Sports Leagues** 

**Obstacle Course** 

Bike Trails

## 15.) What additional facilities/amenities would you like to see in our parks? - Please

### List: 120 responses - Top 10

Restrooms

Playgrounds

Pavilions/Shaded space

Pickleball Courts

**Natural Trails** 

More Turf Fields

Kayak Trails

Picnic Areas

More Disc Golf Courses

Splashpad

### 16.) How would you like to see undeveloped parkland used?273 responses - Top10

### Responses

Trails

Playgrounds

Kept as Natural Areas

Sports Fields

Picnic Areas

**Community Gardens** 

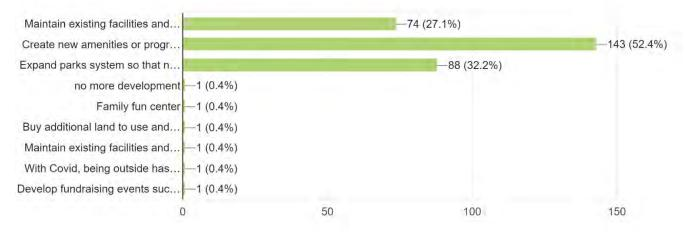
Nature Viewing

**Recreation Center** 

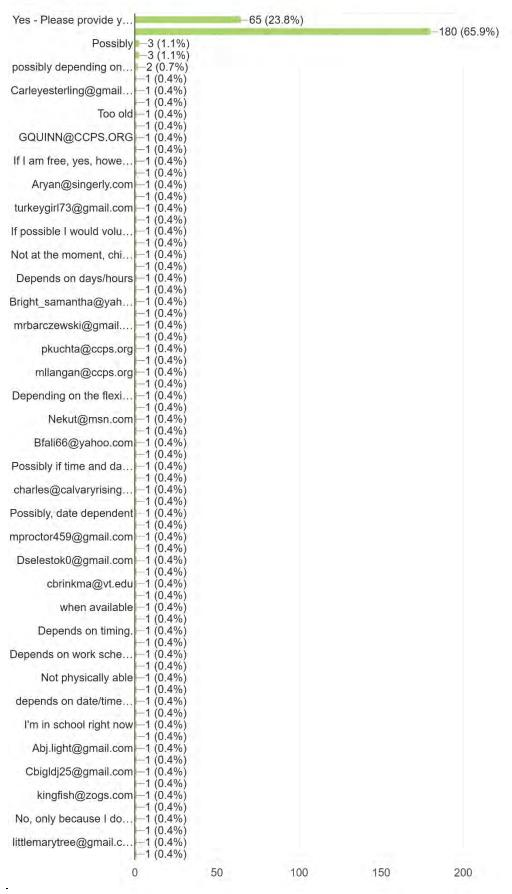
**Disc Golf Courses** 

Special Events

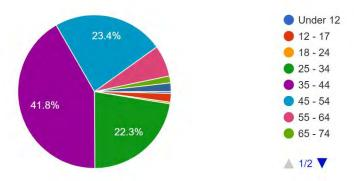
17.) If you were in charge of funding for parks and recreation facilities, programs, and services, what would your priorities be? Please check the m...t statement below: (Budget impact in parentheses <sup>273</sup> responses



# 18.) Would you be willing to volunteer for park maintenance work days? 273 responses

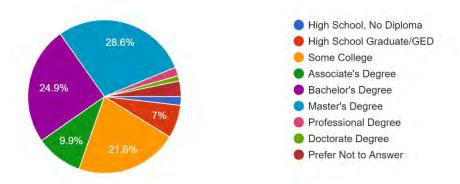


### Age 273 responses

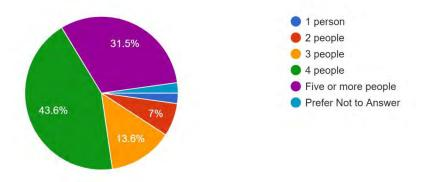


What is the highest degree or level of school you have completed? If currently enrolled, mark the previous grade or highest degree received.

273 responses

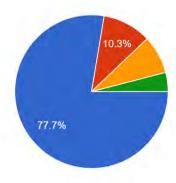


Please list the number of people, including yourself, living in your household. 273 responses



### Is your Home:

273 responses

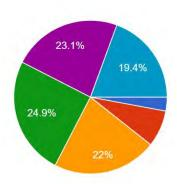


#### Owned by yourself?

- Owned by someone in your household?
- Rented Space?
- Prefer Not to Answer

### What is your total household Income?

273 responses

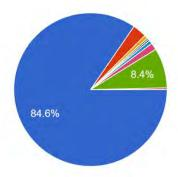




- \$25,000 \$49,000
- \$50,000 \$99,999
- \$100,000 \$149,999
- 9 \$150,000 or more
- Prefer Not to Answer

### What is your race or ethnicity

273 responses



### White or Caucasion

- Black or African American
- Hispanic or Latino
- Asian
- American Indian or Alaska Native
- Native Hawaiian or Pacific Islander
- Other Race or Multiple Races
- Prefer Not to Answer
- Mediterannean

# **Apendix D - Cecil County Park Inventory**

Bis Name		1		I	1		1 1		Multi-	Baseball/	1 1			1
Site Name   Acces   Facilities   Facilities			Indoor	Picnic						-				
Continuing   Con	Site Name	Acres			Playgrounds	Trails	Boat Ramp	Fishing	-		Basketball	Tennis	Dog Park	Other
Section   1.7.6					11176					(0)				
Second Process   150		126.9			Х	1		Х						Disc Golf
Table   Tensor   Te				Х		1			Х		Х			
Control   Cont														,
Commonting Park   20,57	Cecil Arena		Х						Х					Indoor Synthetic Turf, Meeting Space
Execution	Conowingo Park			Х	Х	1			Х	Х				, , , , , , , , , , , , , , , , , , , ,
Orinnes Ballifield	Cecil Sports Complex	20.5		Х					Х	Х				
Decision of Mink   16-5	Johnnies Ballfield									Х				
The stand Polish   16.4	Cecil Community Center	17.5	Х	Х	Х	0.5		Х		Х		Х		
Set	Chesland Park	164.5		Х	Х				Х					
Selection   Sele	Elk Mills Community Park	6		Х	Х									
The Rever Park	Fletchwood Community Park	25.2		Х	Х						Х			
The Rever Park	Harbor View Community Park	0.2			Х						Half Ct.			
Stemmers Num Foat Ramp	Holly Tree Park	1.1												Christmas Tree Lighting Dec-Jan
Interest	Elk River Park	68.9		Х	Х		Х	Х						
Available   Country   Co	Stemmers Run Boat Ramp	22.5					Х	Х						
North East High School Synthetic Turf   2	Fredericktown Boat Ramp	0.1					Х	Х						
No Manor High School Synthetic Turf   2	Rowlandsville Fishing Park	0.13						Х						
Permytein High School Synchetic Turf   2	North East High School Synthetic Turf	2												
Patters   Percyclic   10.8	Bo Manor High School Synthetic Turf	2												
Stoney Rank   30.5	Perryville High School Synthetic Turf	2												
Wallace-Carters Mill Park   27.6	Patterson Property Perryville	10.8												
Municipalities	Stoney Run Park	30.5												Open Space
Cecition	Wallace-Carters Mill Park	27.6												Open Space
Cecition fown Park   33	Municipalities													
Charlestown	<u>Cecilton</u>													
Stone Wharf   0.8	Cecilton Town Park	33		Х	Х					Х	Х	Х		Concessions, Exercise Area
Veteran Park	<u>Charlestown</u>													
Athletic Complex 4.75	Stone Wharf	0.8						Х						Wedding Venue
Sairgreen Park   0.75	Veterans Park			Х			Х							Beach
Peach, Swimming   Peach, Swimming   Peach, Swimming	Athletic Complex	4.75				1				Х	Х	Х		Fitness Stations
Trinity Woods Playground	Fairgreen Park	0.75			Х									
Trinity Woods Playground	Foot Log	1.3												Beach, Swimming
Avalon	Trinity Woods Playground				Х									
Dead End Beach   Dead	Lot B	1.3												Parking/Open Space
Boat Pier, 36 Slips	Avalon	5.3												
Chesapeake City   Sen Cardin Trail   Sen Cardin T	Dead End Beach	0.2												
Seen Cardin Trail	630 Water Street	0.6												Boat Pier, 36 Slips
Chesapeake City Park	Chesapeake City													
Pell Garden	Ben Cardin Trail					1.8								
Elkton	Chesapeake City Park	11.5			Х					Х				
Elkton Communit Center   2.382   X	Pell Garden													Band Shell
Marina Park  Is   Sand Volleyball Ct  Mackall Street Park  I. Evans McKinney/Hatchery Park  Delancy Village Park  Hollingsworth Manor Park  Is   Sand Volleyball Ct  X	Elkton													
Iohn P Stanley Memorial Park  Mackall Street Park  I. Evans McKinney/Hatchery Park  I. Industry Park  I. Evans McKinney/Hatchery Par		2.382	Χ								Х			Indoor Community Center
Mackall Street Park         2         Street Park         110         X <t< td=""><td>Marina Park</td><td>18</td><td></td><td></td><td></td><td></td><td></td><td></td><td></td><td></td><td>X</td><td>X</td><td></td><td></td></t<>	Marina Park	18									X	X		
Mackall Street Park         2         Street Park         110         X <t< td=""><td>John P Stanley Memorial Park</td><td>92</td><td></td><td>Х</td><td>Х</td><td>0.85</td><td></td><td></td><td>X</td><td></td><td>X</td><td></td><td></td><td>Sand Volleyball Ct</td></t<>	John P Stanley Memorial Park	92		Х	Х	0.85			X		X			Sand Volleyball Ct
Turnquist Park 0.1 X S S S S S S S S S S S S S S S S S S	Mackall Street Park	2												
Turnquist Park 0.1 X S S S S S S S S S S S S S S S S S S	J. Evans McKinney/Hatchery Park				X				X				Х	
Hollingsworth Manor Park 11 X I I I I I I I I I I I I I I I I I	Turnquist Park				X									
Hollingsworth Manor Park 11 X I I I I I I I I I I I I I I I I I	Delancy Village Park	4.4			X									
doward's Pond 26.8 X	Hollingsworth Manor Park				X									
2010 / / / / / / / / / / / / / / / / / /	Howard's Pond	26.8		Х				Х						

# **Apendix D - Cecil County Park Inventory**

								Multi-	Baseball/				
		Indoor	Picnic					Purpose	Softball				
Site Name	Acres	Facilities	Facilities	Playgrounds	Trails	Boat Ramp	Fishing	Fields	Field(s)	Basketball	Tennis	Dog Park	Other
North East													
													ADA Playground, Grills, Floating Pier, Soft Launch,
North East Community Park	10.44		Х	Х	0.21		X	Х					Rest Rooms
Herring Snatcher Park	2.6		Х										
Turner Park	3.61								Х	Х			
Perryville	4.50.5		.,	,,				.,		,,			
Perryville Community Park	168.5		Х	Х	1.8	,,	Х	Х	Х	Х	Х		Soft Launch
Boat Ramp Park	1.8 1.84			V	0.13	Х							ADA Restrooms
Lower Ferry Park Rodgers Tavern/Lower Ferry Pier	2.17			Х	0.3		X						Bandshell, ADA Restrooms Pier, 14 Finger Slips, Restrooms
Perryville Mini Park	2.17				0.25		^						Closed
Ice House Park	5.45		Х		0.1		Х						Closed
Port Deposit	3.43		Λ		0.1		Λ						
<u> </u>													Visitors Center, Map Turtle Research Center,
Marina	3.88			х	1	х	X						Comfort Station
Tot Lot	0.25			X	<del></del>								
Mid-Town Basketball Court	0.08									Х			
Earline Brown Park	0.45		Х	Х									Grills
Rising Sun													
Richardson Park	1.9			Х									
Rising Sun Community Pond	2.4						Х						
Triangle Dog Park	9.91											Х	
Veterans Community Park	9.9		X	X									
<u>State</u>													
Earleville WMA	196.354												Hunting, wildlife viewing, hiking
Elk Mills Community Park	25.258												Open Space
Elk Neck State Forest	3328.190				28								Shooting range, hunting, hiking, wildlife viewing
Elk Neck State Park	2508.600		Х		12	X	Χ						Camping, hikining, wildlife viewing, swimming
Fair Hill NRMA	5516.590	Χ	Х		80		Χ						Turf course, hunting, hiking, wildlife viewing
Grove Farm WMA	739.870												Hunting, wildlife viewing, hiking
Old Bohemia WMA	994.940												Hunting, wildlife viewing, hiking
Susquehanna State Park	126.740												Wildlife viewing, hiking
Susquenanna State Fark	120.740												whalle viewing, liking
Bohemia	460.000												Development for Strategic Plan has been initiated
<u>Federal</u>	400.000												bevelopment for strategie i fan has been initiated
C&D Canal Wildlife Area	47.550												Wildlife viewing
													=
Canal National Wildlife Refuge	277.900						Х						Hunting, wildlife viewing, fishing,
Courthouse Point WMA	352.570						X						Hunting, wildlife viewing, fishing
Elk Forest WMA	240.340						X						Hunting, wildlife viewing, fishing
Garrett Island	177.470						X		<u> </u>	<u>                                     </u>			Wildlife viewing
Grove Neck Wildlife Sanctuary	136.860												Waterfowl hunting in approved blinds
Stemmers Run WMArea	844.800						Х						Hunting, wildlife viewing, fishing
US Reservation on the C&D Canal	454.370						X						Wildlife viewing
Welch Point Managed Hunting Area	143.910												Hunting, wildlife viewing, fishing
vveich Follit Mallageu Hufftling Afea	145.910						Х		1				manding, whome viewing, naming
									<u> </u>				

# **APPENDIX E**

# Cecil County 2022 Land Preservation, Park and Recreation Plan LPPRP Content Overview

The data collected from this survey will be instrumental in the County's comprehensive Parks and Recreation planning efforts for the next five years. The validity and reliability of the information provided will be crucial to future funding allocations, open space acquisitions, and facility development projects for both the County and the Municipalities that reside within.

ł.	Municipality: Cecilton
11,	Parks and Recreation Administrative Body: a. Parks and Recreation Board: Y / N b. Parks and Recreation Department: Y / N
III.	Inventory of Existing Public Parks and Recreation Facilities  a. Please provide existing public Parks and Recreation facilities owned and maintained by your Municipality. Please see the Parks/Facility Audit Form on page 2.
IV.	Financials  a. Annual Budget allocated toward Parks and Recreation: \$ \( \frac{\psi}{2} \) Greneral Mainter  b. Grant Funding Sources Utilized: \( \frac{\psi/\k}{2} \)
V.	Include updated user demand analyses (estimated):  a. Demographic served  b. Annual user rate  c. Peak user days  d. Peak user times
VI.	Include quantitative data measuring deficiencies in levels of service and opportunities, examples to include:  a. Budget constraints  b. Staffing constraints  c. Marketing
VII.	Goals and Strategies to address deficiencies and improve user experience.
VIII.	Current projects:
IX.	What Park or Facility would you like to complete if funding were available in the next 5 years?  Fishing Pond Shate Park

# Cecil County 2022 Land Preservation, Park and Recreation Plan Park/Facility Audit

	Yes	No	<b>Total Number</b>	
Park/Facility Features Softball/Baseball Fields	/		Ч	1
Multi-Purpose Fields	1			1
Tennis Courts	1			1
Basketball Courts Outdoor	1		2	†
Basketball Courts Indoor		/		1
Tot Lots (3-5 y/o)	1		2_	1
Playgrounds (5-12 y/o)		1		
Sensory Playgrounds		/		
Walking Paths/Trails (miles)				Total Miles: N/A
Volleyball Courts		/		Total Miles. 1971
Pavilions	1	_		
Pickleball Courts		/		1
Farmers Markets		/		
Rest Rooms With Running Water		1		
Concessions		/		1
Boat Ramps				
Soft Launches Kayak/Canoe		/		
Beaches		/		Total Feet: N/A
Fishing Piers		/		Total Foot: 10/1
Skate Parks				
Fishing Ponds		V		
Community Gardens				
Dog Parks		1		
Pools		<b>V</b>		
Amphitheater		/		
Community / Rec Center	<b>V</b>			

Feel free to include any park/facility photos you would like added to the 2022 LPPRP.

# Cecil County 2022 Land Preservation, Park and Recreation Plan LPPRP Content Overview

The data collected from this survey will be instrumental in the County's comprehensive Parks and Recreation planning efforts for the next five years. The validity and reliability of the information provided will be crucial to future funding allocations, open space acquisitions, and facility development projects for both the County and the Municipalities that reside within.

Municipality: Town of Charlestown

Parks and Recreation Administrative Body: a. Parks and Recreation Board: Y / N

b. Parks and Recreation Department: Y / (N)

I.

II.

10.	Inventory of Existing Public Parks and Recreation Facilities  a. Please provide existing public Parks and Recreation facilities owned and maintained by your Municipality. Please see the Parks/Facility Audit Form on page 2.
IV.	Financials  a. Annual Budget allocated toward Parks and Recreation: \$\frac{\pmu}{123670}\$  b. Grant Funding Sources Utilized: Town Budget as expense.  No grants Currently.
V,	Include updated user demand analyses (estimated):  a. Demographic served  b. Annual user rate  c. Peak user days Friday, Saturday, Sunday + Monday  d. Peak user times
VI.	Include quantitative data measuring deficiencies in levels of service and opportunities, examples to include:  a. Budget constraints  b. Staffing constraints  c. Marketing
VII.	Goals and Strategies to address deficiencies and improve user experience used Acts We have budget Constraints as we try to have bands a getwing for our residents. We do not have any staff for Rechalisms  + we use our town Hall Admin Staff for marketing on our website + facebook
VIII.	equipment for our events.
IX.	What Park or Facility would you like to complete if funding were available in the next 5 years?  We would like to develop Avalon Park for weddings + other events. We would like to use the Building at Park for Children Nature events

	×			

# Cecil County 2022 Land Preservation, Park and Recreation Plan Park/Facility Audit

Park/Facility Features	Yes	No	<b>Total Number</b>	
Softball/Baseball Fields	1			1
Multi-Purpose Fields			1	
Tennis Courts	1		2	
Basketball Courts Outdoor	V		2	
Basketball Courts Indoor				
Tot Lots (3-5 y/o)		V		
Playgrounds (5-12 y/o)	V		2	
Sensory Playgrounds				
Walking Paths/Trails (miles)				Total Miles: .026
Volleyball Courts				
Pavilions	V			
Pickleball Courts	V		2	
Farmers Markets		V		
Rest Rooms With Running Water			1	
Concessions				
Boat Ramps			1	
Soft Launches Kayak/Canoe			1	
Beaches				Total Feet: (97
Fishing Piers			1	4.1
Skate Parks		V	But gethugo	ne
Fishing Ponds		/	0-0	
Community Gardens		V		
Dog Parks		1		
Pools		V		
Amphitheater				
Community / Rec Center				

Feel free to include any park/facility photos you would like added to the 2022 LPPRP.

#### **Ella Briones**

From:

f.vari@chesapeakecity-md.gov

Sent:

Monday, April 26, 2021 2:34 PM

To:

Ella Briones

Subject:

FW: RE: Cecil County Parks and Recreation

**CAUTION:** This email originated from outside of Cecil County IT Network Systems. **Reminder:** <u>DO NOT</u> click links or open attachments unless you recognize the sender and know that the content is safe. Report any suspicious activities to the IT Department.

**CAUTION:** This email originated from outside of Cecil County IT Network Systems. **Reminder:** <u>DO NOT</u> click links or open attachments unless you recognize the sender and know that the content is safe. Report any suspicious activities to the IT Department.

Ms. Briones here is a list that you requested.

### Ferry Slip Park

- Children's playground
- Picnic area
- Horseshoe pits

#### **Becks Landing**

- · Waterfront promenade with gardens
- Transient boating
- Water taxi (to north side of canal)

#### Chesapeake City Boat Ramp

· Town is managing boat ramp for Corp of Engineers

#### Chesapeake City Little League Complex

- Little League fields, concession stand, and bathrooms
- Children's playground

#### Ben Cardin Trial

- Biking hiking trail to Delaware City
- Water taxi (to south side of canal)

#### Union Street Park

Waterfront park and overlook

#### Helen Titter Park

· Children's playground

- Basketball court
- Baseball and soccer field
- Restroom
- Pavilion and picnic area
- Hiking Trails

If there is anything else i can help you with please feel free to contact me.

Frank Vari, Town Council - Parks & Rec Chesapeake City 302-563-6360/410-885-2161

The Hidden Treasure of the Chesapeake

From: f.vari@chesapeakecity-md.gov <f.vari@chesapeakecity-md.gov>

**Sent:** Friday, April 23, 2021 9:43 AM **To:** r.bernstine@chesapeakecity-md.gov

Subject: FW: Cecil County Parks and Recreation

Rob, we need respond to this. Can you make me a list of each park with a inventory.

Thank You Frank V. ----Original Message----

From: "Ella Briones" <EBriones@ccgov.org> Sent: Thursday, April 22, 2021 8:40am

To: "f.vari@chesapeakecity-md.gov" <f.vari@chesapeakecity-md.gov>

Subject: Cecil County Parks and Recreation

#### Good Morning Frank,

Cecil County Parks and Recreation is working on the 2022 Land Preservation Parks and Recreation Plan. The LPPRP allows local jurisdictions to plan for improving natural resources and agricultural land preservation. One of the items we'll need to provide is an inventory of parks, amenities, and recreation facilities for each municipality. Would you have some availability to speak by phone next week?

#### Thank you.

Ella Briones
Administrative Budget Assistant
Cecil County Parks and Recreation
(410) 996–8103 Work
(800) 532-2298 Fax
ebriones@ccgov.org
200 Chesapeake Blvd., Ste. 1200
Elkton, MD 21921



# Cecil County 2022 Land Preservation, Park and Recreation Plan LPPRP Content Overview

The data collected from this survey will be instrumental in the County's comprehensive Parks and Recreation planning efforts for the next five years. The validity and reliability of the information provided will be crucial to future funding allocations, open space acquisitions, and facility development projects for both the County and the Municipalities that reside within.

I.	Municipality: Town of ElKton
11.	Parks and Recreation Administrative Body:  a. Parks and Recreation Board: Y / N  b. Parks and Recreation Department: Y / N
Шх	Inventory of Existing Public Parks and Recreation Facilities  a. Please provide existing public Parks and Recreation facilities owned and maintained by your Municipality. Please see the Parks/Facility Audit Form on page 2.
IV.	Financials  a. Annual Budget allocated toward Parks and Recreation: \$ 430,000.  b. Grant Funding Sources Utilized: Community Parks and Playgrands, CDBG
V.	Include updated user demand analyses (estimated):  a. Demographic served - all ages, rates, gender  b. Annual user rate - TBD with opening of NCC- currenty 200+ users per week  c. Peak user days Monday - Saturday  d. Peak user times $gam - 9pm$
VI.	Include quantitative data measuring deficiencies in levels of service and opportunities, examples to include:  a. Budget constraints  b. Staffing constraints  c. Marketing
VII.	Goals and Strategies to address deficiencies and improve user experience.
VIII.	Current projects:
IX.	What Park or Facility would you like to complete if funding were available in the next 5 years?  Neighborhood Community Center
	Meadow Park

# Cecil County 2022 Land Preservation, Park and Recreation Plan Park/Facility Audit

Number of Parks:		
Total Number of Acres:	257	+

Park/Facility Features	Yes	No	Total Number	1
Softball/Baseball Fields		X		
Multi-Purpose Fields	X		8	
Tennis Courts	X		b	
Basketball Courts Outdoor	X		2	
Basketball Courts Indoor	X			
Tot Lots (3-5 y/o)	χ		2	
Playgrounds (5-12 y/o)	X		2	
Sensory Playgrounds		X		Paved
Walking Paths/Trails (miles)	X			Total Miles: 0.8 m
Volleyball Courts	X		3	
Pavilions	X	5		
Pickleball Courts	X		6	
Farmers Markets		Х		
Rest Rooms With Running Water	X		4	
Concessions		X		
Boat Ramps		X		
Soft Launches Kayak/Canoe	X		1	
Beaches		Х		Total Feet:
Fishing Piers		X		
Skate Parks		X		
Fishing Ponds	Х		2	
Community Gardens		X		
Dog Parks	X			
Pools		X		
Amphitheater		X		
Community / Rec Center	X			

Feel free to include any park/facility photos you would like added to the 2022 LPPRP.



### Cecil County 2022 Land Preservation, Park and Recreation Plan LPPRP Content Overview

The data collected from this survey will be instrumental in the County's comprehensive Parks and Recreation planning efforts for the next five years. The validity and reliability of the information provided will be crucial to future funding allocations, open space acquisitions, and facility development projects for both the County and the Municipalities that reside within.

I.	Municipality:The Town of North East
II.	Parks and Recreation Administrative Body: a. Parks and Recreation Board: Y / N b. Parks and Recreation Department: Y / N
III.	Inventory of Existing Public Parks and Recreation Facilities  a. Please provide existing public Parks and Recreation facilities owned and maintained by your Municipality. Please see the Parks/Facility Audit Form on page 2.
IV.	Financials  a. Annual Budget allocated toward Parks and Recreation: \$  b. Grant Funding Sources Utilized: DNR-playground equip. (within last 5 years)  There was grant funding years ago for the other parks, but source unknown
V.	Include updated user demand analyses (estimated):  a. Demographic served Local residents, adjoining town residents, tourists  b. Annual user rate 50,000  c. Peak user days All days, however, summer events have increased population on weekends  d. Peak user times 7:00 am to dusk
VI.	Include quantitative data measuring deficiencies in levels of service and opportunities, examples to include:  a. Budget constraints b. Staffing constraints c. Marketing
VII.	Goals and Strategies to address deficiencies and improve user experience.  Critical Area Circuit Rider Grant-to employ someone to obtain and manage grants  Sustainable Community Status with the Maryland Dept. of Planning (DHCD)
VIII.	Current projects: 59 Acre Nature Preserve: Currently raw land which was recently deeded to the Town. Also, North East Community Park, Rain Garden extension
IX.	What Park or Facility would you like to complete if funding were available in the next 5 years?  59 Acre parcel: Preservation Park with passive recreation
	Turner Park: Update ballfield to include H/C accessibility and bleachers, etc.
	Both will need funding for concept plans and subsequent implementation.

# Cecil County 2022 Land Preservation, Park and Recreation Plan Park/Facility Audit


,	NE Community Park @10 acres
Number of Parks: 4	Turner Park 3.6 acres Herring Snatchers Park 2.6 acres Newly acquired land 59 acres
Total Number of Acres: 75	Newly acquired land 59 acres


Park/Facility Features	Yes	No	Total Number	
Softball/Baseball Fields	~		1	
Multi-Purpose Fields	~		1	Ī
Tennis Courts		~		1
Basketball Courts Outdoor		~		1
Basketball Courts Indoor		~		
Tot Lots (3-5 y/o)	~		1	1
Playgrounds (5-12 y/o)	~		1	1
Sensory Playgrounds		~		
Walking Paths/Trails (miles)	~		1	Total Miles: 1-2
Volleyball Courts	~		1	
Pavilions	~		3	1
Pickleball Courts		~		
Farmers Markets		1		Î
Rest Rooms With Running Water	~		1	İ
Concessions		~		
Boat Ramps		~		
Soft Launches Kayak/Canoe	~		1	
Beaches		~		Total Feet:
Fishing Piers	~		1	
Skate Parks		~		
Fishing Ponds		~		
Community Gardens		~		
Dog Parks		~		
Pools		~		
Amphitheater		~		
Community / Rec Center		~		

mments:		

Feel free to include any park/facility photos you would like added to the 2022 LPPRP.


PHOTOS ATTACHED






North East Town Park

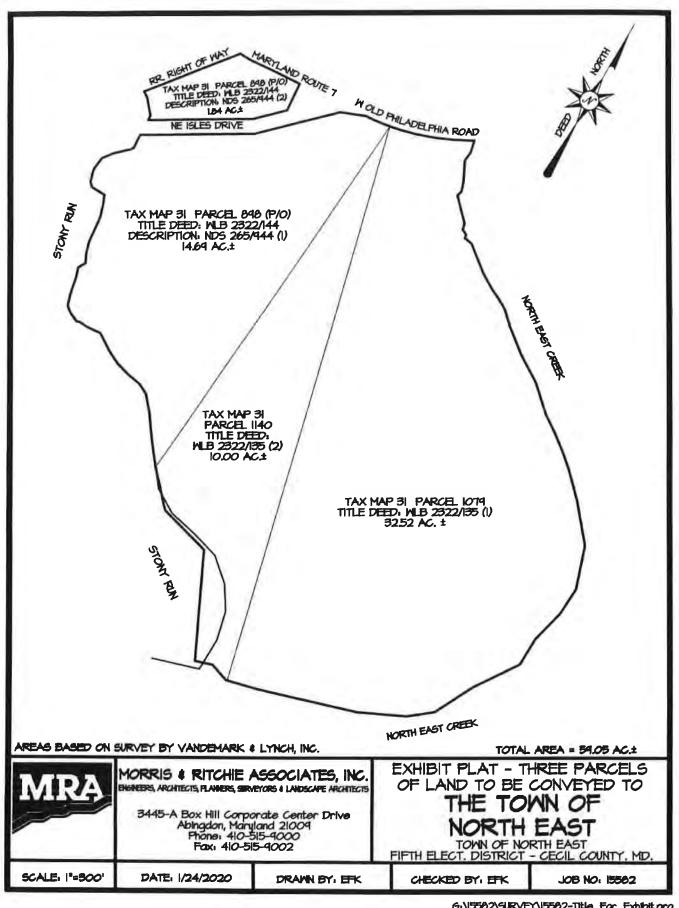
Our Town Park is located on the picturesque North East River. The North East River which is a tributary of the Chesapeake Bay is well known for fishing, crabbing, bird watching, kayaking and boating. The North East Town Park is playground, kayak & canoe launch and beach. In addition, the park hosts the Upper Bay Museum and the Upper Chesapeake Boat Builders School. This year North East hosted the 2015 HUK Performance Fishing Bassmaster Elite August 13 – 16, 2015 at the Town Park.











## Cecil County 2022 Land Preservation, Park and Recreation Plan LPPRP Content Overview

The data collected from this survey will be instrumental in the County's comprehensive Parks and Recreation planning efforts for the next five years. The validity and reliability of the information provided will be crucial to future funding allocations, open space acquisitions, and facility development projects for both the County and the Municipalities that reside within.

1.	Municipality: 1000 of terryulle
II.	Parks and Recreation Administrative Body: a. Parks and Recreation Board: Y / N b. Parks and Recreation Department: Y / N
Ш.	Inventory of Existing Public Parks and Recreation Facilities  a. Please provide existing public Parks and Recreation facilities owned and maintained by your Municipality. Please see the Parks/Facility Audit Form on page 2.
IV.	Financials  a. Annual Budget allocated toward Parks and Recreation: \$ 269,962.00  b. Grant Funding Sources Utilized: Program Open Source  Community Legacy Source, MHAA Good,
V.	Include updated user demand analyses (estimated):  a. Demographic served - Families  b. Annual user rate - 70,000  c. Peak user days - Schoolang Sounday  d. Peak user times - 7am - 9am Spm - 5pm
VI.	Include quantitative data measuring deficiencies in levels of service and opportunities, examples to include:  a. Budget constraints  b. Staffing constraints  c. Marketing
VII.	Goals and Strategies to address deficiencies and improve user experience.
VIII.	Current projects: None
IX.	What Park or Facility would you like to complete if funding were available in the next 5 years?

	Si de la constante de la const		

# Cecil County 2022 Land Preservation, Park and Recreation Plan Park/Facility Audit

Park/Facility Features	Yes	No	<b>Total Number</b>	
Softball/Baseball Fields	1		5	
Multi-Purpose Fields				
Tennis Courts			2	
Basketball Courts Outdoor			Ä	
Basketball Courts Indoor				
Tot Lots (3-5 y/o)	1			
Playgrounds (5-12 y/o)	7			
Sensory Playgrounds			•	
Walking Paths/Trails (miles)				Total Miles: 350
Volleyball Courts			9	
Pavilions			3	
Pickleball Courts				
Farmers Markets				
Rest Rooms With Running Water				
Concessions	,			
Boat Ramps				),
Soft Launches Kayak/Canoe				
Beaches				Total Feet:
Fishing Piers				
Skate Parks				
Fishing Ponds	,			
Community Gardens				
Dog Parks				
Pools	/			
Amphitheater				
Community / Rec Center				

Feel free to include any park/facility photos you would like added to the 2022 LPPRP.

	2			

#### Cecil County 2022 Land Preservation, Park and Recreation Plan

#### LPPRP Content Overview

The data collected from this survey will be instrumental in the County's comprehensive Parks and Recreation planning efforts for the next five years. The validity and reliability of the information provided will be crucial to future funding allocations, open space acquisitions, and facility development projects for both the County and the Municipalities that reside within.

- I. Municipality: Town of Port Deposit
- II. Parks and Recreation Administrative Body:
  - a. Parks and Recreation Board: Y / N (however, there is a P&R Committee of 2 Council members.)
  - b. Parks and Recreation Department: Y / N
- III. Inventory of Existing Public Parks and Recreation Facilities
  - a. Please provide existing public Parks and Recreation facilities owned and maintained by your Municipality. Please see the Parks/Facility Audit Form on page 2.

Marina Park - South Main Street

Rice Tot Lot (and Dog Park 6/1/2021) - North Main Street

Basketball Court - North Main Street

Spot in the Rock – Race Street

Hopkins Quarry Property – North Main Street to VFW – no development plans at this time

#### IV Financials

- a. Annual Budget allocated toward Parks and Recreation: \$5,000 depends on project maintenance is included in the Public Works budget
- b. Grant Funding Sources Utilized: <u>DNR Program Open Space and DNR Community</u> Parks and Playground
- V. Include updated user demand analyses (estimated):
  - a. Demographic served: 650 residents plus surrounding area and out of State visitors for boat launch
  - b. Annual user rate: Annual parking permit for boat trailers in Marina Park \$50/year or daily pass \$10
  - c. Peak user days: Friday through Sunday
  - d. Peak user times: dawn to dusk
- VI. Include quantitative data measuring deficiencies in levels of service and opportunities, examples to include:
  - a. Budget constraints:

Replacement cost for playground surfacing material – very expensive and surface maintenance is required in all playgrounds annually.

Funding for planning – specifically new design for Marina Park based on Master Waterfront Plan recommendations and Hopkins Quarry

Weed Control – struggle with weed control and finding resources to meet the spraying requirements in public areas

b. Staffing constraints:

Operation of the Visitor Center in Marina Park – difficult to recruit volunteers to open the Visitor Center on weekends – no budget to hire employee. Towson University students are in the Visitor Center during the turtle's nesting season and are willing to provide education for visitors; however, they are not willing to "work" the Visitor Center. Town has 2 public works employees who are responsible for all park maintenance including the comfort station.

Limited staff resources with public park knowledge or expertise to operate effectively or efficiently.

Annual Clean-up – Rely on volunteer effort to do annual turtle beach and park clean-up.

- c. Marketing:
  - No funding or resources for marketing other than the town media sites. No funding for new park signage, welcome to town signage, street banners, etc.
- VII. Goals and Strategies to address deficiencies and improve user experience.

  The deficiencies are an ongoing struggle to address. We do not have a "pro-active" approach to seeking solutions to these issues. Problems are addressed on an emergency basis to meet minimum requirements. Limited staff resources with public park knowledge or expertise to operate effectively and efficiently.
- VIII. Current projects: Public dog park area addition to the Rice Tot Lot on North Main Street –
  anticipate completion by June 1, 2021.

  Park improvements to Spot in the Rock off Race street for repair to the pedestrian bridge
  and Rock Run embankment, repair and restoration of 2 wood park benches, and
  installation of court lines on the outdoor basketball court.

  Grant application submitted to Delmarva Sustainable Community Program for 8 new picnic
  tables along the waterfront in Marina Park.
- What Park or Facility would you like to complete if funding were available in the next 5 years? Follow up on the Master Waterfront Plan for Marina Park to develop plans to move the boat launch, repair/replace retaining wall along the Susquehanna River, install fishing pier and improve fishing area along the shoreline, and reduce nuisance flooding of the promenade and playground.
  Start planning effort for new park on the Hopkins Quarry property off North Main Street. Acquire vacant and abandoned property at 41 N. Main Street from Cecil County for demolition to add to the Rice Tot Lot. This would provide access to the park area directly from Main Street.

#### Park/Facility Audit

Number of Parks: 6

Total Number of Acres: approximately 35 including undeveloped Hopkins Quarry park area.

Park/Facility Features	Yes	No	Total Number	
Softball/Baseball Fields		Х		
Multi-Purpose Fields		Х		
Tennis Courts		Х		
Basketball Courts Outdoor	X		2	
Basketball Courts Indoor				
Tot Lots (3-5 y/o)	X		2	
Playgrounds (5-12 y/o)	X		2	
Sensory Playgrounds		X		
Walking Paths/Trails (miles)	X*		1	Total Miles: 1/2
Volleyball Courts		X		
Pavilions	X		1	
Pickleball Courts		X		
Farmers Markets		X		
Rest Rooms With Running Water	X		1	
Concessions		X		
Boat Ramps	X		2	
Soft Launches Kayak/Canoe	X*		1	
Beaches		X		Total Feet:
Fishing Piers	X*		1	
Skate Parks		X		
Fishing Ponds		X		
Community Gardens		X		
Dog Parks	X*		1	
Pools		X		
Amphitheater		X		
Community / Rec Center	X*		1	

Comments: Waterfront walkway from Marina Park to Vannort Drive.

Exelon owns Rock Run Park off N. Main Street along the waterfront with a small boat launch for small boats, kayaks, and canoes. Water is shallow in this area with a sandy area for soft launch.

The town has one fishing pier and fishing is permitted along the shoreline in Marina Park.

The dog park will be completed in the Rice Tot Lot on N. Main Street by June 1, 2021.

Town purchased the Hopkins Quarry property that runs from North Main Street to the VFW. No park amenities exist on the property and there are no plans for development at this time.

Community Connecting Us community center is a non-profit organization on N. Main Street.

Feel free to include any park/facility photos you would like added to the 2022 LPPRP.





## Cecil County 2022 Land Preservation, Park and Recreation Plan LPPRP Content Overview

The data collected from this survey will be instrumental in the County's comprehensive Parks and Recreation planning efforts for the next five years. The validity and reliability of the information provided will be crucial to future funding allocations, open space acquisitions, and facility development projects for both the County and the Municipalities that reside within.

I.	Municipality: Rising Sun
fl.	Parks and Recreation Administrative Body:  a. Parks and Recreation Board: Y / N  b. Parks and Recreation Department: Y / N
III.	Inventory of Existing Public Parks and Recreation Facilities  a. Please provide existing public Parks and Recreation facilities owned and maintained by your Municipality. Please see the Parks/Facility Audit Form on page 2.  Veteran's Park of Rising Sun Triangle Dog Park and Trails Diddie Richardson Park
IV.	Financials a. Annual Budget allocated toward Parks and Recreation: \$ \$79,489.85 b. Grant Funding Sources Utilized: \$0
V.,	Include updated user demand analyses (estimated):  a. Demographic served: Families and Dog Owners  b. Annual user rate: 30,000  c. Peak user days: Weekends  d. Peak user times: Dog Park – mornings; Veteran's Park - afternoons
VI.	Include quantitative data measuring deficiencies in levels of service and opportunities, examples to include:  a. Budget constraints: Most funding is maintenance, town events are also in funding b. Staffing constraints: Staffing is from Public Works. Small portion of time to parks c. Marketing: Primarily Facebook
VII.	Goals and Strategies to address deficiencies and improve user experience.
\ /III	Ourseath marie state Taril Out to a live Value at a Dark
VIII.	Current projects: Trail System in Veteran's Park
IX.	What Park or Facility would you like to complete if funding were available in the next 5 years? Bathrooms at Veteran's Park, Octoraro Rail Trail, Bathrooms at Dog Park, Scout Cabin in Veteran's Park, Pavilion Replacement at Veteran's Park

## Cecil County 2022 Land Preservation, Park and Recreation Plan Park/Facility Audit

Number of Parks: 3			
Fotal Number of Acres: 20			
Park/Facility Features	Yes	No	Total Number
Softball/Baseball Fields		X	
		V	
Multi-Purpose Fields		X	

Softball/Baseball Fields		X		
Multi-Purpose Fields		X		
Tennis Courts		X		
Basketball Courts Outdoor	X		1	
Basketball Courts Indoor		X		
Tot Lots (3-5 y/o)	X		1	
Playgrounds (5-12 y/o)	X		2	
Sensory Playgrounds		X		
Walking Paths/Trails (miles)	X		2	Total Miles: 1/4 mile
Volleyball Courts		X		
Pavilions	X		1	
Pickleball Courts		X		
Farmers Markets		X		
Rest Rooms With Running Water		X		
Concessions		X		
Boat Ramps		X		
Soft Launches Kayak/Canoe		X		
Beaches		X		Total Feet:
Fishing Piers		X		
Skate Parks		X		
Fishing Ponds		X		
Community Gardens		X		
Dog Parks	X		1	
Pools		Х		
Amphitheater		X		
Community / Rec Center		X		

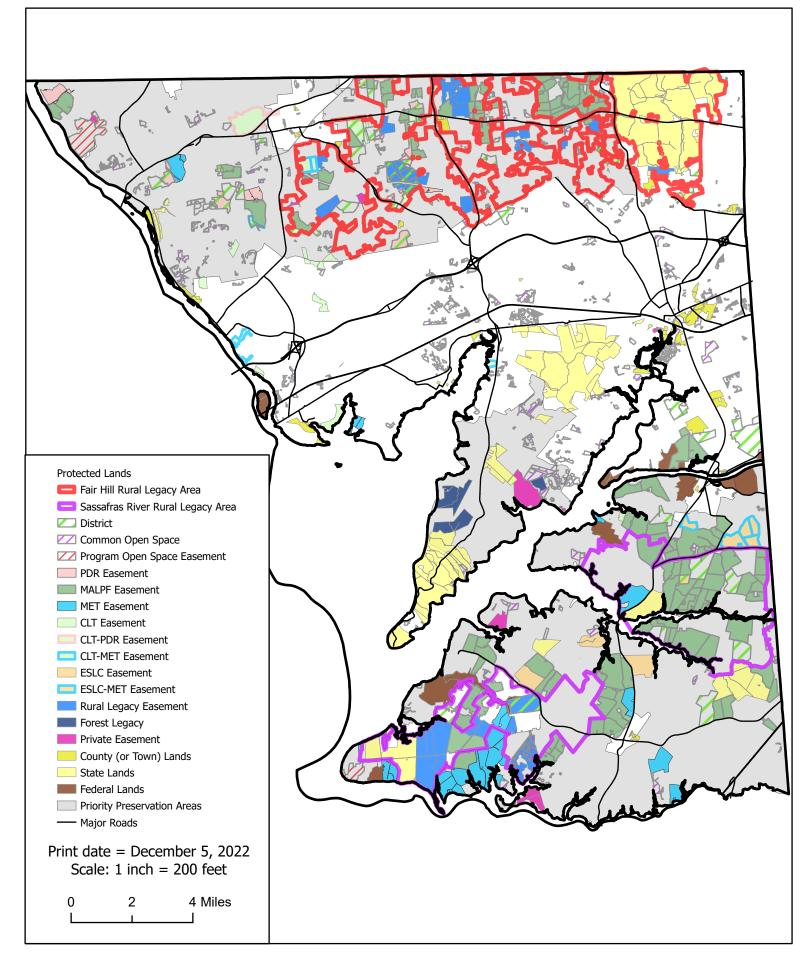
Comments:			

Feel free to include any park/facility photos you would like added to the 2022 LPPRP.



# **Appendix F Cecil County Protected Lands**





Appendix F - Spreadsheet Inventory of Existing Preserved Lands in Cecil County, Maryland

THAT   1999   1997	Settlement	File Number	ACCTID	OWNER NAME	MAP	GRID	PARCEL	ACRES	Cost	Туре	Number
1996/1576   900,0000   0.011   0.0000000   0.00000   0.0000   0.0000   0.0000   0.0000   0.0000   0.0000   0.00000   0.0000   0		riie ivailibei		OWNER NAME	IVIAF	GIVID	FANCLE				
April 1999   3900,000   5011, C. D. MORTAN EDGE OF DITOLOGIS & PARKS   1922   5929   444   333, 599   5000, D. Rote Lamb   7001   5000, D. Rote Lamb   7000, D. R				STATE OF MARYLAND DEPT OF FORESTS & PARKS	0032	0037	230		•		
April   Deposition   Depositi									· · · · · · · · · · · · · · · · · · ·		
1921-1979   MORRISON   STAT OF MARKHAIN DEPT OF TOTATS & GARRES   3328 (007)   330   33.911   500.00   Countr's Armonish   More   19.4					-				•		
1975/96					_						
1075-1979    ROBOSSOSS   PINT OF INVENTAGE ORACE SENSING FOR COMMISSION   DOUBLE											
MONTH   MONT									•	, , , , , , , , , , , , , , , , , , ,	
\$1,000,000   \$1,000,000,000   \$1,000									•		
PRESIDENT & COMPANDED TO FLATON   1271   10015   2359   5.145   1.182.518   1.000					-					•	
MAINTAINS   DATE FAME   MAINTAIN A TAMAR SCHOOL OF THE TOWN OF COLUMN   MAINTAIN A TAMAR SCHOOL OF THE TOWN OF COLUMN   MAINTAIN A TAMAR SCHOOL OF THE TOWN OF COLUMN   MAINTAIN A TAMAR SCHOOL OF THE TOWN OF COLUMN   MAINTAIN A TAMAR SCHOOL OF THE TOWN OF COLUMN   MAINTAIN A TAMAR SCHOOL OF THE TOWN OF COLUMN   MAINTAIN A TAMAR SCHOOL OF THE TOWN OF COLUMN   MAINTAIN A TAMAR SCHOOL OF THE TOWN OF COLUMN   MAINTAIN A TAMAR SCHOOL OF THE TOWN OF COLUMN   MAINTAIN A TAMAR SCHOOL OF THE TOWN OF COLUMN   MAINTAIN A TAMAR SCHOOL OF THE TOWN OF COLUMN   MAINTAIN A TAMAR SCHOOL OF COLUMN A TAMAR SCHOOL					_				Ψ20.00	·	
MAINTANNE   WOLD   STATE OF ADDRESS PRESIDENT'S COLUMNSTORIES OF THE TOWN OF CRUTTON   GOTE   4 68 4.140 510 0 Country's Town Leads   MAS 100 54				TRESPERT & COMMISSIONERS OF TOWN OF EERICH			2003			·	
1977 790    SISTUTIONS   SISTUTIONS   SISTUTION   SISTEMAN   SIS										•	
1787/9902   1890/08113   STATE OF MARRY AND DEFT DE FORESTS, & PAMES   2000   0015   3   2   25,000   2015   3   11   20   500/08100   2015				PRESIDENT & COMMISSIONERS OF THE TOWN OF CECILTON			66		\$10		
17/24/1950   S000-00113   STATE OF MARKINA MEDICAL   S000-00113   S000-00113   S000-00113   S000-00114   S0						0016				•	
GOA21966   B051027564   UNITED STATES OF AMERICA   50 0 001 01 160 180 151 577,400.00   Federal   WAS 151-93											
SSA   NO   NO   NO   S24-825							_		•		
19.61   19.6					-				· · · · · · · · · · · · · · · · · · ·		
MATTER   BRIDGETT   STATE OF MIN FOR THE LUSE OF DEFT OF FORESTS & PARKS   DOIS   DOIS   DOIS   STATE OF MATTER OF MATTER OF THE PARKS   DOIS   DOIS   DOIS   STATE OF MATTER OF THE PARKS   DOIS   DOIS   DOIS   STATE OF MATTER OF THE PARKS   DOIS											
13/13/1566   NO   NO   NO   NO   NO   NO   NO				STATE OF MD FOR THE USE OF DEPT OF FORESTS & PARKS					\$24.564.00		WAS 170-30
3.71/1986					-				·		
1/3/1986						0020					
1/3/1966   NO ID   PESIDENT & COMMISSIONERS OF TOWN OF ELICITON   027   21   2134   13.00   510   Country & Town Lands   WAS 218-208   11/16/1967   R0803057534   PRESIDENT & COMMISSIONERS OF TOWN OF ELICITON   027   9   748   15.710   510   Country & Town Lands   WAS 218-208   11/16/1967   R0803057542   PRESIDENT & COMMISSIONERS OF TOWN OF ELICITON   027   9   749   15.710   510   Country & Town Lands   WAS 218-208   WAS 218-208   11/16/1967   R0803057542   PRESIDENT & COMMISSIONERS OF TOWN OF ELICITON   0314   0011   2204   18.944   50.00   Country & Town Lands   WAS 218-208   WAS 228-208   WAS			-								
11/15/1979   0803937534   PRESIDENT & COMMISSIONERS OF TOWN OF ELETON   0277   21   2134   2130   510   Country & Town Lands   WAS 218-208   11/16/1979   0803937534   PRESIDENT & COMMISSIONERS OF TOWN OF ELETON   0271   9   7-49   15.710   510   Country & Town Lands   WAS 218-208   11/16/1979   0803937534   PRESIDENT & COMMISSIONERS OF TOWN OF ELETON   0384   031   2204   38 964   50.00   Country & Town Lands   WAS 218-208   11/29/1988   WATER   15.710   0384   038											
11/10/1997				PRESIDENT & COMMISSIONERS OF TOWN OF ELKTON	027E	21	2184		\$10		WAS 218-208
11/10/1987   D00057542   PRISIDENT & COMMISSIONERS OF TOWN OF EXETON					-				•	·	
1/29/1968					-					'	
1/3/19/198   WATER					-	0011			· · · · · · · · · · · · · · · · · · ·	•	
34/1998   0801027638   STATE OF MARYLAND GAME & INLAND FISH COMM   0051   0024   15   198.216   50.00   State Lands   WAS 222-549   67/11/1998   0807027591   TOWN 0F PORT DEPOSIT   0286   23   108   1.040   51.00   County & Town Lands   WAS 222-548   12/201/1998   0806025395   STATE OF MID DEPT OF FOREST & PARKS   0016   0009   163   16.042   55.00   State Lands   WAS 234-591   77/01/1970   0807027419   MAYOR & COUNCLIMEN OF PORT DEPOSIT   0286   21   223   0.057   51.00   County & Town Lands   WAS 258-18   79/14/1970   0807027419   MAYOR & COUNCLIMEN OF PORT DEPOSIT   0286   21   221   0.069   \$1.00   County & Town Lands   WAS 258-78   WAS 278-78   WAS 280-78   WAS 280-								3.088	•	, , , , , , , , , , , , , , , , , , ,	
Count   Coun				STATE OF MARYLAND GAME & INLAND FISH COMM	0051	0024	15	198.216	\$0.00	'	WAS 222-549
12/20/1968   0806025935   STATE OF MD DEPT OF FOREST & PARKS   0016   0009   163   16.042   \$5.00   State Lands   WAS 234-851			0807027591	TOWN OF PORT DEPOSIT	028F	23	108	1.940	\$10	County & Town Lands	WAS 227-648
9/11/970   0807027419   MAYOR & COUNCILMEN OF PORT DEPOSIT   028C   21   221   0.069   \$10   County & Town Lands   WAS 258-78				STATE OF MD DEPT OF FOREST & PARKS	0016	0009	163	16.042			
9/11/970   0807027419   MAYOR & COUNCILMEN OF PORT DEPOSIT   0.28C   2.1   2.21   0.069   5.10   County & Town Lands   WAS 258-78					028C	21	223	0.057	\$10	County & Town Lands	
97441970   0807027427   MAYOR & COUNCILMEN OF TOWN OF PORT DEPOSIT   0.28C   21   222   0.057   510   County & Town Lands   WAS 259-114   12/30/1970   0807027400   MAYOR & COUNCILMEN OF TOWN OF PORT DEPOSIT   0.28C   21   220   0.093   510   County & Town Lands   WAS 259-114   12/30/1972   0807026889   BOARD OF COUNTY COMMISSIONERS OF ECEL COUNTY   0.030   0.013   100   0.946   50.00   County & Town Lands   WAS 302-492   11/20/1972   0807026986   TOWN COMMISSIONERS OF PERRYVILLE   0.034   0.024   67   41.71   50.00   County & Town Lands   WAS 302-392   11/20/1973   0806025714   COUNTY COMMISSIONERS OF PERRYVILLE   0.034   0.024   67   41.71   50.00   County & Town Lands   WAS 302-392   6/20/1973   0803057305   MAYOR & COMMISSIONERS OF FERRYVILLE   0.024   0.017   2.399   111.142   510.00   County & Town Lands   WAS 315-492   (6/20/1973   0803057305   MAYOR & COMMISSIONERS OF FERRYVILLE   0.017   0.017   2.399   111.142   510.00   County & Town Lands   WAS 315-479   (6/20/1973   0805061105   STATE OF MARYLAND DEPT OF NATURAL RESOURCES   0.050   0.012   2.50.736   55.00   State Lands   WAS 340-410   (6/3/1975   0.0804021266   ST OF MD DEPT NAT RESOURSES C/O FRED LESKEW   0.013   0.011   385   5267.967   55.00   State Lands   WAS 347-441   (6/23/1975   0.0804021029   ST OF MD DEPT NAT RESOURSES C/O FRED LESKEW   0.021   0.009   537   1.392   50.00   State Lands   WAS 347-441   (6/23/1975   0.0804021029   ST OF MD DEPT NAT RESOURSES C/O FRED LESKEW   0.021   0.009   549   0.781   50.00   State Lands   WAS 347-441   (6/23/1975   0.0804021037   ST OF MD DEPT NAT RESOURSES C/O FRED LESKEW   0.021   0.009   549   0.781   50.00   State Lands   WAS 347-441   (6/23/1975   0.0804021037   ST OF MD DEPT NAT RESOURSES C/O FRED LESKEW   0.021   0.009   549   0.781   50.00   State Lands   WAS 347-441   (6/23/1975   0.0804021037   ST OF MD DEPT NAT RESOURSES C/O FRED LESKEW   0.021   0.009   549   0.781   50.00   State Lands   WAS 347-441   (6/23/1975   0.0804021037   ST OF MD DEPT NAT RESOURSES C/O FRED LESKEW   0.021   0.000	9/1/1970		0807027419	MAYOR & COUNCILMEN OF PORT DEPOSIT	028C	21	221	0.069	\$10		WAS 258-78
10/18/1972   0807026889   BOARD OF COUNTY COMMISSIONERS OF CECIL COUNTY   0.030   0.013   1.00   0.946   50.00   County & Town Lands   WAS 302-492	9/24/1970		0807027427	MAYOR & COUNCILMEN OF TOWN OF PORT DEPOSIT	028C	21	222	0.057			WAS 259-114
11/20/1972   0807026986   TOWN COMMISSIONERS OF PERRYILLE   0034   0024   67   41.171   \$0.00   County & Town Lands   WAS 300-364	12/30/1970		0807027400	MAYOR & COUNCILMEN OF TOWN OF PORT DEPOSIT	028C	21	220	0.093	\$10	County & Town Lands	WAS 262-653
5/18/1973   0806025714   COUNTY COMMISSIONERS OF CECIL COUNTY   011D   0013   174   17.295   51.00   County & Town Lands   WAS 312-642	10/18/1972		0807026889	BOARD OF COUNTY COMMISSIONERS OF CECIL COUNTY	0030	0013	100	0.946	\$0.00	County & Town Lands	WAS 302-492
5/18/1973   0806025714   COUNTY COMMISSIONERS OF CECIL COUNTY   011D   0013   174   17.295   51.00   County & Town Lands   WAS 312-642	11/20/1972		0807026986	TOWN COMMISSIONERS OF PERRYVILLE	0034	0024	67	41.171	\$0.00	County & Town Lands	WAS 300-364
6/20/1973   WATER			0806025714	COUNTY COMMISSIONERS OF CECIL COUNTY	011D		174				
11/21/1974 0805061105 STATE OF MARYLAND DEPT OF NATURAL RESOURCES 0050 0012 2 50.736 \$5.00 State Lands WAS 340-410 6/34/1975 0804021266 ST OF MD DEPT NAT RESOURSES C/O FRED L ESKEW 0013 0011 385 5267.967 \$5.00 State Lands WAS 347-415 6/23/1975 WATER 0804021002 ST OF MD DEPT NAT RESOURSES C/O FRED L ESKEW 0021 0009 537 1.392 \$0.00 State Lands WAS 347-441	6/20/1973		0803057305	MAYOR & COMMISSIONERS OF TOWN OF ELKTON	027H	0017	2399	111.142	\$10.00	County & Town Lands	WAS 315-479
6/3/1975 080402102 ST OF MD DEPT NAT RESOURSES C/O FRED L ESKEW 0013 0011 385 5267.967 \$5.00 State Lands WAS 347-415 6/23/1975 0804021002 ST OF MD DEPT NAT RESOURSES C/O FRED L ESKEW 0021 0009 537 1.392 \$0.00 State Lands WAS 347-441 \$6/23/1975 0804021029 ST OF MD DEPT NAT RESOURSES C/O FRED L ESKEW 0021 0008 551 6.321 \$0.00 State Lands WAS 347-441 \$6/23/1975 0804021045 ST OF MD DEPT NAT RESOURSES C/O FRED L ESKEW 0021 0002 517 0.975 \$0.00 State Lands WAS 347-441 \$6/23/1975 080402094 ST OF MD DEPT NAT RESOURSES C/O FRED L ESKEW 0021 0009 589 22.082 \$0.00 State Lands WAS 347-441 \$6/23/1975 080402094 ST OF MD DEPT NAT RESOURSES C/O FRED L ESKEW 0021 0009 589 22.082 \$0.00 State Lands WAS 347-441 \$6/23/1975 080402094 ST OF MD DEPT NAT RESOURSES C/O FRED L ESKEW 0021 0009 549 0.781 \$0.00 State Lands WAS 347-441 \$6/23/1975 0804020987 ST OF MD DEPT NAT RESOURSES C/O FRED L ESKEW 0021 0009 549 0.781 \$0.00 State Lands WAS 347-441 \$6/23/1975 0804020979 ST OF MD DEPT NAT RESOURSES C/O FRED L ESKEW 0021 0009 554 48.897 \$5.00 State Lands WAS 347-441 \$6/23/1975 0804020979 ST OF MD DEPT NAT RESOURSES C/O FRED L ESKEW 0021 0009 554 48.897 \$5.00 State Lands WAS 347-441 \$6/23/1975 0804020979 ST OF MD DEPT NAT RESOURSES C/O FRED L ESKEW 0021 0009 554 48.897 \$5.00 State Lands WAS 347-441 \$6/23/1975 0804020979 ST OF MD DEPT NAT RESOURSES C/O FRED L ESKEW 0021 0009 554 48.897 \$5.00 State Lands WAS 347-441 \$6/23/1975 0804021037 ST OF MD DEPT NAT RESOURSES C/O FRED L ESKEW 0021 0002 556 5.00 State Lands WAS 347-441 \$6/23/1975 0804021037 ST OF MD DEPT NAT RESOURSES C/O FRED L ESKEW 0021 0002 516 0.997 \$0.00 State Lands WAS 347-441 \$6/23/1975 0804021033 ST OF MD DEPT NAT RESOURSES C/O FRED L ESKEW 0021 0002 516 0.997 \$0.00 State Lands WAS 347-441 \$6/23/1975 0804021033 ST OF MD DEPT NAT RESOURSES C/O FRED L ESKEW 0021 0002 516 0.997 \$0.00 State Lands WAS 347-441 \$6/23/1975 0804021033 ST OF MD DEPT NAT RESOURSES C/O FRED L ESKEW 0021 0002 516 0.997 \$0.00 State Lands WAS 347-441	6/20/1973		WATER		0311	0017		8.004		County & Town Lands	Eder & Meadow Parks
6/23/1975         0804021002         ST OF MD DEPT NAT RESOURSES C/O FRED L ESKEW         0021         0009         537         1.392         \$0.00         State Lands           6/23/1975         WATER         0.001         0008         551         6.321         \$0.00         \$tate Lands           6/23/1975         0.804021045         ST OF MD DEPT NAT RESOURSES C/O FRED L ESKEW         0021         0002         517         0.975         \$0.00         \$tate Lands         WAS 347-441           6/23/1975         0.804021045         ST OF MD DEPT NAT RESOURSES C/O FRED L ESKEW         0021         0009         558         22.082         \$0.00         \$tate Lands         WAS 347-441           6/23/1975         0.804020944         ST OF MD DEPT NAT RESOURSES C/O FRED L ESKEW         0021         0009         558         22.082         \$0.00         \$tate Lands         WAS 347-441           6/23/1975         0.804021010         ST OF MD DEPT NAT RESOURSES C/O FRED L ESKEW         0021         0009         549         0.781         \$0.00         \$tate Lands         WAS 347-441           6/23/1975         0.804020987         ST OF MD DEPT NAT RESOURSES C/O FRED L ESKEW         0021         0008         6         19.081         \$0.00         \$tate Lands         WAS 347-441           6/23/1	11/21/1974		0805061105	STATE OF MARYLAND DEPT OF NATURAL RESOURCES	0050	0012	2	50.736	\$5.00	State Lands	WAS 340-410
6/23/1975 WATER  6/23/1975 0804021029 ST OF MD DEPT NAT RESOURSES C/O FRED L ESKEW  6/23/1975 0804021045 ST OF MD DEPT NAT RESOURSES C/O FRED L ESKEW  6/23/1975 0804021045 ST OF MD DEPT NAT RESOURSES C/O FRED L ESKEW  6/23/1975 0804021040 ST OF MD DEPT NAT RESOURSES C/O FRED L ESKEW  6/23/1975 0804021010 ST OF MD DEPT NAT RESOURSES C/O FRED L ESKEW  6/23/1975 0804021010 ST OF MD DEPT NAT RESOURSES C/O FRED L ESKEW  6/23/1975 0804020987 ST OF MD DEPT NAT RESOURSES C/O FRED L ESKEW  6/23/1975 0804020987 ST OF MD DEPT NAT RESOURSES C/O FRED L ESKEW  6/23/1975 0804020999 ST OF MD DEPT NAT RESOURSES C/O FRED L ESKEW  6/23/1975 0804020979 ST OF MD DEPT NAT RESOURSES C/O FRED L ESKEW  6/23/1975 0804020979 ST OF MD DEPT NAT RESOURSES C/O FRED L ESKEW  6/23/1975 0804020979 ST OF MD DEPT NAT RESOURSES C/O FRED L ESKEW  6/23/1975 0804020979 ST OF MD DEPT NAT RESOURSES C/O FRED L ESKEW  6/23/1975 0804021037 ST OF MD DEPT NAT RESOURSES C/O FRED L ESKEW  6/23/1975 0804021037 ST OF MD DEPT NAT RESOURSES C/O FRED L ESKEW  6/23/1975 0804021037 ST OF MD DEPT NAT RESOURSES C/O FRED L ESKEW  6/23/1975 0804021037 ST OF MD DEPT NAT RESOURSES C/O FRED L ESKEW  6/23/1975 0804021037 ST OF MD DEPT NAT RESOURSES C/O FRED L ESKEW  6/23/1975 0804021037 ST OF MD DEPT NAT RESOURSES C/O FRED L ESKEW  6/23/1975 0804021037 ST OF MD DEPT NAT RESOURSES C/O FRED L ESKEW  6/23/1975 0804021037 ST OF MD DEPT NAT RESOURSES C/O FRED L ESKEW  6/23/1975 0804021033 ST OF MD DEPT NAT RESOURSES C/O FRED L ESKEW  6/23/1975 0804021033 ST OF MD DEPT NAT RESOURSES C/O FRED L ESKEW  6/23/1975 0804021033 ST OF MD DEPT NAT RESOURSES C/O FRED L ESKEW  6/23/1975 0804021033 ST OF MD DEPT NAT RESOURSES C/O FRED L ESKEW  6/23/1975 0804021033 ST OF MD DEPT NAT RESOURSES C/O FRED L ESKEW  6/23/1975 0804021033 ST OF MD DEPT NAT RESOURSES C/O FRED L ESKEW  6/23/1975 0804021033 ST OF MD DEPT NAT RESOURSES C/O FRED L ESKEW  6/23/1975 0804021033 ST OF MD DEPT NAT RESOURSES C/O FRED L ESKEW  6/23/1975 0804021033 ST OF MD DEPT NAT RESOURSES C/O FRED L ESKEW  6/23/1975 080402103	6/3/1975		0804021266	ST OF MD DEPT NAT RESOURSES C/O FRED L ESKEW	0013	0011	385	5267.967	\$5.00	State Lands	WAS 347-415
6/23/1975         0804021029         ST OF MD DEPT NAT RESOURSES C/O FRED L ESKEW         0021         0008         551         6.321         \$0.00         State Lands         WAS 347-441           6/23/1975         0804021045         ST OF MD DEPT NAT RESOURSES C/O FRED L ESKEW         0021         0002         517         0.975         \$0.00         State Lands         WAS 347-441           6/23/1975         0804020944         ST OF MD DEPT NAT RESOURSES C/O FRED L ESKEW         0021         0009         589         22.082         \$0.00         State Lands         WAS 347-441           6/23/1975         0804021010         ST OF MD DEPT NAT RESOURSES C/O FRED L ESKEW         0021         0009         549         0.781         \$0.00         State Lands         WAS 347-441           6/23/1975         0804020987         ST OF MD DEPT NAT RESOURSES C/O FRED L ESKEW         0021         0008         6         19.081         \$0.00         State Lands         WAS 347-441           6/23/1975         0804020979         ST OF MD DEPT NAT RESOURSES C/O FRED L ESKEW         0021         0009         554         48.897         \$5.00         State Lands         WAS 347-441           6/23/1975         NO ID         22.855         State Lands         WAS 347-441           6/23/1975         0804021037 <td>6/23/1975</td> <td></td> <td>0804021002</td> <td>ST OF MD DEPT NAT RESOURSES C/O FRED L ESKEW</td> <td>0021</td> <td>0009</td> <td>537</td> <td>1.392</td> <td>\$0.00</td> <td>State Lands</td> <td>WAS 347-441</td>	6/23/1975		0804021002	ST OF MD DEPT NAT RESOURSES C/O FRED L ESKEW	0021	0009	537	1.392	\$0.00	State Lands	WAS 347-441
6/23/1975         0804021045         ST OF MD DEPT NAT RESOURSES C/O FRED L ESKEW         0021         0002         517         0.975         \$0.00         State Lands         WAS 347-441           6/23/1975         0804020944         ST OF MD DEPT NAT RESOURSES C/O FRED L ESKEW         0021         0009         589         22.082         \$0.00         State Lands         WAS 347-441           6/23/1975         0804021010         ST OF MD DEPT NAT RESOURSES C/O FRED L ESKEW         0021         0009         549         0.781         \$0.00         State Lands         WAS 347-441           6/23/1975         0804020987         ST OF MD DEPT NAT RESOURSES C/O FRED L ESKEW         0021         0008         6         19.081         \$0.00         State Lands         WAS 347-441           6/23/1975         0804020979         ST OF MD DEPT NAT RESOURSES C/O FRED L ESKEW         0021         0009         554         48.897         \$5.00         State Lands         WAS 347-441           6/23/1975         NO ID         51.91         State Lands         51.91         State Lands         WAS 347-441           6/23/1975         0804021037         ST OF MD DEPT NAT RESOURSES C/O FRED L ESKEW         0021         0002         452         7.276         \$0.00         State Lands         WAS 347-441	6/23/1975		WATER					3.176		State Lands	
6/23/1975         0804020944         ST OF MD DEPT NAT RESOURSES C/O FRED L ESKEW         0021         0009         589         22.082         \$0.00         State Lands         WAS 347-441           6/23/1975         0804021010         ST OF MD DEPT NAT RESOURSES C/O FRED L ESKEW         0021         0009         549         0.781         \$0.00         State Lands         WAS 347-441           6/23/1975         0804020987         ST OF MD DEPT NAT RESOURSES C/O FRED L ESKEW         0021         0008         6         19.081         \$0.00         State Lands         WAS 347-441           6/23/1975         0804020979         ST OF MD DEPT NAT RESOURSES C/O FRED L ESKEW         0021         0009         554         48.897         \$5.00         State Lands         WAS 347-441           6/23/1975         WATER         5.191         State Lands         State Lands         WAS 347-441           6/23/1975         NO ID         22.855         State Lands         WAS 347-441           6/23/1975         0804021037         ST OF MD DEPT NAT RESOURSES C/O FRED L ESKEW         0021         0002         452         7.276         \$0.00         State Lands         WAS 347-441           6/23/1975         0804021033         ST OF MD DEPT NAT RESOURSES C/O FRED L ESKEW         0021         0002         516 <td>6/23/1975</td> <td></td> <td>0804021029</td> <td>ST OF MD DEPT NAT RESOURSES C/O FRED L ESKEW</td> <td>0021</td> <td>8000</td> <td>551</td> <td>6.321</td> <td>\$0.00</td> <td>State Lands</td> <td>WAS 347-441</td>	6/23/1975		0804021029	ST OF MD DEPT NAT RESOURSES C/O FRED L ESKEW	0021	8000	551	6.321	\$0.00	State Lands	WAS 347-441
6/23/1975       0804021010       ST OF MD DEPT NAT RESOURSES C/O FRED L ESKEW       0021       0009       549       0.781       \$0.00       State Lands       WAS 347-441         6/23/1975       0804020987       ST OF MD DEPT NAT RESOURSES C/O FRED L ESKEW       0021       0008       6       19.081       \$0.00       State Lands       WAS 347-441         6/23/1975       0804020979       ST OF MD DEPT NAT RESOURSES C/O FRED L ESKEW       0021       0009       554       48.897       \$5.00       State Lands       WAS 347-441         6/23/1975       WATER       5.191       State Lands       State Lands       WAS 347-441         6/23/1975       NO ID       22.855       State Lands       WAS 347-441         6/23/1975       0804021037       ST OF MD DEPT NAT RESOURSES C/O FRED L ESKEW       0021       0002       452       7.276       \$0.00       State Lands       WAS 347-441         6/23/1975       0804021053       ST OF MD DEPT NAT RESOURSES C/O FRED L ESKEW       0021       0002       516       0.997       \$0.00       State Lands       WAS 347-441	6/23/1975		0804021045	ST OF MD DEPT NAT RESOURSES C/O FRED L ESKEW	0021	0002	517	0.975	\$0.00	State Lands	WAS 347-441
6/23/1975         0804020987         ST OF MD DEPT NAT RESOURSES C/O FRED L ESKEW         0021         0008         6         19.081         \$0.00         State Lands         WAS 347-441           6/23/1975         0804020979         ST OF MD DEPT NAT RESOURSES C/O FRED L ESKEW         0021         0009         554         48.897         \$5.00         State Lands         WAS 347-441           6/23/1975         WATER         5.191         State Lands         State Lands           6/23/1975         NO ID         22.855         State Lands         WAS 347-441           6/23/1975         0804021037         ST OF MD DEPT NAT RESOURSES C/O FRED L ESKEW         0021         0002         452         7.276         \$0.00         State Lands         WAS 347-441           6/23/1975         0804021053         ST OF MD DEPT NAT RESOURSES C/O FRED L ESKEW         0021         0002         516         0.997         \$0.00         State Lands         WAS 347-441	6/23/1975		0804020944	ST OF MD DEPT NAT RESOURSES C/O FRED L ESKEW	0021	0009	589	22.082	\$0.00	State Lands	WAS 347-441
6/23/1975         0804020979         ST OF MD DEPT NAT RESOURSES C/O FRED L ESKEW         0021         0009         554         48.897         \$5.00         State Lands         WAS 347-441           6/23/1975         WATER         5.191         State Lands         State Lands           6/23/1975         NO ID         22.855         State Lands         WAS 347-441           6/23/1975         0804021037         ST OF MD DEPT NAT RESOURSES C/O FRED L ESKEW         0021         0002         452         7.276         \$0.00         State Lands         WAS 347-441           6/23/1975         0804021033         ST OF MD DEPT NAT RESOURSES C/O FRED L ESKEW         0021         0002         516         0.997         \$0.00         State Lands         WAS 347-441	6/23/1975		0804021010	ST OF MD DEPT NAT RESOURSES C/O FRED L ESKEW	0021	0009	549	0.781	\$0.00	State Lands	WAS 347-441
6/23/1975         0804020979         ST OF MD DEPT NAT RESOURSES C/O FRED L ESKEW         0021         0009         554         48.897         \$5.00         State Lands         WAS 347-441           6/23/1975         WATER         5.191         State Lands         State Lands           6/23/1975         NO ID         22.855         State Lands         WAS 347-441           6/23/1975         0804021037         ST OF MD DEPT NAT RESOURSES C/O FRED L ESKEW         0021         0002         452         7.276         \$0.00         State Lands         WAS 347-441           6/23/1975         0804021033         ST OF MD DEPT NAT RESOURSES C/O FRED L ESKEW         0021         0002         516         0.997         \$0.00         State Lands         WAS 347-441					0021	8000		19.081	\$0.00	State Lands	
6/23/1975         WATER         State Lands           6/23/1975         NO ID         5.191         State Lands           6/23/1975         0804021037         ST OF MD DEPT NAT RESOURSES C/O FRED L ESKEW         0021         0002         452         7.276         \$0.00         State Lands         WAS 347-441           6/23/1975         0804021033         ST OF MD DEPT NAT RESOURSES C/O FRED L ESKEW         0021         0002         516         0.997         \$0.00         State Lands         WAS 347-441			0804020979	ST OF MD DEPT NAT RESOURSES C/O FRED L ESKEW	0021	0009	554	48.897	\$5.00	State Lands	WAS 347-441
6/23/1975         0804021037         ST OF MD DEPT NAT RESOURSES C/O FRED L ESKEW         0021         0002         452         7.276         \$0.00         State Lands         WAS 347-441           6/23/1975         0804021053         ST OF MD DEPT NAT RESOURSES C/O FRED L ESKEW         0021         0002         516         0.997         \$0.00         State Lands         WAS 347-441			WATER					5.191		State Lands	
6/23/1975 0804021053 ST OF MD DEPT NAT RESOURSES C/O FRED L ESKEW 0021 0002 516 0.997 \$0.00 State Lands WAS 347-441			NO ID					22.855			
6/23/1975 0804021053 ST OF MD DEPT NAT RESOURSES C/O FRED L ESKEW 0021 0002 516 0.997 \$0.00 State Lands WAS 347-441				ST OF MD DEPT NAT RESOURSES C/O FRED L ESKEW	0021	0002	452	7.276			WAS 347-441
						0002		0.997			
				ST OF MD DEPT NAT RESOURSES C/O FRED L ESKEW							

6/23/1975	0804020960	ST OF MD DEPT NAT RESOURSES C/O FRED L ESKEW	0021	0003	168	16.643	\$0.00	State Lands	WAS 347-441
7/30/1975	0806026176	COMMISSIONERS OF RISING SUN THE	010C	0003	458	1.911	\$10	County & Town Lands	WAS 347-441 WAS 348-725
11/14/1975	0806006000	COMMISSIONERS OF RISING SUN	010E	0010	204	9.928	\$15,000.00	County & Town Lands	WAS 352-922
5/12/1976	0805022312	STATE OF MARYLAND DEPT OF NATURAL RESOURCES	031C	0010	249	64.584	\$0.00	State Lands	WAS 360-448
9/28/1976	0802006170	COUNTY COMMISSIONERS OF CECIL CO	0038	0003	22	166.551	\$208,000.00	County & Town Lands	WAS 366-961
9/28/1976	0805007615	TOWN OF CHARLESTOWN	036A	0013	376	0.164	\$208,000.00	County & Town Lands	Charlestown Park
9/28/1976	NO ID	TOWN OF CHARLESTOWN	0500	0012	370	0.104		County & Town Lands	Charlestown Park
9/28/1976	NO ID		0300	0012		11.455		County & Town Lands  County & Town Lands	Brownies Shore
2/7/1977	0807015585	MAYOR & TOWN COUNCIL OF THE TOWN OF PORT DEPOSIT	0322	19	183	0.079	\$10	County & Town Lands	WAS 372-857
4/29/1977	0807013383	UPPER CHESAPEAKE WATERSHED ASSOC	033A	0014	904	12.829	\$0.00	Private	NDS 475-534
7/5/1977	0805044251	STATE OF MARYLAND DEPT OF NATURAL RESOURCES	0032	0009	123	170.108	\$5.00	State Lands	NDS 12-103
8/8/1977	0801029975	PRESIDENT & COMMISSIONERS OF THE TOWN OF CECILTON	062C	4	270	20.332	\$10	County & Town Lands	NDS 13-330
9/8/1977	0805002338	MAYOR & COMMISSIONERS OF THE TOWN OF CECLETON	031E	0008	200	3.739	\$150,000.00	County & Town Lands	NDS 4/658
9/8/1977	0805002336	MAYOR & COMMISSIONERS OF THE TOWN OF NORTH EAST	031E	0015	471	0.179	\$0.00	County & Town Lands	NDS 4/658
9/8/1977	0805002340	MAYOR & COMMISSIONERS OF THE TOWN OF NORTH EAST	031E	0013	205	0.287	\$0.00	County & Town Lands	NDS 4/658
9/8/1977	0805002389	MAYOR & COMMISSIONERS OF THE TOWN OF NORTH EAST	031E	0014	204	2.405	\$0.00	County & Town Lands	NDS 4/658
9/8/1977	0805002389	MAYOR & COMMISSIONERS OF THE TOWN OF NORTH EAST	031E	0014	203	1.592	\$0.00	County & Town Lands	NDS 4/658
9/8/1977	0805002354	MAYOR & COMMISSIONERS OF THE TOWN OF NORTH EAST	031E	0008	201	0.627	\$0.00	County & Town Lands	NDS 4/658
9/8/1977	0805002334	MAYOR & COMMISSIONERS OF THE TOWN OF NORTH EAST	031E	0008	202	0.242	\$0.00	County & Town Lands	NDS 4/658
9/8/1977	WATER	WATOR & COMMISSIONERS OF THE TOWN OF NORTH EAST	0031	0009	202	0.176	Ş0.00	County & Town Lands	Nor East, Inc. dredge site
9/21/1977	0807027605	TOWN OF PORT DEPOSIT	028C	23	94	1.006	\$0	County & Town Lands	NDS 5-260
9/30/1977	0806022472	AMERICAN LEGION MASON-DIXON POST 194	010E	0000	291	0.678	\$4,000.00	County & Town Lands	NDS 6-258
8/24/1978	0803067823	THE MAYOR & COMM OF TOWN OF ELKTON	033C	4	2321	2.070	0	Common Open Space	NDS 23-437
11/28/1978	0803057860	MAYOR & COMMISSIONERS OF TOWN OF ELKTON	033A	4	329	1.990	0	County & Town Lands	NDS 28-48
12/12/1978	0805072115	THE PRESIDENT & COMMISSIONERS OF TOWN OF NORTH EAST	031B	0	597	2.600	\$1	County & Town Lands	NDS 28-789
6/29/1979	0804025490	MD DEPT OF NATURAL RESOURCES	0013	0006	603	13.661	\$0.00	State Lands	NDS 37-395
11/19/1980	0805061180	STATE OF MARYLAND DEPT OF NATURAL RESOURCES	0046	0007	12	338.346	\$880,727.00	State Lands	NDS 59-317
12/1/1980	0801023128	ROSE HILL LC	0061	0015	13	421.067	\$0.00	Maryland Environmental Trust	NDS 60-769
12/5/1980	0801013173	JEANES WILLIAM W JR	0051	0010	2	160.028	\$0.00	Private	NDS 60-325
2/3/1981	0804017501	DEPARTMENT OF NATURAL RESOURCES C/O LAND & PROPERTY MANAGEMENT E3	0013	0006	14	22.686	\$155,535.00	State Lands	NDS 62-520
11/17/1981	0803033457	BOARD OF COUNTY COMMISSIONERS OF CECIL COUNTY	0013	0022	478	1.050	\$14,150.00	County & Town Lands	NDS 75-323
12/2/1981	0803001539	CECIL COUNTY COMMISSIONERS	0013	0022	78	1.531	\$17,000.00	County & Town Lands	NDS 75-762
12/2/1981	0803005364	CECIL COUNTY COMMISSIONERS	0013	0016	232	21.720	\$40,000.00	County & Town Lands	NDS 75-758
7/12/1982	0804027876	STATE DEPT NATURAL RESOURCES	0014	0009	676	20.849	\$187,191.00	State Lands	NDS 83-919
7/12/1982	0804011384	STATE DEPT OF NATURAL RES	0014	0010	253	34.564	\$0.00	State Lands	NDS 83-919
9/28/1982	0805074827	STATE OF MARYLAND DEPT OF NATURAL RESOURCES	031F	0017	1175	4.622	\$0.00	State Lands	NDS 87-357
10/25/1982	0803076938	THE EDER PUBLIC PARK ASSOCIATION OF ELKTON MD ONE-HALF INT	027H	0020	2091	6.450	\$0.00	County & Town Lands	NDS 90-143
10/25/1982	WATER		0311	0020		8.539	·	County & Town Lands	Eder & Meadow Parks
5/24/1983	0802027550	TOWN OF CHESAPEAKE CITY	043E	0015	409	7.403	\$31,500.00	County & Town Lands	NDS 97-224
7/5/1983	0805012996	STATE OF MARYLAND DEPT OF NATURAL RESOURCES	0046	0013	25	125.644	\$400,000.00	State Lands	NDS 101-334
10/21/1983	0806032923	BOARD OF COUNTY COMMISSIONERS OF CECIL COUNTY	0031	0	0	22.440	\$0	County & Town Lands	NDS 108-407
10/21/1983	0806024785	BOARD OF COUNTY COMMISSIONERS	010C	0	0	4.960	\$0	County & Town Lands	NDS 108-425
10/21/1983	0806024777	BOARD OF COUNTY COMMISSIONERS	0000	0	0	0.810	\$0	County & Town Lands	NDS 108-425
4/11/1984	0805038243	STATE OF MARYLAND DEPT OF NATURAL RESOURCES	0032	0008	217	39.457	\$57,004.00	State Lands	NDS 118-90
4/11/1984	0804021266	ST OF MD DEPT NAT RESOURSES C/O FRED L ESKEW	0013		385	9.158	·	State Lands	
4/11/1984	0804021266	ST OF MD DEPT NAT RESOURSES C/O FRED L ESKEW	0013		385	2.788		State Lands	
4/11/1984	0804021266	ST OF MD DEPT NAT RESOURSES C/O FRED L ESKEW	0013		385	4.772		State Lands	
8/4/1984	0804014499	BOARD OF COUNTY COMMISSIONERS	0021	0011	878	13.379	\$0.00	County & Town Lands	NDS 129-280
8/4/1984	0804014502	BOARD OF COUNTY COMMISSIONERS	0021	0011	315	11.703	\$0.00	County & Town Lands	NDS 129-280
8/21/1984	0801059416	FRIENDS OF MOUNT HARMON INC	0061	0016	11	127.528	\$0.00	Maryland Environmental Trust	NDS 124-436
9/18/1984	0805017599	STATE OF MARYLAND DEPT OF NATURAL RESOURCES	0037	0001	5	81.479	\$168,036.00	State Lands	NDS 126-748
11/28/1984 0089CHA84.CE		Town of Charlestown, Maryland	500			5.200	\$0.00	Maryland Environmental Trust	NDS 129/770
4/11/1985	0807014236	THE TOWN OF PORT DEPOSIT	0221	1	372	0.452	\$5,000	County & Town Lands	NDS 136-576
8/21/1985	0808015015	NATURE CONSERVANCY THE	0008	0004	276	28.515	\$0.00	Private	NDS 146-548
10/18/1985	0805007623	TOWN OF CHARLESTOWN THE	0301	11	395	4.750	\$38,850	County & Town Lands	NDS 151-58
11/7/1985	0801009389	NORTH AMERICAN LAND TRUST	0066	0006	1	250.255	\$0.00	Private	WLB 568-884
12/4/1985	0805065208	STATE OF MARYLAND DEPARTMENT OF NATURAL RESOURCES	031C	0011	1062	23.300	\$25,410.00	State Lands	NDS 154-255
5/19/1986	0805023459	SPOSATO CHARLES F	0042	0020	291	0.438	\$0.00	Private	NDS 171-519
	i e e e e e e e e e e e e e e e e e e e							•	•

5/23/1986	0805099145	WEBB DAVID P WEBB TINA	0042	0020	337	0.713	\$0.00	Private	NDS 180-7
5/23/1986	0805023475	WEBB DAVID P WEBB TINA	0042	0019	21	1.073	\$0.00	Private	NDS 180-7
5/23/1986	0805023467	WEBB DAVID P WEBB TINA WEBB TINA	0042	0019	20	1.881	\$0.00	Private	NDS 180-7
5/23/1986	0805066360	WEBB DAVID P WEBB TINA WEBB TINA	0042	0020	371	1.735	\$0.00	Private	NDS 180-7
5/23/1986	0805023483	WEBB DAVID P WEBB TINA WEBB TINA	0042	0020	338	4.828	\$0.00	Private	NDS 180-7
			0042		427				
5/28/1986	0805093279 0808007934	WILLIAMS THOMAS T & JACQUELYN R		0019	34	3.216	\$0.00 \$0.00	Private  Mandand Environmental Trust	NDS 180-7
12/24/1986		SAUBIER KENNETH WILLIAM SAUBIER WENDY GORDON	0009 0019	0021		240.749		Maryland Environmental Trust	NDS 185-399
11/18/1987	0805091667	BOARD OF COUNTY COMMISSIONERS	0019	21	570	1.255	\$1	County & Town Lands	NDS 232-261
11/20/1987 07-86-02es	0809010750	BASHT STEPHEN C III WIGGINS ELIZABETH ANN		0003	271 7	52.964	\$0.00	MALPF Facement	NDS 220-81
11/20/1987 07-86-02es	0809005277	MILLER ROBERT W & DIANE E	0012	0003	,	51.567	\$113,880.00	MALPF Easement	NDS 220-81
4/13/1988	0805051789	DEPARTMENT OF NATURAL RESOURCES C/O LAND & PROPERTY MANAGEMENT E3	0037	0007	224	5.546	\$9,782.00	State Lands	NDS 231-471
4/18/1988 07-86-01e	0809005250	MILLER ROBERT W & DIANE E	0012	0009	24	184.677	\$190,258.20	MALPF Easement	NDS 232-888
12/11/1988	0805045584	STATE OF MARYLAND	0041	0010	91	59.383	\$168,899.00	State Lands	NDS 224-958
11/3/1989	0801011642	DOUBLE R LLC	0063	0013	7	258.159	\$0.00	Maryland Environmental Trust	NDS 291-877
12/27/1989 07-88-05Ae	0804004752	CROUSE CHARLES M CROUSE JANE E	0013	0003	45	35.560	\$89,973.00	MALPF Easement	NDS 296-737
3/20/1990 07-88-05exl	0804011066	COMBS KIMBERLY D LUKK HEATHER LYNN	0013	0004	160	222.894	\$566,644.00	MALPF Easement	NDS 303-107
3/22/1990	0807008481	BOARD OF COUNTY COMMISSIONERS CECIL COUNTY	0016	0009	166	0.064	\$0.00	County & Town Lands	NDS 302-249
3/22/1990	0807008058	BOARD OF COUNTY COMMISSIONERS CECIL COUNTY	0016	0009	145	0.130	\$10,000.00	County & Town Lands	NDS 302-249
4/26/1990	0805090075	FURNACE BAY LLC	035D	0014	618	96.925	\$0.00	Maryland Environmental Trust	NDS 308-375
5/7/1990	0807057466	TOWN OF PERRYVILLE	034F	17	101	104.500	\$0	County & Town Lands	NDS 306-882
7/16/1990 07-88-04e	0804011058	MACKIE WILLIAM A & MACKIE JOHN V	0006	0021	52	138.415	\$369,500.00	MALPF Easement	NDS 318-227
7/16/1990 07-88-04e	0804011058	MACKIE WILLIAM A & MACKIE JOHN V	0006	0021	52	138.415	\$369,500.00	MALPF Easement	NDS 318-227
7/18/1990 07-88-04Ae	0804005023	DURBOROW FRANK P & SHIRLEY J	0006	0015	9	23.541	\$62,601.30	MALPF Easement	NDS 314-593
8/22/1990	0802008122	TOWN OF CHESAPEAKE CITY	043E	0015	46	3.431	\$54,000	County & Town Lands	NDS 318-152
8/27/1990 07-88-04Be	0804016297	SIPLE TIMOTHY A	0006	0016	11	59.243	\$179,190.00	MALPF Easement	NDS 317-714
1/29/1991	0807004869	BOARD OF COUNTY COMMISSIONERS	0016	0009	144	0.089	\$8,000.00	County & Town Lands	NDS 331-712
3/28/1991 07-88-01e	0804005007	PATRICIA DU PONT FOUNDATION	0006	0013	20	182.270	\$443,175.00	MALPF Easement	NDS 336/104
5/15/1991	0801007548	CASSIDY WHARF FARM LLC	0061	0019	10	224.803	\$0.00	Maryland Environmental Trust	NDS 343-22
5/15/1991	0801061860	MARYLAND LLBC LLC	0061	0013	39	89.538	\$0.00	Maryland Environmental Trust	NDS 343-22
5/15/1991	0801064843	SHEFFIELD LC	0061	0010	48	247.563	\$0.00	Maryland Environmental Trust	NDS 343-22
5/15/1991	0801002767	SHEFFIELD LC	0061	0010	5	189.759	\$0.00	Maryland Environmental Trust	NDS 343-22
9/17/1991	0807009224	THE BOARD OF COUNTY COMMISSIONERS OF CECIL COUNTY	0016	0009	168	0.066	\$8,000.00	County & Town Lands	NDS 354-741
11/25/1991	0802009870	BOARD OF COUNTY COMMISSIONERS OF CECIL COUNTY	0042	23	268	1.529	\$0	County & Town Lands	NDS 364-193
12/18/1991	0801020188	RICH NECK FARM LLC	0060	0016	8	208.404	\$0.00	Maryland Environmental Trust	NDS 365-531
12/23/1991	0801025805	GREENER PASTURES EQUINE SANCTUARY	0063	0020	6	143.603	\$0.00	Maryland Environmental Trust	NDS 366-1
12/23/1991	0801064487	GREENER PASTURES EQUINE SANTUARY	0068	0002	4	4.998	\$0.00	Maryland Environmental Trust	NDS 366-1
8/25/1993 07-90-02Bce	0802025973	MOON NURSERIES OF MARYLAND INC	0049	0019	23	62.513	\$42,260.00	MALPF Easement	NDS 468-308
8/25/1993 07-90-02Ace	0802021625	MOON NURSERIES OF MARYLAND INC	0048	0012	20	67.881	\$58,236.80	MALPF Easement	NDS 468-292
8/25/1993 07-90-02ce	0802021811	MOON NURSERIES OF MARYLAND INC	0049	0013	2	144.509	\$124,239.30	MALPF Easement	NDS 468-300
9/27/1993	0807044143	TOWN OF PERRYVILLE	034B	1	834	1.800	\$550,000	County & Town Lands	NDS 456-860
10/5/1993	0807027877	TOWN OF PERRYVILLE	034E	0	35	0.598	\$150,000	County & Town Lands	NDS 456-793
11/4/1993	0802037963	THE TOWN OF CHESAPEAKE CITY	043C	0	466	2.250	\$205,000	County & Town Lands	NDS 464-320
11/4/1993	0802037955	THE TOWN OF CHESAPEAKE CITY	043C	0	465	2.333	see above	County & Town Lands	NDS 464-320
11/4/1993	0802001705	THE TOWN OF CHESAPEAKE CITY	043C	0	387	5.075	see above	County & Town Lands	NDS 464-320
12/10/1993 07-90-01exc	0801020633	QUIET ACRES FARM INC A MD CORP	0051	0021	9	363.157	\$439,644.48	MALPF Easement	NDS 470-901
12/23/1993 0264HAR93.CECI	0803013669	TOWN OF ELKTON	033E		2392	131.133	\$0.00	Common Open Space	NDS 469/830
5/9/1994	0807044127	MARYLAND TRANSPORTATION AUTHORITY	034E	1	834	1.340	\$45,000	State Lands	NDS 493-282
5/9/1994	0807044119	MARYLAND TRANSPORTATION AUTHORITY	034E	1	834	1.550	see above	State Lands	NDS 493-282
5/18/1994	0807044240	TOWN OF PERRYVILLE	034E	20	833	1.570	\$24,283	County & Town Lands	NDS 502-874
6/1/1994	0803085090	BOARD OF COUNTY COMMISSIONERS OF CECIL COUNTY	0020	0004	835	6.974	\$48,450.00	County & Town Lands	NDS 500-577
6/6/1994 07-91-05Ae	0802021749	THOMSON JOE MCKEE & JO ANN M	0048	0008	7	78.141	\$78,939.00	MALPF Easement	WLB 544-97
6/6/1994 07-93-03e	0802021676	THOMSON JOE MCKEE & JOANN MARIE	0048	0008	72	555.926	\$530,809.00	MALPF Easement	NDS 501/876
6/28/1994	0801007610	QUIET ACRES FARMS INC	0056	0012	46	269.076	\$0.00	ESLC	NDS 499-911 & WLB 1040-1
9/14/1994 07-91-10ce	0802021706	NORTHVIEW STALLION STATION INC	0048	0012	22	186.007	\$281,709.00	MALPF Easement	NDS 512-539
9/19/1994	0803031896	TOWN OF ELKTON	0048 027H	9	687	2.000	3281,709.00 0	County & Town Lands	NDS 516-608
11/21/1994 07-91-20e	0801005952	CARRION RANDALL PHILIP CARRION JOYCE S	0056	0008	6	254.272	\$378,450.00	MALPF Easement	WLB 519-309
2/21/1995 07-91-14e	0801005952	SWAN HARBOR LLC			61			MALPF Easement	WLB 530-842
	0802017881	COOLING MARY CATHARINE	0057 0042	0004 0022	61 229	506.182 41.226	\$498,650.00 \$0.00	Maryland Environmental Trust	WLB 530-842 WLB 535-26
2/21/1995							SOLUCI	INVERVISION ENVIRONMENTAL ITILIT	

2/27/1995 07-93-05Ae	0802037440	MCCAFFERY CECILE TIMOLAT	0048	0003	121	15.016			WLB 634-488
7/14/1995	0805016452	STATE OF MARYLAND DEPARTMENT OF NATURAL RESOURCES	0031	0024	1268	6.075	. ,		WLB 555-186
9/5/1995	0807014740	MAYOR & TOWN COUNCIL OF THE TOWN OF PORT DEPOSIT	028C	23	93	1.670	·	,	WLB 558-777
11/8/1995 07-93-02e	0802007894	HANEY AMIE	0048	0020	14	109.853	\$110,909.00	MALPF Easement	WLB 573-86
12/22/1995	0805107083	THE BOARD OF COUNTY COMMISSIONERS OF CECIL COUNTY	0018	0016	389	18.812	\$64,750.00	•	WLB 573-795
2/19/1996 07-91-01e	0809005080	MASON HENRY WALTON TRUSTEE MASON RICHARD R	0005	0021	21	105.332	\$328,076.80	MALPF Easement	WLB 528-716
4/10/1996 07-91-07Ax1	0802021757	WILLIAMS DAVID K JR & TRACEY R	0048	8000	76	51.011	\$51,000.00	MALPF Easement	WLB 589-355
5/14/1996 07-93-01e	0802005832	BURKHARD ALAN R & SARAH A	0043	0023	25	123.646	\$122,684.00	MALPF Easement	WLB 605-536
5/15/1996	0803032337	BOARD OF COUNTY COMMISSIONERS OF CECIL COUNTY	0321	0011	101	54.979	\$237,820.00	County & Town Lands	WLB 595-901
5/17/1996 07-91-06Ae	0802036649	ELLIOTT MARIE - TRUSTEE OF THE LAWRENCE S ELLIOTT TRUST	0048	8000	118	40.572	\$39,000.00	MALPF Easement	WLB 597-771
5/22/1996 07-87-11a	0802027534	UNICORN FARM LLC	0053	0002	35	50.008	se Unicorn Farm	MALPF Easement	WLB 1737-571
5/22/1996 07-87-05e	0802007886	MORGAN KEVIN MORGAN KRISTY J	0048	0015	15	105.212	\$90,018.00	MALPF Easement	WLB 1737-556
5/22/1996 07-87-09e	0802007967	WRIGHT HELENA A DUPONT TRUSTEE	0048	0016	105	178.208			WLB 1737-551
5/22/1996 07-87-10e	0802027542	JOHNSON BRIAN L	0048	0020	125	232.068	·		WLB 1737-566
5/22/1996 07-87-11	0802027534	UNICORN FARM LLC	0053	0002	35	125.572	·		WLB 1737-571
5/22/1996 07-87-10e	0802027542	JOHNSON BRIAN L	0048	0021	125	131.838	·		WLB 1737-566
5/22/1996 07-87-11a	0802027534	UNICORN FARM LLC	0053	0002	35	50.008			WLB 1737-571
7/2/1996 07-91-11Ace	0802042444		0049	0019	35	95.356			WLB 603-502
12/11/1996 07-90-03e	0801052241		0049	0019	67	299.667	·		WLB 603-302 WLB 627-784
							·		
3/21/1997 07-95-08A	0801062905	HUNT ROBERT C & DOROTHY	0056	0003	143	75.147	·		WLB 643-383
4/18/1997 07-93-08Ae	0804003160	CLINE BURNARD W JR	0005	0024	12	92.188	·		WLB 649-89
4/30/1997 07-95-09e	0802029421	BESTE DAVID & TERESA	0053	0013	21	107.119	· · · · · · · · · · · · · · · · · · ·		WLB 650-86
4/30/1997 07-95-10Ace	0802038617	MIDDLENECK EQUINE LLC	0053	0013	42	49.727	·		WLB 650-95
9/17/1997 07-91-08Ae	0802007924		0048	0014	82	82.491	·		WLB 1737-561
11/19/1997 07-95-05e	0802016400	PRICE ROBERT L	0053	0022	13	281.895	·		WLB 691-670
3/19/1998 07-93-07Ae	0804003179	CLINE BURNARD W JR	0005	0018	28	37.714			WLB 706-661
5/1/1998	0805082714	THE BOARD OF COUNTY COMMISSIONERS OF CECIL COUNTY	031B	0009	1166	29.007	\$250,000.00	County & Town Lands	WLB 715-614
5/14/1998 07-95-04ce	0801007785	QUILLEN DENNARD F III & QUILLEN JULIA A	0056	0020	34	172.544	\$231,490.00	MALPF Easement	3842/214
5/14/1998 07-96-04e	0809008756	WILSON LEONARD E JR & WILSON CHRISTOPHER P - LIFE EST	0004	0015	11	124.752	\$309,590.00	MALPF Easement	WLB 718-376
7/19/1998 07-93-04Ac	0802036614	THOMSON JOE M & JO ANN M	0048	0010	115	21.371	\$15,767.20	MALPF Easement	WLB 823-91
8/27/1998	0801003550	ORDINARY POINT FARM LLC	0060	0018	10	467.662	\$2,000,000.00	Rural Legacy	WLB 749-119
8/27/1998	0801065157	MUMFORD FAMILY TRUST LLC	0061	0014	52	167.848	\$0.00	Maryland Environmental Trust	WLB 749-119
9/4/1998	0806008178	HIGGINS JAMES J & ANN E	0023	0006	73	46.438	\$0.00	Cecil Land Trust	WLB 749-105
9/4/1998	0806049028	HURLEY JERRY D & KATHY A	0023	0005	696	28.296	\$0.00	Cecil Land Trust	WLB 749-105
9/4/1998	0807012616	MILLER AARON S MILLER LYDIA S	0023	0004	10	17.110	\$0.00	Cecil Land Trust	WLB 749-105
9/4/1998	0807000170	HUGHES MARVA D & HUGHES BEVERLY HUGHES WILLARD A JR	029E	0011	467	52.157	\$0.00	Cecil Land Trust	WLB 749-105
9/29/1998 07-93-06Acxe	0802021765	RIVER EDGE LLC	0048	0011	94	59.024	\$47,873.60	MALPF Easement	WLB 757-300
	0802021781	ROLAND FARM LLC	0054	0001	37	110.666			WLB 769/281
1/25/1999 07-97-01	0801016776	MARYLAND LLBC LLC	0061	8000	2	235.788			WLB 774-848
2/1/1999	0805060656	QUAINTANCE DOUGLAS TRUSTEE PRESS PAT TRUSTEE ET ALS	0041	0019	89	457.790	·		WLB 820-215
2/1/1999	USA		56	NO ID	NO ID	4.570	·	Federal	
2/1/1999	USA		56	NO ID	NO ID	253.069		Federal	
2/1/1999	USA		43	NO ID	NO ID	454.371		Federal	
2/1/1999	USA		43	NO ID	NO ID	1.653		Federal	
2/1/1999	USA		43	NO ID	NO ID	17.221		Federal	
2/1/1999	USA								
			43	NO ID	NO ID	3.113		Federal	
2/1/1999	U S A	THE HANTED CTATES OF AMEDICA HE FISH O MAIL DUES SERVICE	43	NO ID	NO ID	25.570		Federal	MUD 1010 67
2/1/1999	0807046464	THE UNITED STATES OF AMERICA US FISH & WILDLIFE SERVICE	0034	8000	96	177.470	· · · · · · · · · · · · · · · · · · ·		WLB 1919-67
2/1/1999	USA		47	NO ID	NO ID	351.696		Federal	
2/1/1999	USA		43	NO ID	NO ID	1.795		Federal	
2/1/1999	USA		43	NO ID	NO ID	276.108		Federal	
2/1/1999	USA		42	NO ID	NO ID	143.914		Federal	
2/12/1999 07-94-03e	0802016443	PRICE VALLEY FARM LLC	0053	0015	12	462.873	· · · · · · · · · · · · · · · · · · ·		WLB 781-341
2/12/1999 07-91-02e	0802016451	PLEASANTON LOUISA P	0053	0018	9	377.376			WLB 781-353
	0802042525	THOMSON JOE M & JO ANN M	0048	0010	133	43.592			WLB 798-517
6/24/1999	0805043395	ZICCARDI JAMES W & CAROLE R	0041	0007	315	25.617	\$38,931.20	• .	WLB 821-600
6/24/1999	0805048818	MCDANIEL J DAVID & MARIANNE S	0041	0013	88	183.026	\$244,831.52	Forest Legacy	WLB 821-575
7/15/1999 07-96-02ce	0802015978	LONG CREEK RANCH LC	0038	0021	27	504.047	\$1,035,520.00	MALPF Easement	WLB 823-206

9/13/1999		0801002988	EDITETHING TANGET	0060	0000	368	14.370	¢0.00	Namiland Francisco and Truck	WLB 848-413
		0803054705	FRUEHLING JAMES K TOWN OF ELKTON	033A	0008	178	41.968	\$0.00 \$390,500	Maryland Environmental Trust	WLB 847-430
10/19/1999					16				County & Town Lands	
12/20/1999		0805006678	TOWN COMMISSIONERS OF THE TOWN OF CHARLESTOWN	036A	11	186	2.588	\$145,000	County & Town Lands	WLB 862-718
6/5/2000		0806014984	FREEMAN JAMES W & ANN RAMSDELL	0017	0022	17	53.331	\$0.00	Cecil Land Trust	WLB 907-655
8/27/2000		0807008597	HALL MICHAEL W HALL ELIZABETH L	0022	0006	66	59.516	\$0.00	Cecil Land Trust	WLB 924-203
9/12/2000	0.00.01	0806033024	THE BOARD OF COUNTY COMMISSIONERS OF CECIL COUNTY	0016	0009	526	15.145	\$0.00	County & Town Lands	WLB 954-263
10/3/2000	0-96-01e	0808001030	PEMBROKE FARM LLC	0001	0021	24	168.657	\$336,000.00	MALPF Easement	WLB 943-278
10/3/2000		0807051921	THE TOWN OF PORT DEPOSIT	028C	23	394	0.186	\$0	County & Town Lands	WLB 932-702
12/21/2000	07-98-04Ae	0809002219	BROWN WAYNE C & RUTH M	0004	0022	12	70.916	\$171,150.00	MALPF Easement	WLB 957-192
2/20/2001		0807009372	JOHNSON WALTER L & HEIGHT CYNTHIA E	0023	0024	167	26.025	\$0.00	Cecil Land Trust	WLB 1003-54
6/22/2001	07-97-02e	0801014838	QUIET ACRES FARM INC	0057	0001	24	287.138	\$535,129.50	MALPF Easement	WLB 1015-454
10/25/2001		0801008242	PRICE CHRISTOPHER J GREEN KENNETH E	0056	23	25	86.546	\$156,392.37	Rural Legacy	WLB 1066-398
12/7/2001		0803002942	STATE HIGHWAY ADMININSTRATION OF THE DEPARTMENT OF TRANSPORTATION	032C	11	54	1.707	\$121,000	State Lands	WLB 1082-349
12/20/2001		0801009923	HAHN CHRISTOPHER CHARLES	0057	0018	7	179.079	\$0.00	Maryland Environmental Trust	WLB 1089-281
12/26/2001		0801003127	BAILEY ARTHUR B & MARGARET C TR GINN C BURKE & SABRINA A H	0061	0003	4	221.346	\$529,886.40	Rural Legacy	WLB 1102-243
1/15/2002		0804010035	BOARD OF COUNTY COMMISSIONERS OF CECIL COUNTY	0021	0001	586	91.537	\$594,000.00	County & Town Lands	WLB 1101-683
1/17/2002		0801007416	R AND J HART LLC	0056	0017	16	346.511	\$774,062.23	Rural Legacy	WLB 1104-411
1/17/2002	CE-92-01e	0801007416	R AND J HART LLC	0056	0017	16	346.511		District	
2/15/2002		0809004890	MACKIE PAULINE A TRUSTEE CROUCH ROBERT T TRUSTEE	0012	0002	133	133.830	\$407,042.02	Rural Legacy	WLB 1127-140
2/15/2002		0808003866	WISNIEWSKI MICHAEL S	8000	0002	96	99.147	\$313,472.94	MALPF Easement	WLB 1116-515
2/20/2002	07-87-01Ae	0804016815	SNYDER STERLING E - LIFE ESTATE SNYDER EUGENE & CHERYL	0006	0022	17	46.029	\$132,000.00	MALPF Easement	WLB 810-156
4/8/2002		0803018385	THE BOARD OF COUNTY COMMISSIONERS OF CECIL COUNTY	027H	0011	309	0.243	\$149,500.00	County & Town Lands	WLB 1142-598
4/8/2002		0803018415	THE BOARD OF COUNTY COMMISSIONERS OF CECIL COUNTY	027H	0011	156	0.171	\$0.00	County & Town Lands	WLB 1142-598
4/8/2002		0803024016	THE BOARD OF COUNTY COMMISSIONERS OF CECIL COUNTY	027H	0010	428	0.166	\$65,000.00	County & Town Lands	WLB 1142-576
4/8/2002		0803013898	THE BOARD OF COUNTY COMMISSIONERS OF CECIL COUNTY	027H	0004	609	0.170	\$42,500.00	County & Town Lands	WLB 1142-590
4/8/2002		0803030512	THE BOARD OF COUNTY COMMISSIONERS OF CECIL COUNTY	027H	0004	229	0.188	\$73,200.00	County & Town Lands	WLB 1142-583
4/8/2002		0803013901	THE BOARD OF COUNTY COMMISSIONERS OF CECIL COUNTY	027H	0004	829	0.141	\$0.00	County & Town Lands	WLB 1142-590
4/8/2002		0803030490	THE BOARD OF COUNTY COMMISSIONERS OF CECIL COUNTY	027H	0004	230	0.196	\$116,500.00	County & Town Lands	WLB 1182-529 & WLB 1142-569
4/8/2002		0801022962	GROVE NECK LAND PARTNERS LLC	0060	0005	7	171.873	\$384,134.34	Rural Legacy	WLB 1148-617
4/12/2002		0802013789	GEISBRECHT THEODORE FOELLER CARRIE	0042	0023	336	32.378	\$0.00	Cecil Land Trust	WLB 1174-264
4/15/2002		0806048919	THE MAYOR AND COMMISSIONERS OF THE TOWN OF RISING SUN	010B	4	794	9.910	\$29,000	County & Town Lands	WLB 1147-1
6/5/2002		0803020673	THE BOARD OF COUNTY COMMISSIONERS OF CECIL COUNTY	027H	0010	153	0.676	\$96,500.00	County & Town Lands	WLB 1174-737
6/5/2002		0803020665	THE BOARD OF COUNTY COMMISSIONERS OF CECIL COUNTY	027H	0017	397	3.086	\$130,000.00	County & Town Lands	WLB 1174-730
6/10/2002		0803020649	THE BOARD OF COUNTY COMMISSIONERS OF CECIL COUNTY	027H	0011	155	0.208	\$130,000.00	County & Town Lands	WLB 1174-730
6/10/2002		0803020681	THE BOARD OF COUNTY COMMISSIONERS OF CECIL COUNTY	027H	0011	620	0.296	\$0.00	County & Town Lands	WLB 1174-737
6/10/2002		NO ID		0311	0011		0.413		County & Town Lands	Farr Creek Mitigation site
6/10/2002		ROW		0311	0011		0.399		County & Town Lands	Farr Creek Mitigation site
6/10/2002		0803032132	THE BOARD OF COUNTY COMMISSIONERS OF CECIL COUNTY	027H	0010	501	0.161	\$75,600.00	County & Town Lands	WLB 1174-745
6/12/2002		0801026739	STAPLETON GAIL L C TRUSTEE	0059	8000	2	312.716	\$300,416.50	MALPF Easement	WLB 887-14
7/2/2002	07-99-01e	0806003990	FREEMAN JAMES W & ANN RAMSDELL	0017	0016	16	159.059	\$444,424.00	MALPF Easement	WLB 1189-407
7/5/2002		0803023974	THE BOARD OF COUNTY COMMISSIONERS OF CECIL COUNTY	027H	0010	223	0.228	\$45,500.00	County & Town Lands	WLB 1189-347
7/5/2002		0803000737	THE BOARD OF COUNTY COMMISSIONERS OF CECIL COUNTY	027H	0010	222	0.249	\$32,250.00	County & Town Lands	WLB 1189-354
7/9/2002		0804005295	EDBK KELLEY REAL ESTATE LLC C/O ED KELLEY	0014	0019	135	108.698	\$310,635.59	Rural Legacy	WLB 1193-294
8/7/2002	07-00-01e	0801007351	DAVIS EDGAR L & VIRGINIA L	0057	0016	6	182.528	\$233,590.00	MALPF Easement	WLB 1213-291
8/19/2002		0804039211	SNYDER STERLING E - LIFE ESTATE SNYDER EUGENE V & CHERYL A	0006	0022	61	24.558	\$66,019.52	MALPF Easement	WLB 1127-273
8/20/2002		0801007394	DAVIS MAE C	0062	0005	5	185.340	\$225,600.00	MALPF Easement	WLB 1212-308
8/22/2002		0803005550	THE BOARD OF COUNTY COMMISSIONERS OF CECIL COUNTY	027H	0004	228	0.162	\$92,000.00	County & Town Lands	WLB 1211-230
8/23/2002	07-98-02	0801021729	SAINT STEPHENS P E CHURCH	0057	0007	1	267.320	\$406,890.00	MALPF Easement	WLB 1212-327
9/12/2002		0802007797	SYCAMORE HALL FARM LLC	0048	0017	18	205.277	\$246,141.60	MALPF Easement	WLB 1273-35
9/19/2002		0803035166	THE BOARD OF COUNTY COMMISSIONERS OF CECIL COUNTY	027H	0010	220	0.592	\$0.00	County & Town Lands	WLB 1227-140
9/20/2002		0803016269	THE BOARD OF COUNTY COMMISSIONERS OF CECIL COUNTY	027H	0011	600	0.227	\$47,000.00	County & Town Lands	WLB 1227-667
10/11/2002		0807040806	THE TOWN OF PORT DEPOSIT	022H	22	30	31.796	\$250,000	County & Town Lands	WLB 1240-59
10/11/2002		0807006047	THE TOWN OF PORT DEPOSIT	0022	22	30	35.200	see above	County & Town Lands	WLB 1240-59
10/30/2002		0807013701	WOODLANDS-COUDON INC & COUDON WILSON L & ETALS	034C	0011	43	169.302	\$0.00	Cecil Land Trust	WLB 1250-680
11/4/2002	07-00-03c	0801008714	OBENSHAIN FAMILY LLC	0062	0004	52	159.217	\$186,564.00	MALPF Easement	WLB 1254-691
11/18/2002	J. 00 030	0801062158	RICE GEARY R & JUNE A	0060	0018	487	107.852	\$297,302.89	Rural Legacy	WLB 1272-472
11/21/2002	07-94-06	0802022079	MIDDLENECK EQUINE LLC	0053	0013	5	103.767	\$135,782.40	MALPF Easement	WLB 1272-106
11/21/2002		0802022079	WRIGHT HELENA A DUPONT TRUSTEE	0033	0013	106	243.503	\$235,950.00	MALPF Easement	WLB 1272-100 WLB 1187-420
11/21/2002	07-07-00E	0002022033	MANIGHT HEFFIAN A DOLOME HYOTEE	0046	0023	100	443.303	72JJ,7JU.UU	INITEL LASCINGIIL	MATO 1101-450

11/27/2002	0803110052	TOWN OF ELKTON	033A	16	178	9.673	\$715,000	County & Town Lands	WLB 1267-575
12/30/2002 07-01-14A	0801005804	CAREY EARL JR & REDA A	0056	0010	39	117.811	\$127,735.58	MALPF Easement	WLB 1293-511
3/21/2003 07-01-10	0801063995	CLAY FARMS GP	0057	0010	83	113.046	\$186,265.76	MALPF Easement	WLB 1468-732
5/6/2003	0803002764	THE BOARD OF COUNTY COMMISSIONERS OF CECIL COUNTY	027H	0011	291	0.296	\$99,750.00	County & Town Lands	WLB 1374-76
5/6/2003	0803016323	THE BOARD OF COUNTY COMMISSIONERS OF CECIL COUNTY	027H	0011	621	0.553	\$0.00	County & Town Lands	WLB 1374-76
6/4/2003	0803117510	TOWN OF ELKTON	033A	16	2470	10.110	\$0	County & Town Lands	WLB 1399-179
7/26/2003 07-01-05	0806000223	ALLRED DAVID MICHAEL	0010	0019	249	112.096	\$326,967.20	MALPF Easement	WLB 1457-243
9/3/2003 07-01-21Ac	0801067036	ZOOK STEPHEN R ZOOK SALLIE K	0062	0007	161	84.128	\$121,200.00	MALPF Easement	WLB 1473-292
9/3/2003 07-01-20Ac	0801067028	KING BENUEL S & SADIE F	0062	0002	160	66.528	\$97,800.00	MALPF Easement	WLB 1473-305
9/3/2003 07-01-22Ac	0801067044	STOLTZFUS SAMUEL J & SADIE S	0062	0007	162	94.149	\$136,650.00	MALPF Easement	WLB 1473-280
10/10/2003 07-91-16	0802008017	GREAT HOUSE FARM LLC	0053	0003	20	86.583	\$128,700.00	MALPF Easement	WLB 1506-423
10/10/2003 07-91-19	0802008009	GREAT HOUSE HOLDINGS LLC	0053	0004	23	108.198	\$153,527.40	MALPF Easement	WLB 1506-457
10/10/2003 07-91-17	0802008017	GREAT HOUSE FARM LLC	0053	0003	20	70.548	\$128,700.00	MALPF Easement	WLB 1506-423
10/10/2003 07-91-18	0802008009	GREAT HOUSE HOLDINGS LLC	0053	0004	23	116.383	\$161,157.10	MALPF Easement	WLB 1506-445
10/10/2003 07-01-01-01	0802008017	GREAT HOUSE FARM LLC	0053	0003	20	6.003	\$0.00	MALPF Easement	WLB 1506-423
10/10/2003 07-01-01-02	0802008017	GREAT HOUSE FARM LLC	0053	0003	20	7.285	\$0.00	MALPF Easement	WLB 1506-423
10/30/2003 07-99-07A	0809002499	ENGLAND WILLIAM G & LISA M ENGLAND JOHN C & JACQUELINE	0011	0017	9	69.226	\$180,264.00	MALPF Easement	WLB 1523-736
12/18/2003	0805041287	HUGHES NANCY M & ARGUDO AMY M TRUSTEES FOR SHADY BEACH TRUST	0031	0016	410	42.210	\$0.00	CLT-MET	WLB 1558-13
12/26/2003	0802007908	MORGAN KEVIN MORGAN KRISTY J	0048	0021	120	60.276	\$0.00	ESLC	WLB 1560-655
1/8/2004	0801026143	CONSOLIDATED BOILER TUBE INC	0060	0006	347	145.229	\$333,489.00	Rural Legacy	WLB 1462-647
1/8/2004	0801012746	GOONER RALPH & CROUSE THOMAS STEVEN	0061	0001	1	387.395	\$789,931.00	Rural Legacy	WLB 1571-328
2/5/2004	0807043864	TOWN OF PERRYVILLE	034E	20	834	0.370	\$117,500	County & Town Lands	WLB 1583-232
2/5/2004	0807043880	TOWN OF PERRYVILLE	034E	20	834	0.410	see above	County & Town Lands	WLB 1583-232
2/5/2004	0807043902	TOWN OF PERRYVILLE	034E	20	834	0.420	see above	County & Town Lands	WLB 1583-232
2/18/2004	0807002181	CARROLL THOMAS M III	029G	0020	243	47.748	\$0.00	Cecil Land Trust	WLB 1628-463
2/26/2004 07-91-03A	0809004920	LAPP CHRISTIAN G LAPP ANNIE G	0005	0020	97	75.910	\$218,358.00	MALPF Easement	WLB 1596-216
2/26/2004 07-01-13A	0809011900	RUSSELL JOHN MATTHEW JR & RUSSELL DIANA MARIE	0005	0022	152	71.110	\$187,908.00	MALPF Easement	WLB 1596-189
3/18/2004 07-02-04	0801012657	HURTT WOODLAND TRUSTEE &	0057	0005	4	180.553	\$371,328.30	MALPF Easement	WLB 1616-86
3/22/2004 07-01-15A	0806000274	HAINES STEVEN CHARLES HAINES LINDSAY GRAHAM	0009	0024	120	47.099	\$193,557.98	MALPF Easement	WLB 1616-212
5/14/2004 07-99-08A	0809002480	ENGLAND CHARLES CLIFFORD ENGLAND JACQUELINE MAE ETALS	0011	0017	26	70.129	\$207,488.00	MALPF Easement	WLB 1657-544
6/15/2004	0803024032	THE BOARD OF COUNTY COMMISSIONERS OF CECIL COUNTY	027H	0010	227	0.168	\$89,000.00	County & Town Lands	WLB 1679-614
6/15/2004	0803024024	THE BOARD OF COUNTY COMMISSIONERS OF CECIL COUNTY	027H	0010	398	0.179	\$0.00	County & Town Lands	WLB 1679-614
9/1/2004	0801067885	BRISTOW WESLEY BRIAN & SANDRA L	0056	0022	167	100.220	\$0.00	Maryland Environmental Trust	WLB 1730-509
9/1/2004	0801007556	PRICE CHRISTOPHER JAMES	0056	0022	14	97.477	\$0.00	Maryland Environmental Trust	WLB 1730-494
2/23/2005	0803030156	THE BOARD OF COUNTY COMMISSIONERS OF CECIL COUNTY	027H	0004	274	0.221	\$72,500.00	County & Town Lands	WLB 1839-147
3/31/2005	0805117917	HARMONY HALL FARM LLC	0042	0007	444	94.639	\$230,000.00	Forest Legacy	WLB 1875-245
3/31/2005	0805022371	HARMONY HALL FARM LLC	0041	0017	108	89.987	\$400,000.00	Forest Legacy	WLB 1875-262
7/29/2005	0807055765	TOWN OF PERRYVILLE	034F		100	20.030	\$0	County & Town Lands	WLB 1944-353
8/17/2005	0803019411	THE BOARD OF COUNTY COMMISSIONERS OF CECIL COUNTY	027H	0010	226	0.297	\$129,900	County & Town Lands	WLB 1958-547
8/17/2005	0803019403	THE BOARD OF COUNTY COMMISSIONERS OF CECIL COUNTY	027H	0010	327	0.222	\$0.00	County & Town Lands	WLB 1958-547
8/17/2005	0803082032	THE BOARD OF COUNTY COMMISSIONERS OF CECIL COUNTY	027H	0010	326	0.147	\$0.00	County & Town Lands	WLB 1958-547
11/16/2005	0806052568	KILBY'S INC	0010	0023	814	58.803	\$0.00	CLT-MET	WLB 2524-293
12/2/2005 07-01-19Ac	0801009958	FISHER LEVI S JR FISHER FANNIE L	0062	0007	2	81.727	\$96,480.00	MALPF Easement	WLB 2037-259
1/2/2006	0809006621	MCMILLAN JESSE J & PATRICIA A	0002	0007	86	107.315	\$440,439.24	Rural Legacy	WLB 2057-259 WLB 2058-077
1/20/2006	0802022494	LEFEBVRE HENRY E JR & MICUCIO CARMEN & ETALS	0038	0002	435	3.777	\$0.00	Private	WLB 2072-577
3/28/2006	0805026075	TOWN COMMISSIONERS OF CHARLESTOWN	031G	19	525	1.380	\$162,000	County & Town Lands	2113/536
3/28/2006	0805026073	TOWN COMMISSIONERS OF CHARLESTOWN  TOWN COMMISSIONERS OF CHARLESTOWN	031G	19	260	0.459	\$143,000	County & Town Lands	2113/553
8/21/2006 CE-06-12	0806008518	HERZOG CHARLES H	0016	0012	291	20.410	₹±3,000	District	WLB 2195/62
8/21/2006 CE-00-12 8/21/2006 CE-02-01c	0809000488	LONG GREEN FARMS INC	0018	0012	93	107.414		District	WLD 2133/02
8/21/2006 CE-95-03	0808006164		0018	0004					
	0809012753	OCTORARA LLC ENGLAND WILLIAM G & LISA M	0016	0002	165 369	105.223		District	
8/21/2006 CE-01-12A						35.779		District	
8/21/2006 CE-07-11	0809008411	THE KNOLL LLC	0012	0015	61	100.799		District	
8/21/2006 CE-07-09	0804008812	PETERSON RICHARD PAUL SR	0013	0016	310	27.441		District	<del> </del>
	0806011357	MAHONEY JOSEPH J & ANDREA	0011	0014	318	90.112		District	
8/21/2006 CE-02-05	0001010	B. (00 E) ( B. 1.4 E) 4				46.000		District	1
8/21/2006 CE-07-06	0804010779	RUSSELL PAMELA	0013	0007	358	46.902			
8/21/2006 CE-07-06 8/21/2006 CE-02-03c	0809000526	LONG GREEN FARMS INC	0011	0022	11	67.899		District	
8/21/2006 CE-07-06							\$637,325.00 \$365,057		WLB 2235-118 WLB 2240-622

44/45/2026		Innonnaria	TENOLAND VENNETUNIO A FLAINE	0044	2016	244	5 000	das 000 00	200	NU D 2252 644
11/15/2006		0809002502	ENGLAND KENNETH N & A ELAINE	0011	0016	241	5.930	\$25,000.00		WLB 2250-611
12/15/2006		0804002466	STATE OF MARYLAND TO THE USE OF DEPT OF NATURAL RESOURCES	0014	0020	134	11.706	\$575,000.00		WLB 2263-186
12/15/2006		0804009584	STATE OF MARYLAND TO THE USE OF DEPT OF NATURAL RESOURCES	0014	0020	346	6.430	\$575,000.00		WLB 2263-186
1/9/2007		0801067109	COLEMAN JOHN F TRUSTEE	0058	0017	72	153.959	\$619,229.28		WLB 2275-431
1/9/2007	07-04-03	0801067109	COLEMAN JOHN F TRUSTEE	0058	0017	72	119.771	\$852,439.48		WLB 2275-452
3/23/2007		0809008527	STOLTZFUS DAVID K & MALINDA S	0005	0014	17	70.627	\$280,000.00	ŭ ,	WLB 2314-579
4/3/2007	07-98-01	0802013541	MCLEER LAUREEN D	0042	0024	5	325.935	. , ,		WLB 2318-1
8/28/2007		0805107059	BOARD OF COUNTY COMMISSIONERS OF CECIL COUNTY	0025	0017	778	4.763	\$0.00	1	WLB 2397-679
12/17/2007		0809008896	YALE JAMES V JR	0005	0019	19	82.417	\$101,226.00		WLB 2446-159
12/20/2007		0801069985	HORN DEBORAH L -TRUSTEE	0052	0014	504	204.763	\$0.00	ESLC	WLB 2449-399
12/20/2007		0809019189	MCMILLAN JESSE J	0011	0004	423	33.514	\$0.00		WLB 2448-617
12/20/2007		0809019170	MCMILLAN JESSE J	0011	0004	422	34.883	\$0.00		WLB 2448-617
12/26/2007		0806017339	KILBY'S INC	0010	0023	33	122.893	\$0.00		WLB 2438-367
2/14/2008	07-06-09	0801007564	RAECH PAUL A	0061	0002	20	284.529	\$2,828,500.00		WLB 2467-313
3/4/2008		0801060430	STATE OF MARYLAND DEPARTMENT OF NATURAL RESOURCES	0060	0005	451	1.803	\$0.00		WLB 2473-340
3/4/2008		0801026828	STATE OF MARYLAND	0060	0011	9	732.637	\$14,300,000.00	State Lands	WLB 2473-340
3/5/2008		0802029537	RIVEREDGE LLC	0049	0001	27	95.132	\$0.00	ESLC-MET	WLB 2475-572
3/5/2008		0802016206	RIVEREDGE LLC	0048	0006	5	104.901	\$0.00	ESLC-MET	WLB 2475-572
3/5/2008		0802029049	RIVEREDGE LLC	0049	0007	26	117.195	\$0.00	ESLC-MET	WLB 2475-572
3/5/2008		0802019078	RIVEREDGE LLC	0048	0011	9	204.571	\$0.00	ESLC-MET	WLB 2475-572
3/26/2008		0806000681	BALDERSTON FARM LLC	0017	0007	51	51.355	\$487,500.00	PDR	WLB 2489-358
3/28/2008		0809002464	ENGLAND FARMS INC	0011	0017	8	81.466	\$411,925.00	PDR	WLB 2494-47
4/8/2008		0803030504	THE BOARD OF COUNTY COMMISSIONERS OF CECIL COUNTY	027H	0004	721	0.462	\$0.00	County & Town Lands	WLB 1142-569
5/28/2008		0809024123	BOARD OF COUNTY COMMISSIONERS OF CECIL COUNTY	0012	0007	3	88.887	\$0.00	County & Town Lands	WLB 2511-344
5/28/2008		0809001972	BOARD OF COUNTY COMMISSIONERS OF CECIL COUNTY	0012	0007	3	14.187	\$2,686,000.00	County & Town Lands	WLB 2511-344
5/28/2008		0808016143	EXELON GENERATION COMPANY LLC ATTN REAL ESTATE TAX DEPT	0016	0013	482	51.004	\$0.00	County & Town Lands	Conowingo Park
6/4/2008		0805041449	MCGRADY HARVEY ENNIS & SUSAN R	0018	8000	19	69.171	\$499,999.80	PDR	WLB 2521-311
6/12/2008		0809005897	BOARD OF COUNTY COMMISSIONERS OF CECIL COUNTY	0011	0012	268	4.043	\$1,400476.00	County & Town Lands	WLB 2517-21
6/12/2008		0809005994	BOARD OF COUNTY COMMISSIONERS OF CECIL COUNTY	0011	0012	266	3.074	\$0.00	County & Town Lands	WLB 2517-21
6/13/2008	0701-09	0806000541	AYERS FARM LLC	0017	0006	9	147.928	\$585,960.00	MALPF Easement	WLB 2522-334
6/18/2008		0807044178	MAYOR AND COMMISSIONERS OF THE TOWN OF PERRYVILLE	034E	1	834	3.980	\$1,500,000	County & Town Lands	WLB 2519-555
6/18/2008		0807030606	MAYOR AND COMMISSIONERS OF THE TOWN OF PERRYVILLE	034E	1	760	1.470	see above	County & Town Lands	WLB 2519-555
6/30/2008		0805123976	THE TOWN OF CHARLESTOWN MARYLAND	031G	19	1281	0.240	\$0	County & Town Lands	WLB 2524-602
7/11/2008	07-05-01	0809005013	ESH JONATHAN S ESH MALINDA S	0004	0015	1	60.183	\$174,976.00	MALPF Easement	WLB 2528-80
7/11/2008	07-01-16A	0806000568	AYERS FARM LLC	0017	0005	91	44.016	\$113,430.00	MALPF Easement	WLB 2522-334
10/30/2008		0803035158	THE BOARD OF COUNTY COMMISSIONERS OF CECIL COUNTY	027D	12	108	0.869	\$280,000	County & Town Lands	WLB 2560-310
12/8/2008		0804017455	HOWELL BARBARA S	0013	0014	183	52.278	\$436,140.25	Rural Legacy	WLB 2583-24
12/16/2008	07-08-01	0801010182	GENERATION THREE FARM LLC	0061	0003	3	184.541	\$2,094,103.40	MALPF Easement	WLB 2572-707
12/24/2008		0809000887	STOLTZFUS AMOS S STOLTZFUS KATIE S	0005	0020	20	163.231	\$816,971.20	Rural Legacy	WLB 2578-340
3/23/2009	07-88-03	0804011007	MACKIE JOHN VERNON MACKIE WILLIAM ANDREW	0006	0014	6	139.791	\$1,420,250.27	MALPF Easement	WLB 2624-296
6/5/2009		0801009915	QUIET ACRES FARM INCORPORATED	0052	0024	20	359.689	\$1,504,960.00		WLB 2666-133
2/23/2010		0805042003	MCNATT HARVEY F JR & LONG LINDA L & WALTER K JR	0018	0022	34	146.093	\$472,290.00		WLB 2815-486
3/29/2010		0801070002	STATE OF MARYLAND	0058	0012	8	392.540	\$0.00		WLB 2814-418
3/29/2010		0801070010	STATE OF MARYLAND	0058	0012	8	315.567	\$0.00		WLB 2814-418
3/29/2010		0801021451	STATE OF MARYLAND	0058	0012	8	225.075	\$7,100,000.00		WLB 2814-418
3/29/2010		0801021443	STATE OF MARYLAND	0059	0007	175	0.815	\$0.00		WLB 2814-418
4/26/2010		0807043848	TOWN OF PERRYVILLE	034E	20	834	0.640	\$42,500		WLB 2827-53
6/20/2010	07-94-02A	0804015894	GRANGER PAUL A JR GRANGER JENNIFER L	0006	0014	21	55.292	·		WLB 2861-252
6/20/2010		0809000917	BROWN M ELIZABETH & SCOTT A	0004	0014	8	61.980	, ,	District	
6/20/2010		0809005536	MONTGOMERY PAUL & RICHARD	0004	0021	9	68.276		District	
7/2/2010		0809007792	STAFFORD WAYNE C & STAFFORD SANDRA B	0012	0018	20	148.159	\$1,083,750.00		WLB 2865-43
7/9/2010	07-07-03	0802013185	MAJOR FARMS LLC	0048	0001	1	146.599		• •	WLB 2865-359
7/26/2010		0809005714	MCCREARY FARM LLC	0011	0001	17	123.695			WLB 2803-333 WLB 2872-225
7/28/2010	00 00	0804008812	PETERSON RICHARD PAUL SR	0013	0016	310	27.441	\$203,202.45		WLB 2874-469
9/2/2010		0807001487	MT ARARAT FARM	029D	0010	69	29.364	•	<u> </u>	WLB 2891-470
9/7/2010		0803101363	STATE OF MARYLAND RECORDS & RESEARCH SECTION	032C	11	489	20.000	\$400,000		WLB 2891-82
12/10/2010		0804014936	KING STEVEN L KING EMMA F	0012	0011	33	148.882			WLB 2962/83
12/10/2010	CF_01_17A	0806011276	MADRON SHAWN D & JOHN W	0009	0011	123	21.634	71,004,007.00	District	***************************************
17/10/2010	CF-01-1/W	00000112/0	וויוסנ אין אוואיאוו איז אוויסנא איז איז אוויסנא איז איז איז איז איז איז איז איז איז אי	0003	0024	123	41.034		טוטנו ונג	

6/20/2011	0808009716	GIRL SCOUT COUNCIL OF CENTRAL MARYLAND INC	10000	0004	54		ĆE 017 012 00	Drogram Onen Craca (DND)	DWI 2040/166
6/30/2011			0008			582.892	\$5,017,812.00	Program Open Space (DNR)	DWL 3049/166
8/4/2011	0804028295	BOARD OF COUNTY COMMISSIONERS OF C	0021	0011	799	0.179	\$0.00	County & Town Lands	DWL 3059/21
8/4/2011	0804028201	BOARD OF COUNTY COMMISSIONERS OF C	0021	0011	799	0.087	\$0.00	County & Town Lands	DWL 3059/21
8/4/2011	0804028228	BOARD OF COUNTY COMMISSIONERS OF C	0021	0011	799	0.179	\$0.00	County & Town Lands	DWL 3059/21
8/4/2011	0804028236	BOARD OF COUNTY COMMISSIONERS OF C	0021	0011	799	0.179	\$0.00	County & Town Lands	DWL 3059/21
8/4/2011	0804028244	BOARD OF COUNTY COMMISSIONERS OF C	0021	0011	799	0.179	\$0.00	County & Town Lands	DWL 3059/21
8/4/2011	0804028252	BOARD OF COUNTY COMMISSIONERS OF C	0021	0011	799	0.179	\$0.00	County & Town Lands	DWL 3059/21
8/4/2011	0804033566	BOARD OF COUNTY COMMISSIONERS OF C	0021	0011	799	0.179	\$0.00	County & Town Lands	DWL 3059/21
8/4/2011	0804028287	BOARD OF COUNTY COMMISSIONERS OF C	0021	0011	799	0.179	\$0.00	County & Town Lands	DWL 3059/21
8/4/2011	0804028260	BOARD OF COUNTY COMMISSIONERS OF C	0021	0011	799	0.179	\$0.00	County & Town Lands	DWL 3059/21
8/4/2011	0804028279	BOARD OF COUNTY COMMISSIONERS OF C	0021	0011	799	0.179	\$0.00	County & Town Lands	DWL 3059/21
8/4/2011	0804031954	BOARD OF COUNTY COMMISSIONERS	0021	0011	0781	0.122	\$0.00	County & Town Lands	DWL 3059/21
8/4/2011	0804031962	BOARD OF COUNTY COMMISSIONERS	0021	0011	0781	0.061	\$0.00	County & Town Lands	DWL 3059/21
8/4/2011	0804031970	BOARD OF COUNTY COMMISSIONERS	0021	0011	0781	0.068	\$0.00	County & Town Lands	DWL 3059/21
8/4/2011	0804031989	BOARD OF COUNTY COMMISSIONERS	0021	0011	0781	0.051	\$0.00	County & Town Lands	DWL 3059/21
8/4/2011	0804031997	BOARD OF COUNTY COMMISSIONERS	0021	0011	0781	0.060	\$0.00	County & Town Lands	DWL 3059/21
8/4/2011	0804032004	BOARD OF COUNTY COMMISSIONERS	0021	0011	0781	0.117	\$0.00	County & Town Lands	DWL 3059/21
8/4/2011	0804032101	BOARD OF COUNTY COMMISSIONERS	0021	0011	0781	0.054	\$0.00	County & Town Lands	DWL 3059/21
8/4/2011	0804032128	BOARD OF COUNTY COMMISSIONERS	0021	0011	0781	0.076	\$0.00	County & Town Lands	DWL 3059/21
8/4/2011	0804032136	BOARD OF COUNTY COMMISSIONERS	0021	0011	0781	0.054	\$0.00	County & Town Lands	DWL 3059/21
8/4/2011	0804032144	BOARD OF COUNTY COMMISSIONERS	0021	0011	0781	0.054	\$0.00	County & Town Lands	DWL 3059/21
8/4/2011	0804032152	BOARD OF COUNTY COMMISSIONERS	0021	0011	0781	0.127	\$0.00	County & Town Lands	DWL 3059/21
8/4/2011	0804032160	BOARD OF COUNTY COMMISSIONERS	0021	0011	0781	0.107	\$0.00	County & Town Lands	DWL 3059/21
8/4/2011	0804032179	BOARD OF COUNTY COMMISSIONERS	0021	0011	0781	0.056	\$0.00	County & Town Lands	DWL 3059/21
8/4/2011	0804032187	BOARD OF COUNTY COMMISSIONERS	0021	0011	0781	0.080	\$0.00	County & Town Lands	DWL 3059/21
8/4/2011	0804032195	BOARD OF COUNTY COMMISSIONERS	0021	0011	0781	0.059	\$0.00	County & Town Lands	DWL 3059/21
8/4/2011	0804032209	BOARD OF COUNTY COMMISSIONERS	0021	0011	0781	0.054	\$0.00	County & Town Lands	DWL 3059/21
8/4/2011	0804032217	BOARD OF COUNTY COMMISSIONERS	0021	0011	0781	0.057	\$0.00	County & Town Lands	DWL 3059/21
8/4/2011	0804032225	BOARD OF COUNTY COMMISSIONERS	0021	0011	0781	0.138	\$0.00	County & Town Lands	DWL 3059/21
8/4/2011	0804032233	BOARD OF COUNTY COMMISSIONERS	0021	0011	0781	0.103	\$0.00	County & Town Lands	DWL 3059/21
8/4/2011	0804032241	BOARD OF COUNTY COMMISSIONERS	0021	0011	0781	0.053	\$0.00	County & Town Lands	DWL 3059/21
8/4/2011	0804032268	BOARD OF COUNTY COMMISSIONERS	0021	0011	0781	0.094	\$0.00	County & Town Lands	DWL 3059/21
8/4/2011	0804032276	BOARD OF COUNTY COMMISSIONERS	0021	0011	0781	0.071	\$0.00	County & Town Lands	DWL 3059/21
8/4/2011	0804032284	BOARD OF COUNTY COMMISSIONERS	0021	0011	0781	0.140	\$0.00	County & Town Lands	DWL 3059/21
10/20/2011	0803020533	STATE OF MARYLAND DEPT OF NATURAL	0032	0021	102	63.906	\$1,078,205.00	State Lands	WLB 3093-7
10/20/2011	0803020525	STATE OF MAYLAND DEPT OF NATURAL R	0037	0004	1	131.875	\$0.00	State Lands	WLB 3093-7
12/21/2011 MS# 3931	0802022184	GUIBERSON DOLORES	043F	17	247	7.211	\$0.00	Private	DWL 3131-294
8/6/2012 07-00-08A	0801004638	DRUMMOND PAUL DRUMMON KATHERINE RENEE	0059	0019	27	61.780	\$146,697.50	MALPF Easement	DWL 3238-473
8/6/2012 CE-01-24A	0801060066	SCHMIDT JULIUS THOMAS SCHMIDT JOANN	0052	0013	467	19.162	, ,	District	
8/29/2012 07-06-04	0802035561	GARREN FAMILY REAL ESTATE PARTNERSHIP	0053	0014	24	47.005	\$300,000.00	MALPF Easement	DWL 3259-230
8/29/2012 CE-06-03	0802038641	GARREN FAMILY REAL ESTATE PARTNSHP	0053	0013	45	61.202	, ,	District	
8/29/2012 CE-91-09Ac	0802007908	MORGAN KEVIN MORGAN KRISTY J	0048	0021	120	60.276		District	
8/29/2012 CE-87-07pt	0802022125	THOMSON JOE M & JO ANN M	0048	0023	21	198.894		District	
8/29/2012 CE-87-06	0802015870	THOMSON JOE MCKEE & JOANN	0048	0015	16	321.437		District	
8/29/2012 CE-07-02	0802013460	SODOM ACRES LLC	0043	0019	4	155.745		District	+
8/29/2012 CE-89-01	0802019329	STUBBS EDWARD JR TRUSTEE	0038	0022	28	113.224		District	
8/29/2012 CE-01-08C	0806002722	KING HENRY Z KING RACHEL K	0017	0014	24	43.128		District	
8/29/2012 CE-99-02	0806014984	FREEMAN JAMES W & ANN RAMSDELL	0017	0014	17	53.272		District	
8/29/2012 07-06-05	0802039443	GARREN FAMILY REAL ESTATE PARTNERSHIP	0017	0022	24	57.237	\$300,000.00	MALPF Easement	DWL 3259-208
	0801019570	SIZEMORE GERALD REX & DIANE L	0056	0014	81		\$300,000.00		DWL 3239-208
8/29/2012 CE-00-02	0801019570	MCCAULEY ROBERT GAREY MCCAULEY BEALE THEREZA MARIE	0056	0019	102	185.518 60.313		District	+
8/29/2012 CE-07-10							¢400 000 00	District	DWI 2202/88
11/2/2012	0809001204	STOLTZFUS DAVID U STOLTZFUS PRISCILLA FISHER	0018	0010	53	129.381	\$488,000.00	CLT-PDR District	DWL 3292/88
11/2/2012 CE-07-13	0806016928	MEULENBERG DIRK - TRUSTEE & MEULENBERG BETHANY RAE - TRUSTEE	0018	0007	318	127.831	ĆE40 042 44	District	DV41 2207 222
11/15/2012 07-09-10	0809002677	HENDERSON CYNTHIA ROSE	0004	0023	10	58.473	\$510,842.44	MALPF Easement	DWL 3297-222
6/5/2013	0806004008	CRESHKOFF MARGARET-MICHELE	0017	10	316	35.144	\$132,074.35	Private	3422-160
9/9/2013	0806011101	CEBRON LLC	010A	7	111	483.260	\$1,440,000	CLT-PDR	DWL 3471/249
10/29/2013	0809001999	CECIL COUNTY MARYLAND	0012	1	2	3.990	\$111,000	County & Town Lands	DWL 3495/185
10/29/2013 COS	0804035119	PERSIMMON CREEK SERVICE CORPORATIO	0021	OS	884	1.069	\$0.00	Common Open Space	OPEN SPACE - 1.03 AC

10/20/2013	10007420400	LOUISE HOMEOWINEDS ASSOCIATION			- 22	45.642	<b>.</b>		ODEN CDA CE
10/29/2013 COS	0807138190	LOUISE HOMEOWNERS ASSOCIATION	0023	OS	22	15.613	\$0.00	' '	OPEN SPACE - 14.972
10/29/2013 COS	0805138281	CHARLESTOWN CROSSING LLC	031D	OS	139	0.133	\$0.00	Common Open Space	OPEN SPACE1326 A
10/29/2013 COS	0805138280	CHARLESTOWN CROSSING LLC	031D	OS	139	0.221	\$0.00	Common Open Space	OPEN SPACE235 AC
10/29/2013 COS	0805138276	CHARLESTOWN CROSSING LLC	031D	OS	139	0.759	\$0.00	Common Open Space	OPEN SPACE75 ACR
10/29/2013 COS	0805138324	COOL SPRINGS AT CHARLESTOWN HOMEOW	0301	OS	138	1.767	\$0.00	Common Open Space	OPEN SPACE - 1.767 A
10/29/2013 COS	0805138374	COOL SPRINGS AT CHARLESTOWN HOMEOWNERS ASSOC INC.	030F	OS	135	15.951	\$0.00	Common Open Space	OPEN SPACE - 15.955
10/29/2013 COS	0805138399	CHARLESTOWN CROSSING LLC	031D	OS	139	0.634	\$0.00	Common Open Space	OPEN SPACE .64 ACRES
10/29/2013 COS	0805138422	S OF HOLT FARM LANE THE RESERVE AT ELK RIVER	42	OS	8	0.770	\$0.00	·	OPEN SPACE7666 A
10/29/2013 COS	0805138425	RESERVE AT ELK RIVER HOMEOWNERS AS	0042	OS	8	0.116	\$0.00	<u> </u>	OPEN SPACE0884 A
10/29/2013 COS	0805138423	RESERVE AT ELK RIVER HOMEOWNERS AS	0042	OS	8	0.114	\$0.00	· · · · · · · · · · · · · · · · · · ·	OPEN SPACE1041 A
10/29/2013 COS	0805138426	RESERVE AT ELK RIVER HOMEOWNERS AS	0042	OS	8	0.010	\$0.00	Common Open Space	OPEN SPACE7666 A
10/29/2013 COS	0805138428	RESERVE AT ELK RIVER HOMEOWNERS AS	0042	OS	8	0.117	\$0.00	Common Open Space	OPEN SPACE1041 A
10/29/2013 COS	0805138429	RESERVE AT ELK RIVER HOMEOWNERS AS	0042	OS	8	0.220	\$0.00	Common Open Space	OPEN SPACE1605
10/29/2013 COS	0803090329	SOUTHEAST ELKTON ENTERPRISES INC	033B		2228	1.731	\$0.00	Common Open Space	1.736 ACRE
10/29/2013 COS	0801002090	PIRI JOSEPH JR & DONNA	062C		306	0.411	\$0.00	Common Open Space	.4308 ACRE
10/29/2013 COS	0801003690	SOUTH BOHEMIA ASSOCIATES LLC	0060		1	0.564	\$0.00	Common Open Space	.4653 ACRE
10/29/2013 COS	0801010999	HACKS POINT COMMUNITY ASSOCIATION	0052		91	0.104	\$0.00	Common Open Space	LOT 205115 ACRE
10/29/2013 COS	0801012908	WSCINC	0062		90	1.457	\$0.00	Common Open Space	5.281 ACRES - GLEN 1
10/29/2013 COS	0801012924	W S C INC	0062		93	1.842	\$0.00	Common Open Space	6.126 ACRES - GLEN 4
10/29/2013 COS	0801012932	W S C INC	0062		94	1.262	\$0.00	Common Open Space	4.589 ACRES - GLEN 8
10/29/2013 COS	0801012940	W S C INC	0062		95	1.712	\$0.00	Common Open Space	4.126 ACRES - GLEN 9
10/29/2013 COS	0801025996	WEST VIEW SHORES CIVIC ASSOC INC	0055		92	15.258	\$0.00	Common Open Space	24.25 ACRES
10/29/2013 COS	0801031686	WSCINC	0061		24	2.442	\$0.00	Common Open Space	17.3844 ACRES
10/29/2013 COS	0801031694	WSCINC	0062		107	1.407	\$0.00	Common Open Space	6.8191 ACRES
10/29/2013 COS	0801045199	WSCINC	0061		24	0.069	\$0.00	Common Open Space	LOT 107 - GLEN 6
10/29/2013 COS	0801045202	WSCINC	0061		24	0.084	\$0.00	Common Open Space	LOT 106 - GLEN 6
10/29/2013 COS	0801052039	BATTERY POINT FARMS MANAGEMENT COR	0052		434	3.226	\$0.00	Common Open Space	3.197 ACRES
10/29/2013 COS	0801052020	BATTERY POINT FARMS MANAGEMENT COR	0052		434	7.211	\$0.00	Common Open Space	7.215 ACRES
10/29/2013 COS	0801052217	MOUNT HARMON PROPERTY OWNERS ASSOC	0061		11	40.443	\$0.00	Common Open Space	40.604 ACRES
10/29/2013 COS	0801061615	BUDDS LANDING HOMEOWNERS ASSOCIATION INC	0068		3	4.936	\$0.00		12.046 ACRES
10/29/2013 COS	0801059718	BUDDS LANDING HOMEOWNERS ASSOCIATION INC	0068		3	48.194	\$0.00		50.529 ACRES
10/29/2013 COS	0801059890	SUNSET POINTE MAINTENANCE CORP	0055		268	9.854	\$0.00	<u> </u>	9.77 ACRES
10/29/2013 COS	0801060058	BUDDS LANDING HOMEOWNERS ASSOCIATION INC	0068		3	2.031	\$0.00	·	2.06 ACRES
10/29/2013 COS	0801060333	PEARCE CREEK HOMEOWNERS ASSOC P PATRICK MCCLARY	0056		115	5.269	\$0.00	Common Open Space	5.269 ACRES
10/29/2013 COS	0801061380	STRAWBERRY HILL HOMEOWNERS ASSOCIATION INC	0058		43	15.635	\$0.00	·	15.636 ACRES
10/29/2013 COS	0801061968	STRAWBERRY HILL HOMEOWNERS ASSOC	0058	<del></del>	43	19.431			15.888 ACRES
10/29/2013 COS	0801062581	SUNSET POINTE PRIVATE OPEN SPACE MAINTENANCE	0055		268	8.073	\$0.00	·	9.208 ACRES
10/29/2013 COS	0801063707	DUFFY CREEK CORPORATION	0056		115	8.623	\$0.00		8.627 ACRES
10/29/2013 COS	0801031678	W S C INC	0061	<del></del>	25	2.080	\$0.00	<u> </u>	2.2484 ACRES
10/29/2013 COS	0801065378	HAZELMOOR CIVIC ASSOCIATION INC	0060		502	1.630	\$0.00	· · ·	1.8365 ACRE
10/29/2013 COS	0801065467	CULLEN JANET EILEEN	0052		472	46.556	\$0.00	<u> </u>	1.2309 ACRE
10/29/2013 COS	0801066439	TOCKWOGH TERRACE OWNERS ASSOCIATION LTD	0060		505	0.712	\$0.00	Common Open Space	.6887 ACRE
10/29/2013 COS	0801068814	314 GROVE NECK ROAD LLC	0061		12	14.182	\$0.00	·	OPEN SPACE - 48.945A
10/29/2013 COS	0801068350	314 GROVE NECK ROAD LLC	0061	$\longrightarrow$	12	5.399	\$0.00		OPEN SPACE - 5.454 A
10/29/2013 COS	0801068369	314 GROVE NECK ROAD LLC	0061	$\longrightarrow$	12	2.854	\$0.00		OPEN SPACE - 5.679 A
10/29/2013 COS	0801068458	314 GROVE NECK ROAD LLC	0061	$\longrightarrow$	12	2.942	\$0.00		OPEN SPACE - 5.679 A  OPEN SPACE - 2.928 A
10/29/2013 COS	0801068539	314 GROVE NECK ROAD LLC	0061	$\longrightarrow$	12	1.338	\$0.00		OPEN SPACE - 5.401 A
10/29/2013 COS	0801068652	314 GROVE NECK ROAD LLC	0061	$\longrightarrow$	12	10.437	\$0.00		OPEN SPACE - 5.401 A  OPEN SPACE - 10.387A
10/29/2013 COS	0801068679	314 GROVE NECK ROAD LLC	0061	$\longrightarrow$	12	51.378	\$0.00	<u> </u>	OPEN SPACE - 10.387A  OPEN SPACE - 10.615A
10/29/2013 COS	0801068679	314 GROVE NECK ROAD LLC	0061	$\longrightarrow$	12	4.253	\$0.00	<u>'</u>	OPEN SPACE - 10.615A  OPEN SPACE - 4.852 A
10/29/2013 COS 10/29/2013 COS	0801069039	314 GROVE NECK ROAD LLC	0061	$\longrightarrow$		1.188	\$0.00		OPEN SPACE - 4.852 A OPEN SPACE - 1.337AC
				$\longrightarrow$	12			' '	
10/29/2013 COS	0801069403	314 GROVE NECK ROAD LLC	0061		12	2.350	\$0.00		OPEN SPACE - 2.853 A
10/29/2013 COS	0801069489	314 GROVE NECK ROAD LLC	0061	$\longrightarrow$	12	20.708	\$0.00		OPEN SPACE - 20.707A
10/29/2013 COS	0801069632	314 GROVE NECK ROAD LLC	0061	$\longrightarrow$	12	2.069	\$0.00		OPEN SPACE - 2.071 A
10/29/2013 COS	0801069640	314 GROVE NECK ROAD LLC	0061	<u> </u>	12	16.299	\$0.00		OPEN SPACE - 16.299A
10/29/2013 COS	0801069659	314 GROVE NECK ROAD LLC	0061		12	1.862	\$0.00	' '	OPEN SPACE - 1.219 A
10/29/2013 COS 10/29/2013 COS	0801067478 0801067486	PIRI JOSEPH JR & DONNA L PIRI JOSEPH JR & DONNA L	062C		306 306	0.476 1.828	\$0.00 \$0.00	Common Open Space Common Open Space	.476 ACRE 1.8283 ACRE

10/00/2012 005	0004050005	LUINDOUERT FARMS INC	10054	1 4	50.004	40.00	To o o	LODEN CDACE FO CTO
10/29/2013 COS	0801069926	WINDSWEPT FARMS INC	0051	1	59.324	\$0.00	Common Open Space	OPEN SPACE - 59.673
10/29/2013 COS	0802009854	HARBOUR VIEW CIVIC ASSOC INC	0042	258	4.534	\$0.00	Common Open Space	2.919 ACRES
10/29/2013 COS	0801070088	OLD TELEGRAPH RD LLC	0059	1	13.394	\$0.00	Common Open Space	OPEN SPACE - 28.476
10/29/2013 COS	0802008262	ELKSIDE COMMUNITY INC	0038	377	1.783	\$0.00	Common Open Space	4.682 ACRES
10/29/2013 COS	0802010577	HOLLYWOOD BCH PROP OWNERS ASSOC	0047	167	1.319	\$0.00	Common Open Space	1.59 ACRE
10/29/2013 COS	0802010585	HOLLYWOOD BCH PROP OWNERS ASSOC	0047	210	0.459	\$0.00	Common Open Space	.5786 ACRE
10/29/2013 COS	0802014866	KNOLLWOOD CIVIC ASSOCIATION INC	0038	169	0.314	\$0.00	Common Open Space	LOTS 9&10345 ACRE
10/29/2013 COS	0802015129	NORTH BLUFF CIVIC ASSOC INC	0046	163	0.198	\$0.00	Common Open Space	PT. LOT 151 ACRE
10/29/2013 COS	0802017156	ELKSIDE COMMUNITY INC	0038	9	9.828	\$0.00	Common Open Space	10.676 ACRES
10/29/2013 COS	0802025477	HARBOUR VIEW CIVIC ASSOCIATION INC	0042	202	0.451	\$0.00	Common Open Space	LOT 12A46 ACRE
10/29/2013 COS	0802024403	GREENBRIER HOMEOWNERS ASSOC INC	0047	302	86.479	\$0.00	Common Open Space	99.046 ACRES
10/29/2013 COS	0802025000	CRESWELL FOREST CIVIC ASSOCIATION INC	0046	188	1.668	\$0.00	Common Open Space	1.861 ACRE
10/29/2013 COS	0802036967	HUTTON RANDALL F & MARY E	0038	601	1.230	\$0.00	Common Open Space	1.2297 ACRE
10/29/2013 COS	0802036088	ELKHAVEN DEVELOPMENT CO	0043	209	0.401	\$0.00	Common Open Space	LOT 164175 ACRE
10/29/2013 COS	0802036886	BLANK JAMES C & BONNIE J & TOMLIN BRUCE W & EMMA M	0042	428	5.780	\$0.00	Common Open Space	5.9525 ACRES
10/29/2013 COS	0802041154	PELHAM MANOR HOMEOWNERS ASSOC INC	0038	623	14.599	\$0.00	Common Open Space	15.317 ACRES
10/29/2013 COS	0802041162	PELHAM MANOR HOMEOWNERS ASSOC INC	0038	623	5.678	\$0.00	Common Open Space	8.745 ACRES
10/29/2013 COS	0802037467	ST AUGUSTINE VILLAGE INC	0048	123	27.336	\$0.00	Common Open Space	28.692 ACRES
10/29/2013 COS	0802037807	LAKE FOREST EST HOMEOWNERS ASSOC	0054	40	27.584	\$0.00	Common Open Space	27.682 ACRES
10/29/2013 COS	0802038994	SUNNYBROOK II HOMEOWNERS ASSOCIATION INC	0038	601	19.162	\$0.00	Common Open Space	19.16 ACRES
10/29/2013 COS	0802037505	DISABATINO GUY A & ASSOCIATES	043B	455	0.376	\$0.00	Common Open Space	.3774 ACRE
10/29/2013 COS	0802040271	GRAHAM MARY F	0054	45	25.751	\$0.00	Common Open Space	29.3818 ACRES
10/29/2013 COS	0802040379	GRAHAM MARY F	0054	45	4.839	\$0.00	Common Open Space	4.8399 ACRES
10/29/2013 COS	0802040492	GRAHAM MARY F	0054	45	0.314	\$0.00	Common Open Space	.3155 ACRE
10/29/2013 COS	0802040948	PELHAM MANOR HOMEOWNERS ASSOC INC	0038	623	1.276	\$0.00	Common Open Space	1.276 ACRE
10/29/2013 COS	0802041294	SUNNYBROOK ESTATES HOMEOWNERS ASSOCIATION INC	0038	601	0.115	\$0.00	Common Open Space	.318 ACRE-OPEN SPACE
10/29/2013 COS	0802042762	IRWIN CHARLES C	0044	52	3.306	\$0.00	Common Open Space	3.4390 ACRES
10/29/2013 COS	0803000788	KENSINGTON COURTS COMMUNITY ASSOC	033D	2344	18.476	\$0.00	Common Open Space	18.47 ACRES
10/29/2013 COS	0803025039	AUTUMN WOOD RIDGE HOMEOWNERS ASSO	0026	51	3.156	\$0.00	Common Open Space	3.1561 ACRES
10/29/2013 COS	0803050947	ELK LANDING COMMUNITY ASSOC INC	033A	1775	3.227	\$0.00	Common Open Space	9.067 ACRES
10/29/2013 COS	0803055582	MAYOR AND COMMISSIONERS OF THE TOWN OF ELKTON	027H	2082	0.426	\$0.00	Common Open Space	.268 ACRE
10/29/2013 COS	0803072762	TOWN OF ELKTON	033B	2017	1.506	\$0.00	Common Open Space	1.513 ACRE
10/29/2013 COS	0803078728	WARNER WOODS HOMEOWNERS ASSOC INC	0019	632	4.605	\$0.00	Common Open Space	5.538 ACRES
10/29/2013 COS	0803083268	ACADEMY HILL COMMUNITY ASSOC INC	0020	819	11.889	\$0.00	Common Open Space	11.8927 ACRES
10/29/2013 COS	0803081990	MAYOR & COMMISSIONERS OF THE TOWN OF ELKTON	0271	2325	0.912	\$0.00	Common Open Space	.871 ACRE
10/29/2013 COS	0803084310	TOWN OF ELKTON	0271	2324	0.188	\$0.00	Common Open Space	LOT 2199 ACRE
10/29/2013 COS	0803084329	TOWN OF ELKTON	0271	2324	0.320	\$0.00	Common Open Space	LOT 33207 ACRE
10/29/2013 COS	0803083659	GRAYS HILL DEVELOPMENT CO INC	0271	2240	1.307	\$0.00	Common Open Space	7.9827 ACRES
10/29/2013 COS	0803090817	CHIPPENDALE HOMEOWNERS ASSOC INC	0020	822	7.511	\$0.00	Common Open Space	7.485 ACRES
10/29/2013 COS	0803033708	VILLAGE KNOLL MAINTENANCE CORP	0271	1039	0.421	\$0.00	Common Open Space	.471 ACRE
10/29/2013 COS	0803090329	SOUTHEAST ELKTON ENTERPRISES INC	033B	2228	1.731	\$0.00	Common Open Space	1.736 ACRE
10/29/2013 COS	0803090752	MAYOR AND COMMISSIONERS OF THE TOW	0271	2238	1.760	\$0.00	Common Open Space	1.76 ACRE
10/29/2013 COS	0803091465	DOUGLAS VILLAGE INC	027H	793	0.065	\$0.00	Common Open Space	.3 ACRE
10/29/2013 COS	0803091403	MAYOR & COMMISSIONERS OF THE TOWN OF ELKTON	027H	793	0.048	\$0.00	Common Open Space	.11 ACRE
10/29/2013 COS	0803092151	COLONIAL RIDGE HOMEOWNERS ASSOCIATION INC	0271	2229	6.933	\$0.00	Common Open Space	5.451 ACRES
10/29/2013 COS	0803092763	THE TOWN OF ELKTON	027H	782	1.649	\$0.00	Common Open Space	2.58 ACRES
10/29/2013 COS	0803093956	THE TOWN OF ELKTON  THE MAYOR & COMMISSIONERS OF THE TOWN OF ELKTON	033D	2345	0.585	\$0.00	Common Open Space	4.55 ACRES
10/29/2013 COS	0803093425	REMLE INC	033E	2345	0.362	\$0.00	Common Open Space	.378 ACRE
10/29/2013 COS	0803094936	THE MAYOR & COMMISSIONERS OF THE TOWN OF ELKTON	033E	2345	0.362	\$0.00	Common Open Space	2.69 ACRES
	0803098338	GRAYS HILL DEVELOPMENT COMPANY INC	0330	-	2.247		<u> </u>	
10/29/2013 COS				2411	+	\$0.00	Common Open Space	2.38 ACRES
10/29/2013 COS	0803096521	MAYOR & COMMISSIONERS OF ELKTON	033C	2320	4.433	\$0.00	Common Open Space	4.75 ACRES
10/29/2013 COS	0803019314	WEDGEWOOD HILLS HOMEOWNERS ASSOCIA	0020	49	17.731	\$0.00	Common Open Space	17.981 ACRES
10/29/2013 COS	0803099687	THE WASHINGTON WOODS HOMEOWNERS	0271	2238	0.891	\$0.00	Common Open Space	.888 ACRE
10/29/2013 COS	0803099814	PARADISE PINES INC	0026	630	0.953	\$0.00	Common Open Space	.95 ACRE -OPEN SPACE
10/29/2013 COS 10/29/2013 COS	0803100340 0803103161	PARADISE PINES INC	0026	630	2.011	\$0.00	Common Open Space	2.0114 ACRES
1 111/14/11/13/11/15	IOXO3103161	WEDGEMONT DEVELOPMENT CORPORATION	0021	891	30.846	\$0.00	Common Open Space	8.354 ACRES
						4		2.042.46056
10/29/2013 COS 10/29/2013 COS 10/29/2013 COS	0803103101 0803103307 0803102092	WEDGEMONT DEVELOPMENT CORPORATION RIVER POINT LANDING HOMEOWNERS ASSOCIATION OF CECIL CO MD	0021 032I	891 492	8.354 8.386	\$0.00 \$0.00	Common Open Space Common Open Space	3.942 ACRES 11.647 ACRES

40/00/0043	Janasaasaa	In a parties place in c	Loose	520	2.002	40.00		In an Appro
10/29/2013 COS	0803103609	PARADISE PINES INC	0026	630	2.983	\$0.00	Common Open Space	2.99 ACRES
10/29/2013 COS	0803102335	THE MEADOWS AT ELK CREEK HOMEOWNERS ASSOCIATION INC	027C	2422	0.789	\$0.00	Common Open Space	3.0673 ACRES
10/29/2013 COS	0803102793	TOWN OF ELKTON	0271	2229	0.053	\$0.00	Common Open Space	.057 ACRE
10/29/2013 COS	0803099970	PARADISE PINES INC	0026	630	0.813	\$0.00	Common Open Space	.82 ACRE
10/29/2013 COS	0803104265	GRAYS HILL DEVELOPMENT CO INC	0271	2411	1.405	\$0.00	Common Open Space	2.236 ACRES
10/29/2013 COS	0803104494	GRAYS HILL DEVELOPMENT CO INC	0271	2411	1.347	\$0.00	Common Open Space	2.777 ACRES
10/29/2013 COS	0803106845	THE WALNUT HILL HOMEOWNERS ASSOC	027D	2429	0.180	\$0.00	Common Open Space	.179 ACRE
10/29/2013 COS	0803106349	RIVER POINT LANDING HOMEOWNERS ASSOCIATION OF CECIL CO MD	0321	492	11.619	\$0.00	Common Open Space	8.368 ACRES
10/29/2013 COS	0803107442	LEEDS MANOR HOMEOWNERS ASSOC INC	0020	872	9.354	\$0.00	Common Open Space	9.5 ACRES
10/29/2013 COS	0803107582	LEEDS MANOR HOMEOWNERS ASSOC INC	0020	872	20.708	\$0.00	Common Open Space	20.496 ACRES
10/29/2013 COS	0803108139	RIVER POINT LANDING HOMEOWNERS ASSOCIATION OF CECIL CO MD	0321	492	0.312	\$0.00	Common Open Space	.31 ACRE
10/29/2013 COS	0803109402	AUTUMN WOOD RIDGE HOMEOWNERS ASSO	0026	51	0.918	\$0.00	Common Open Space	1.2546 ACRE
10/29/2013 COS	0803083462	FISHER DANIEL W	0020	821	4.111	\$0.00	Common Open Space	4.1227 ACRES
10/29/2013 COS	0803108694	ELKTON ASSOCIATES	033E	1064	0.189	\$0.00	Common Open Space	.138 ACRE
10/29/2013 COS	0803108708	SALVATION MISSION	033E	1065	0.357	\$0.00	Common Open Space	.36 ACRE
10/29/2013 COS	0803108716	NATIONAL CAPITAL REALTY	033E	1066	1.548	\$0.00	Common Open Space	.75 ACRE
10/29/2013 COS	0803108937	AUTUMN WOOD RIDGE HOMEOWNERS ASSO	0026	51	1.256	\$0.00	Common Open Space	1.2546 ACRE
10/29/2013 COS	0803105954	THE WASHINGTON WOODS HOMEOWNERS	0271	2238	1.655	\$0.00	Common Open Space	1.65 ACRE
10/29/2013 COS	0803109372	MAYOR & COMMISSIONERS OF THE TOWN OF ELKTON	033F	2444	5.477	\$0.00	Common Open Space	5.0422 ACRES
10/29/2013 COS	0803108635	THE MEADOWS AT ELK CREEK HOMEOWNERS ASSOCIATION INC	027C	2422	2.015	\$0.00	Common Open Space	2.0221 ACRES
10/29/2013 COS	0803109259	THE WALNUT HILL HOMEOWNERS ASSOC	027D	2435	0.740	\$0.00	Common Open Space	.745 ACRE
10/29/2013 COS	0803109577	THE TOWN OF ELKTON	0271	2229	0.396	\$0.00	Common Open Space	1.499 ACRE
10/29/2013 COS	0803110338	THE MEADOWS AT ELK CREEK HOMEOWNERS ASSOC INC	027C	2422	2.418	\$0.00	Common Open Space	2.8625 ACRES
10/29/2013 COS	0803120899	PINES AT CHERRY HILL HOMEOWNERS AS	0020	906	0.114	\$0.00	Common Open Space	OPEN SPACE11 ACRE
10/29/2013 COS	0803117111	AUTUMN WOOD RIDGE HOMEOWNERS ASSO	0026	165	1.155	\$0.00	Common Open Space	2.446 ACRES
10/29/2013 COS	0803112403	THE WALNUT HILL HOMEOWNERS ASSOC	027D	2435	17.136	\$0.00	Common Open Space	17.026 ACRES
10/29/2013 COS	0803112411	THE WALNUT HILL HOMEOWNERS ASSOC	027D	2435	0.408	\$0.00	Common Open Space	.41 ACRE
10/29/2013 COS	0803112675	THE MAYOR & COMMISSIONERS OF THE TOWN OF ELKTON	033D	2345	0.900	\$0.00	Common Open Space	1 ACRE
10/29/2013 COS	0803113116	THE MEADOWS AT ELK CREEK HOMEOWNERS ASSOCIATION INC	027C	2422	5.928	\$0.00	Common Open Space	5.9752 ACRES
10/29/2013 COS	0803113647	THE WALNUT HILL HOMEOWNERS ASSOC	027D	2447	0.572	\$0.00	Common Open Space	.5712 ACRE
10/29/2013 COS	0803114457	CHAPEL RUN MAINTENANCE CORPORATION	0271	2431	5.439	\$0.00	Common Open Space	10.82 ACRES
10/29/2013 COS	0803115402	THE MEADOWS AT ELK CREEK HOMEOWNERS ASSOCIATION INC	027C	2422	1.406	\$0.00	Common Open Space	.8982 ACRE
10/29/2013 COS	0803115410	THE MEADOWS AT ELK CREEK HOMEOWNERS ASSOCIATION INC	027C	2422	0.898	\$0.00	Common Open Space	1.4061 ACRE
10/29/2013 COS	0803115836	WALNUT HILL HOMEOWNERS ASSOCIATION	027D	2447	0.096	\$0.00	Common Open Space	.2741 ACRE
10/29/2013 COS	0803118371	PATRIOTS GLEN HOMEOWNERS ASSO	027E	2451	1.484	\$0.00	Common Open Space	1.486 ACRE - OPEN SP
10/29/2013 COS	0803121089	PINES AT CHERRY HILL HOMEOWNERS AS	0020	906	0.230	\$0.00	Common Open Space	OPEN SPACE25 ACRE
10/29/2013 COS	0803121097	MOLITOR ROAD JOINT VENTURE LP	0020	906	0.408	\$0.00	Common Open Space	OPEN SPACE73 ACRE
10/29/2013 COS	0803121143	PINES AT CHERRY HILL HOMEOWNERS AS	0020	906	6.994	\$0.00	Common Open Space	OPEN SPACE -3.51ACRE
10/29/2013 COS	0803123189	SLAGLE LLC	0020	316	4.935	\$0.00	Common Open Space	OPEN SPACE - 5.100 A
10/29/2013 COS	0803123324	LARSON'S LAND INVESTMENTS LLC	0021	136	0.622	\$0.00	Common Open Space	OPEN SPACE6180A
10/29/2013 COS	0803123421	BALDWIN STATION HOMEOWNERS ASSOCIA	0021	136	2.111	\$0.00	Common Open Space	OPEN SPACE - 2.1137
10/29/2013 COS	0803138121	LARSON'S LAND INVESTMENTS LLC	0013	103	10.458	\$0.00	Common Open Space	OPEN SPACE - 10.7042
10/29/2013 COS	0803121151	PINES AT CHERRY HILL HOMEOWNERS AS	0020	906	1.089	\$0.00	Common Open Space	OPEN SPACE -2.05ACRE
10/29/2013 COS	0803121131	MOLITOR ROAD JOINT VENTURE LP	0020	906	1.003	\$0.00	Common Open Space	OPEN SPACE -2.05ACKE  OPEN SPACE97 ACRE
10/29/2013 COS	0803121119	WALNUT HILL ROADS LLC	0020 027A	2467	0.280	\$0.00	Common Open Space	NEIGHBORHOOD PARK
10/29/2013 COS	0803121844	DELAWARE LAND ASSOCIATES LP	027A 027H	2185	0.280	\$0.00	Common Open Space	OPEN SPACE066 AC
10/29/2013 COS	0803121844	DELAWARE LAND ASSOCIATES LP	027H	2185	0.000	\$0.00	Common Open Space	OPEN SPACE000 AC
10/29/2013 COS		DELAWARE LAND ASSOCIATES LP  DELAWARE LAND ASSOCIATES LP					<u>'</u>	
	0803122220		027H	2185	0.030	\$0.00	Common Open Space	OPEN SPACE030 AC
10/29/2013 COS	0803122611	DELAWARE LAND ASSOCIATES LP	027H	2185	2.130	\$0.00	Common Open Space	OPEN SPACE - 2.129 A
10/29/2013 COS	0803122727	DELAWARE LAND ASSOCIATES LP	027H	2185	2.241	\$0.00	Common Open Space	OPEN SPACE - 2.242 A
10/29/2013 COS	0803122867	DELAWARE LAND ASSOCIATES LP	027H	2185	0.099	\$0.00	Common Open Space	OPENS SPACE098
10/29/2013 COS	0803122913	DELAWARE LAND ASSOCIATES LP	027H	2185	0.769	\$0.00	Common Open Space	OPEN SPACE769 AC
10/29/2013 COS	0803123510	BALDWIN STATION HOMEOWNERS ASSOCIA	0021	136	1.063	\$0.00	Common Open Space	OPEN SPACE B-1.2205A
10/29/2013 COS	0803123537	BALDWIN STATION HOMEOWNERS ASSOCIA	0021	136	0.075	\$0.00	Common Open Space	OPEN SPACE D0883 A
10/29/2013 COS	0803123855	WILLIS SLAGLES WILLIS LLC	0020	131	25.624	\$0.00	Common Open Space	OPEN SPACE - 25.624
	0804001206	FOXCATCHER AT FAIR HILL HOMEOWNERS ASSOCIATION INC	1 0006 1	61	41.753	\$0.00	Common Open Space	41.724 ACRES
10/29/2013 COS			0006				<u>'</u>	
10/29/2013 COS 10/29/2013 COS 10/29/2013 COS	0803124932 0803125947	TOWN OF ELKTON  SOUTH STREAM FIRST LLC	027I 033D	731 2405	9.829 7.061	\$0.00 \$0.00	Common Open Space Common Open Space	OPEN SPACE - 10.041 OPEN SPACE - 8.0997

	1		T T	1			T	
10/29/2013 COS	0803126307	CHESAPEAKE COVE HOMEOWNERS ASSOCIA	0321	106	24.761	\$0.00	Common Open Space	OPEN SPACE - 24.768
10/29/2013 COS	0804006828	ROSENBERGER CLINTON H & ROSENBERGER MARY L ETAL	0007	176	0.456	\$0.00	Common Open Space	R/O/W71 ACRE
10/29/2013 COS	0804006992	GLEN FARMS CIVIC ASSOC INC	0007	81	0.825	\$0.00	Common Open Space	LOT 884 ACRE
10/29/2013 COS	0804007026	GLEN FARMS CIVIC ASSOC INC	0014	205	0.887	\$0.00	Common Open Space	LOT 52 - 5.88 ACRES
10/29/2013 COS	0804016203	GRANDVIEW MAINTENANCE CORPORATION	0013	23	0.564	\$0.00	Common Open Space	.5626 ACRE
10/29/2013 COS	0804022688	GRAHAM WILLIAM M & SHARON L & GATES LEWIS E & JOANNE	0021	797	0.654	\$0.00	Common Open Space	.7 ACRE - R/O/W
10/29/2013 COS	0804018168	PETRONE LYNN & PITTMAN BARRY	0013	519	1.089	\$0.00	Common Open Space	1.09 ACRE
10/29/2013 COS	0804030001	FOXCATCHER AT FAIR HILL HOMEOWNERS ASSOCIATION INC	0006	61	7.419	\$0.00	Common Open Space	7.419 ACRES
10/29/2013 COS	0804033388	FOXCATCHER AT FAIR HILL HOMEOWNERS ASSOCIATION INC	0006	61	5.988	\$0.00	Common Open Space	5.989 ACRES
10/29/2013 COS	0804037383	FAIR HILL MEADOWS HOMEOWNERS ASSOCIATION INC	0013	712	9.984	\$0.00	Common Open Space	7.159 ACRES
10/29/2013 COS	0804033698	PONDS EDGE HOMEOWNERS ASSOC INC	0012	315	1.105	\$0.00	Common Open Space	1.5338 ACRE
10/29/2013 COS	0804035321	WEST CREEK VILLAGE PHASE III MAINT	0021	846	1.497	\$0.00	Common Open Space	1.4966 ACRE
10/29/2013 COS	0804037642	MARTA JOHN A	0007	286	2.997	\$0.00	Common Open Space	3.353 ACRES
10/29/2013 COS	0804037715	FAIR HILL MEADOWS HOMEOWNERS ASSOCIATION INC	0013	712	4.027	\$0.00	Common Open Space	6.873 ACRES
10/29/2013 COS	0804039181	PERSIMMON CREEK SERVICE CORP	0021	894	1.139	\$0.00	Common Open Space	.0549 ACRE
10/29/2013 COS	0804039203	FOXCATCHER AT FAIR HILL HOMEOWNERS ASSOCIATION INC	0006	61	6.002	\$0.00	Common Open Space	5.993 ACRES
10/29/2013 COS	0804040163	HUNTERS CROSSING HOMEOWNERS ASSOCI	0012	374	20.143	\$0.00	Common Open Space	20.228 ACRES
10/29/2013 COS	0804040562	OPEN SPACE MAINTENANCE ASSOC FOR THE CHESTERFIELD SUBDIV OF CECIL	0021	901	6.056	\$0.00	Common Open Space	7.295 ACRES
10/29/2013 COS	0804041208	PERSIMMON CREEK SERVICE CORP	0021	894	0.154	\$0.00	Common Open Space	.1546 ACRE
10/29/2013 COS	0804041275	PERSIMMON CREEK SERVICE CORP	0021	894	0.132	\$0.00	Common Open Space	.2092 ACRE
10/29/2013 COS	0804041372	PERSIMMON CREEK SERVICE CORP	0021	894	0.077	\$0.00	Common Open Space	.0771 ACRE
10/29/2013 COS	0804041380	PERSIMMON CREEK SERVICE CORP	0021	894	2.119	\$0.00	Common Open Space	.1319 ACRE
10/29/2013 COS	0804041399	PERSIMMON CREEK SERVICE CORP	0021	894	0.209	\$0.00	Common Open Space	2.1195 ACRES
10/29/2013 COS	0804041402	PERSIMMON CREEK SERVICE CORP	0021	894	0.132	\$0.00	Common Open Space	.1313 ACRE
10/29/2013 COS	0804042069	PERSIMMON CREEK SERVICE CORP	0021	894	0.213	\$0.00	Common Open Space	.2128 ACRE
10/29/2013 COS	0804042247	PERSIMMON CREEK SERVICE CORP	0021	894	0.835	\$0.00	Common Open Space	.0587 ACRE
10/29/2013 COS	0805020719	THE AUTUMN WOODS HOMEOWNERS ASSOCI	0036	144	19.975	\$0.00	Common Open Space	OPEN SPACE-40.0433 A
10/29/2013 COS	0805023386	ELK RANCH PARK ASSOCIATION INC	0042	207	0.195	\$0.00	Common Open Space	LOT 43128 ACRE
10/29/2013 COS	0805023394	ELKMORE IMPROV ASSOCIATION INC	0037	83	0.255	\$0.00	Common Open Space	LOT 9275 ACRE
10/29/2013 COS	0805118816	WHITAKER WOODS HOMEOWNERS ASSOC	0024	343	1.012	\$0.00	Common Open Space	.9909 ACRE
10/29/2013 COS	0805027756	GREENBANK CIVIC ASSOCIATION INC	0035	461	0.383	\$0.00	Common Open Space	LOT 30-PT. 2931 A
10/29/2013 COS	0805039037	DENNISON-MEADOW RUN HOMEOWNERS ASSOCIATION INC	0025	784	4.840	\$0.00	Common Open Space	6.2692 ACRES
10/29/2013 COS	0805039274	CANDLELIGHT RIDGE HOMEOWNERS ASSOC CATHERINE A JOHANNESEN	0024	357	5.745	\$0.00	Common Open Space	OPEN SPACE - 5.745 A
10/29/2013 COS	0805041775	OLD YORK ESTATES HOMEOWNERS ASSOCIATION INC	0036	651	18.009	\$0.00	Common Open Space	18.028 ACRES
10/29/2013 COS	0805045800	RACINE EUGENE F & NANCY	0019	270	0.823	\$0.00	Common Open Space	1.823 ACRE
10/29/2013 COS	0805060869	THE OSPREY COVE HOMEOWNERS ASSOCIATION INC	0046	48	1.065	\$0.00	Common Open Space	1.0653 ACRE
10/29/2013 COS	0805080193	TYLER ESTATES MAINTENANCE CORP	031C	1251	1.232	\$0.00	Common Open Space	1.232 ACRE
10/29/2013 COS	0805080533	CHARLESTOWN MANOR LLC	031G	729	5.524	\$0.00	Common Open Space	4.9 ACRES
10/29/2013 COS	0805082757	BEAVER TRAIL MAINTENANCE CORP	0036	556	2.227	\$0.00	Common Open Space	2.2387 ACRES
10/29/2013 COS	0805091861	ARUNDEL COMMUNITY ASSOCIATION INC	0037	570	2.000	\$0.00	Common Open Space	2 ACRES
10/29/2013 COS	0805093341	ALTAMONT PLACE HOMEOWNERS ASSOC	031C	1122	0.510	\$0.00	Common Open Space	.5096 ACRE
10/29/2013 COS	0805093570	MARINERS COVER HOMEOWNERS ASSOCIAT	0037	526	7.267	\$0.00	Common Open Space	6.9997 ACRES
10/29/2013 COS	0805094240	COLERIDGE HOMEOWNERS ASSOC INC	0042	429	18.827	\$0.00	Common Open Space	20.1992 ACRES
10/29/2013 COS	0805094402	COLERIDGE HOMEOWNERS ASSOC INC	0042	429	0.446	\$0.00	Common Open Space	.4953 ACRE
10/29/2013 COS	0805096766	MARINERS COVE HOMEOWNERS ASSOC	0037	585	1.720	\$0.00	Common Open Space	1.96 ACRE
10/29/2013 COS	0805091578	NORTH EAST ISLES HOMEOWNERS ASSOC	031E	1243	31.437	\$0.00	Common Open Space	33.68 ACRES
10/29/2013 COS	0805099943	VILLAGES OF ELK NECK COMMUNITY ASSOCIATION INC	0042	432	17.037	\$0.00	Common Open Space	17.075 ACRES
10/29/2013 COS	0805099951	VILLAGES OF ELK NECK COMMUNITY ASSOCIATION INC	0042	432	6.489	\$0.00	Common Open Space	6.489 ACRES
10/29/2013 COS	0805100674	WEED SUSAN & SCHNEIDER BRUCE	031A	1277	2.786	\$0.00	Common Open Space	2.53 ACRES
10/29/2013 COS	0805100074	ARUNDEL COMMUNITY ASSOCIATION INC	0037	570	16.628	\$0.00	Common Open Space	16.7803 ACRES
10/29/2013 COS	0805101522	JACKSON MILL FARMS HOMEOWNERS ASSOCIATION INC	0024	308	15.959	\$0.00	Common Open Space	16.772 ACRES
10/29/2013 COS	0805101322	VILLAGES OF ELK NECK HOMEOWNERS AS	0042	435	0.572	\$0.00	Common Open Space	.572 ACRE
10/29/2013 COS	0805103746	TIMBERBROOK HOMEOWNER'S ASSOC	025H	719	0.881	\$0.00	Common Open Space	.9745 ACRE
10/29/2013 COS	0805102421	DUCK HARBOUR INC C/O DUCK HARBOUR HOMEOWNERS ASSOC	031E	1234	0.348	\$0.00	Common Open Space	.935 ACRE
10/29/2013 COS	0805102421	TRINITY WOODS INC	031G	1234	2.141	\$0.00	Common Open Space	4.83 ACRES
10/29/2013 COS	0805104114	TRINITY WOODS INC	031G	1281	1.782	\$0.00	Common Open Space	4.09 ACRES
10/29/2013 COS	0805104114	MONTGOMERY OAKES MAINTENANCE ASSOC	0025	775	14.603	\$0.00	Common Open Space Common Open Space	14.989 ACRES
10/29/2013 COS		ARUNDEL COMMUNITY ASSOCIATION INC	0025	570		\$0.00	' '	
TO/ 52/ 50T2   CO2	0805106486	JANUNDEL COMINIUM IT ASSOCIATION INC	0037	5/0	0.299	ŞU.UU	Common Open Space	.3544 ACRE

10/20/2012 005	0005405055	DRADEIELD HOMEONINERS ASSOCIATION INC	10040	420	20.404	do 00	Io o o	200 275 4 6056
10/29/2013 COS	0805106966	BRADFIELD HOMEOWNERS ASSOCIATION INC	0042	438	39.181	\$0.00	Common Open Space	38.275 ACRES
10/29/2013 COS	0805108837	FINEBURG VILLAGE HOMEOWNERS ASSOC	0025	619	3.636	\$0.00	Common Open Space	3.705 ACRES
10/29/2013 COS	0805112575	WHITAKER WOODS HOMEOWNERS ASSOC	0024	343	1.995	\$0.00	Common Open Space	2.23 ACRES
10/29/2013 COS	0805109035	BEAVER LODGE HOMEOWNER'S ASSOC INC	0024	322	15.250	\$0.00	Common Open Space	16.053 ACRES
10/29/2013 COS	0805109302	BRADFIELD HOMEOWNERS ASSOCIATION INC	0042	438	3.931	\$0.00	Common Open Space	3.951 ACRES
10/29/2013 COS	0805109620	DENNISON-MEADOW RUN HOMEOWNERS ASSOCIATION INC	0025	784	6.072	\$0.00	Common Open Space	6.0581 ACRES
10/29/2013 COS	0805109639	DENNISON-MEADOW RUN HOMEOWNERS ASSOCIATION INC	0025	784	1.326	\$0.00	Common Open Space	.2415 ACRE
10/29/2013 COS	0805109647	DENNISON-MEADOW RUN HOMEOWNERS ASSOCIATION INC	0025	784	4.315	\$0.00	Common Open Space	4.3147 ACRES
10/29/2013 COS	0805109841	WOODCREST SHORES COMMUNITY ASSOC	0037	443	0.251	\$0.00	Common Open Space	.255 ACRE
10/29/2013 COS	0805109973	THE OSPREY COVE HOMEOWNERS ASSOCIATION INC	0046	48	15.463	\$0.00	Common Open Space	15.463 ACRES - O.S.
10/29/2013 COS	0805110130	ST JOHN'S VISTA MAINTENANCE ASSOC	0042	430	5.710	\$0.00	Common Open Space	5.7109 ACRES
10/29/2013 COS	0805110394	WEED SUSAN & SCHNEIDER BRUCE	031A	1277	2.939	\$0.00	Common Open Space	3.6343 ACRES
10/29/2013 COS	0805110718	WEED SUSAN & SCHNEIDER BRUCE	031A	1277	0.692	\$0.00	Common Open Space	1.3405 ACRE
10/29/2013 COS	0805110939	THE CHESAPEAKE CLUB CONDOMINIUM SECTION THREE	0031	1326	1.677	\$0.00	Common Open Space	.4997 ACRE
10/29/2013 COS	0805108314	TRINITY WOODS INC	031G	1281	4.530	\$0.00	Common Open Space	13.26 ACRES
10/29/2013 COS	0805111080	THE CHESAPEAKE CLUB CONDOMINIUM SECTION THREE	0031	1326	0.090	\$0.00	Common Open Space	.0902 ACRE
10/29/2013 COS	0805111153	DOORDAN B PATRICK JR & SUZAN F	0036	640	10.020	\$0.00	Common Open Space	9.989 ACRES
10/29/2013 COS	0805112516	WHITAKER WOODS HOMEOWNERS ASSOC	0024	343	0.617	\$0.00	Common Open Space	.616 ACRE
10/29/2013 COS	0805112370	DENNISON-MEADOW RUN HOMEOWNERS ASSOCIATION INC	0025	784	8.034	\$0.00	Common Open Space	8.7481 ACRES
10/29/2013 COS	0805112699	WHITAKER WOODS HOMEOWNERS ASSOCIATION INC	0024	343	0.296	\$0.00	Common Open Space	.298 ACRE
10/29/2013 COS	0805114861	MCCLATCHY JOHN B JR ETAL	0042	438	9.984	\$0.00	Common Open Space	33.633 ACRES
10/29/2013 COS	0805115663	FOREST KNOLL HOMEOWNERS ASSOCIATIO	0037	580	2.122	\$0.00	Common Open Space	2.118 ACRES -OPEN SP
10/29/2013 COS	0805116201	WHITAKER WOODS HOMEOWNERS ASSOCIATIO	0037	343	3.009	\$0.00	Common Open Space	3.009 ACRES
			0024	343	0.374	•		
10/29/2013 COS	0805116341	WHITAKER WOODS HOMEOWNERS ASSOC				\$0.00	Common Open Space	.3745 ACRE
10/29/2013 COS	0805116384	WHITAKER WOODS HOMEOWNERS ASSOC	0024	343	1.762	\$0.00	Common Open Space	1.763 ACRE
10/29/2013 COS	0805116988	WHITAKER WOODS HOMEOWNERS ASSOC	0024	343	8.736	\$0.00	Common Open Space	8.736 ACRES
10/29/2013 COS	0805111684	THE TIMBERBROOK HOMEOWNERS ASSOC	025H	786	2.470	\$0.00	Common Open Space	3.317 ACRES
10/29/2013 COS	0805112419	WHITAKER WOODS HOMEOWNERS ASSOC	0024	343	4.539	\$0.00	Common Open Space	6.161 ACRES
10/29/2013 COS	0805117577	WHITAKER WOODS HOMEOWNERS ASSOC	0024	343	2.871	\$0.00	Common Open Space	2.871 ACRES
10/29/2013 COS	0805117968	MCCLATCHY JOHN B JR ETAL	0042	438	3.542	\$0.00	Common Open Space	3.541 ACRES
10/29/2013 COS	0805117976	MCCLATCHY JOHN B JR ETAL	0042	438	2.716	\$0.00	Common Open Space	3.739 ACRES
10/29/2013 COS	0805119081	WHITAKER WOODS HOMEOWNERS ASSOC	0024	343	1.245	\$0.00	Common Open Space	1.254 ACRE
10/29/2013 COS	0805025125	WHITAKER WOODS HOMEOWNERS ASSOC	0024	343	16.677	\$0.00	Common Open Space	16.745 ACRES
10/29/2013 COS	0805119529	BETHEL SPRINGS HOMEOWNER'S ASSOC C/O BRIAN HANDY	0025	794	12.052	\$0.00	Common Open Space	12.781 ACRES
10/29/2013 COS	0805119626	BETHEL SPRINGS HOMEOWNER'S ASSOC C/O BRIAN HANDY	0025	794	0.308	\$0.00	Common Open Space	.309 ACRE
10/29/2013 COS	0805120144	WEED SUSAN & SCHNEIDER BRUCE	031A	1277	0.258	\$0.00	Common Open Space	1.6321 ACRE
10/29/2013 COS	0805120721	VILLAGES OF ELK NECK HOMEOWNERS AS	0042	435	3.679	\$0.00	Common Open Space	3.659 ACRES
10/29/2013 COS	0805124794	VILLAGES OF ELK NECK HOMEOWNERS AS	0042	435	2.270	\$0.00	Common Open Space	2.294 ACRES
10/29/2013 COS	0805120489	VILLAGES OF ELK NECK HOMEOWNERS AS	0042	435	0.072	\$0.00	Common Open Space	.072 ACRE
10/29/2013 COS	0805121000	COURTS OF MALLORY HOMEOWNERS ASSOC	031C	1341	2.898	\$0.00	Common Open Space	5.49 ACRES
10/29/2013 COS	0805121558	THE TIMBERBROOK HOMEOWNERS ASSOC	025H	719	17.605	\$0.00	Common Open Space	18.301 ACRES
10/29/2013 COS	0805121736	THE TIMBERBROOK HOMEOWNERS ASSOC	025H	719	0.295	\$0.00	Common Open Space	LOT 3623345 ACRE
10/29/2013 COS	0805123232	FOREST KNOLL HOMEOWNERS ASSOCIATIO	0037	580	7.461	\$0.00	Common Open Space	7.474 ACRES
10/29/2013 COS	0805123453	THE CHESAPEAKE CLUB CONDOMINIUM SECTION TWO	0031	1326	0.609	\$0.00	Common Open Space	.6314 ACRE
10/29/2013 COS	0805123666	GREENHAVEN POINT CIVIC ASSOC INC	0042	356	0.617	\$0.00	Common Open Space	LOT 1757 ACRE
10/29/2013 COS	0805124263	OLDFIELD AT RAVENS GLEN HOMEOWNERS	0037	613	21.516	\$0.00	Common Open Space	21.384 ACRES
10/29/2013 COS	0805124611	VILLAGES OF ELK NECK HOMEOWNERS AS	0042	435	13.914	\$0.00	Common Open Space	13.922 ACRES
10/29/2013 COS	0805127319	WEED SUSAN & SCHNEIDER BRUCE	031A	1277	3.399	\$0.00	Common Open Space	2.3259 ACRES
10/29/2013 COS	0805122708	SCOTT GARDENS HOMEOWNERS ASSOCIATION INC	0301	454	0.934	\$0.00	Common Open Space	.934 ACRE
10/29/2013 COS	0805123682	THE PRESERVE AT TRINITY WOODS HOMEOWNERS ASSOCIATION INC	031G	1281	0.837	\$0.00	Common Open Space	7.34 ACRES
10/29/2013 COS	0805123860	THE PRESERVE AT TRINITY WOODS HOMEOWNERS ASSOCIATION INC	031G	1281	0.722	\$0.00	Common Open Space	.85 ACRE
10/29/2013 COS	0805125111	NORTH CREEK RUN LLC C/O CONIFER REALTY LLC	031A	1348	6.400	\$0.00	Common Open Space	OPEN SPACE - 6.277 A
10/29/2013 COS	0805127947	COURTS OF MALLORY HOMEOWNERS ASSOC	031C	1341	4.508	\$0.00	Common Open Space	4.94 ACRES
10/29/2013 COS	0805128390	CANDLELIGHT RIDGE HOMEOWNERS ASSOC CATHERINE A JOHANNESEN	0024	357	0.302	\$0.00	Common Open Space	OPEN SPACE46 ACRE
10/29/2013 COS	0805128587	CANDLELIGHT RIDGE HOMEOWNERS ASSOC CATHERINE A JOHANNESEN	0024	357	2.014	\$0.00	Common Open Space	OPEN SPACE - 2.014 A
10/29/2013 COS	0805128722	CANDLELIGHT RIDGE HOMEOWNERS ASSOC CATHERINE A JOHANNESEN	0024	357	0.495	\$0.00	Common Open Space	OPEN SPACE - 2.014 A  OPEN SPACE495 ACRE
10/29/2013 COS	0805128720	CANDLELIGHT RIDGE HOMEOWNERS ASSOC CATHERINE A JOHANNESEN	0024	357	0.493	\$0.00	Common Open Space	OPEN SPACE495 ACRE
10/29/2013 COS 10/29/2013 COS	0805128749	RESERVE AT ELK RIVER HOMEOWNERS AS	0024	8		\$0.00	<u>'</u>	
TO/ 52/ 5012 JCO2	0003179/43	INFORMATION OF THE UNIVERSITY OF THE UNIVERS OF THE UNIVERSITY OF	0042	٥	9.045	ŞU.UU	Common Open Space	OPEN SPACE -9.075 AC

			1 1					1
10/29/2013 COS	0805128854	RESERVE AT ELK RIVER HOMEOWNERS AS	0042	8	0.801	\$0.00	Common Open Space	OPEN SPACE870 AC
10/29/2013 COS	0805128900	RESERVE AT ELK RIVER HOMEOWNERS AS	0042	8	16.642	\$0.00	Common Open Space	OPEN SPACE - 16.642
10/29/2013 COS	0805129192	RESERVE AT ELK RIVER HOMEOWNERS AS	0042	8	1.854	\$0.00	Common Open Space	OPEN SPACE - 1.854 A
10/29/2013 COS	0805129222	RESERVE AT ELK RIVER HOMEOWNERS AS	0042	8	16.230	\$0.00	Common Open Space	OPEN SPACE - 15.700
10/29/2013 COS	0805129281	RESERVE AT ELK RIVER HOMEOWNERS AS	0042	8	7.878	\$0.00	Common Open Space	OPEN SPACE - 7.821 A
10/29/2013 COS	0805129311	RESERVE AT ELK RIVER HOMEOWNERS AS	0042	8	13.058	\$0.00	Common Open Space	OPEN SPACE - 12.924
10/29/2013 COS	0805129400	RESERVE AT ELK RIVER HOMEOWNERS AS	0042	8	23.514	\$0.00	Common Open Space	OPEN SPACE - 23.866
10/29/2013 COS	0805129508	RESERVE AT ELK RIVER HOMEOWNERS AS	0042	8	1.375	\$0.00	Common Open Space	OPEN SPACE - 1.366 A
10/29/2013 COS	0805129818	BETHEL SPRINGS-TARKKA HOMEOWNERS ASSOCIATION INC	0025	794	17.418	\$0.00	Common Open Space	OPEN SPACE-17.736 AC
10/29/2013 COS	0805131103	BETHEL SPRINGS - TARKKA HOMEOWNERS	0025	794	0.275	\$0.00	Common Open Space	OPEN SPACE2745 A
10/29/2013 COS	0805132916	BLEVINS DONALD R & DORIS E	0025	808	1.689	\$0.00	Common Open Space	OPEN SPACE - 1.738 A
10/29/2013 COS	0805133270	RHODES MOUNTAIN ESTATES HOMEOWNERS	0036	153	54.722	\$0.00	Common Open Space	OPEN SPACE - 64.788
10/29/2013 COS	0805133378	BEDROCK HOMEOWNERS ASSOCIATION INC	0025	795	24.683	\$0.00	Common Open Space	OPEN SPACE - 25.513A
10/29/2013 COS	0805133718	BEDROCK HOMEOWNERS ASSOCIATION INC	0025	795	1.291	\$0.00	Common Open Space	OPEN SPACE-1.292 AC
10/29/2013 COS	0805133769	CHESAPEAKE ISLE CIVIC ASSOCIATION INC	0050	11	6.017	\$0.00	Common Open Space	RECREATION AREA-5.91
10/29/2013 COS	0805128366	COURTS OF MALLORY HOMEOWNERS ASSOC	031C	1341	3.150	\$0.00	Common Open Space	3.284 ACRES
10/29/2013 COS	0805132444	WORF LLC	031C	1355	0.299	\$0.00	Common Open Space	OPEN SPACE299 AC
10/29/2013 COS	0805132584	WORF LLC	031C	1355	0.309	\$0.00	Common Open Space	OPEN SPACE565 AC
10/29/2013 COS	0805132800	WORF LLC	031C	1355	1.777	\$0.00	Common Open Space	OPEN SPACE - 1.756 A
10/29/2013 COS	0805133963	COOL SPRINGS AT CHARLESTOWN HOMEOWNERS ASSOCIATION INC	0301	138	0.666	\$0.00	Common Open Space	OPEN SPACE666 AC
10/29/2013 COS	0805134544	WORF LLC	031C	1355	0.065	\$0.00	Common Open Space	OPEN SPACE065 AC
10/29/2013 COS	0805134609	WORF LLC	031C	1355	0.934	\$0.00	Common Open Space	OPEN SPACE935 AC
10/29/2013 COS	0805134870	WORF LLC	031C	1355	0.099	\$0.00	Common Open Space	OPEN SPACE099 AC
10/29/2013 COS	0805134943	WORF LLC	031C	1355	1.260	\$0.00	Common Open Space	OPEN SPACE - 1.262 A
10/29/2013 COS	0805135206	WORF LLC	031C	1355	0.074	\$0.00	Common Open Space	OPEN SPACE074 AC
10/29/2013 COS	0805135257	WORF LLC	031C	1355	0.583	\$0.00	Common Open Space	OPEN SPACE584 AC
10/29/2013 COS	0805135338	WORF LLC	031C	1355	1.498	\$0.00	Common Open Space	OPEN SAPCE - 1.499 A
10/29/2013 COS	0806006264	BRYAN'S GRACE HOMEOWNERS ASSOCIATION INC	010C	104	3.164	\$0.00	Common Open Space	3.933 ACRES
10/29/2013 COS	0806013406	MOUNT ROCKY LOT OWNERS ASSOCIATION INC	0010	108	16.563	\$0.00	Common Open Space	16.619 ACRES
10/29/2013 COS	0806030270	MONTGOMERYS STATION HOMEOWNERS ASSOCIATION INC	0010	776	8.685	\$0.00	Common Open Space	8.685 ACRES
10/29/2013 COS	0806033911	ORCHARD KNOLL INC	10	647	2.339	\$0.00	Common Open Space	2.338 ACRES
10/29/2013 COS	0806039707	WINCHESTER VILLAGE BASIN CORP	0017	552	0.609	\$0.00	Common Open Space	.429 ACRE
10/29/2013 COS	0806043313	NOTTINGHAM FIELDS HOMEOWNERS' ASSOCIATION INC	003H	195	5.117	\$0.00	Common Open Space	5.118 ACRES
10/29/2013 COS	0806043496	NOTTINGHAM FIELDS HOMEOWNERS' ASSOCIATION INC	003H	195	2.711	\$0.00	Common Open Space	2.711 ACRES
10/29/2013 COS	0806043755	MACE WILLARD E & ANNE T	0009	671	28.886	\$0.00	Common Open Space	29.2609 ACRES
10/29/2013 COS	0806039391	MONTGOMERY BROTHERS INC	0017	578	10.025	\$0.00	Common Open Space	10.005 ACRES
10/29/2013 COS	0806042902	SUMMER HILL PARTNERS INC	010B	417	6.224	\$0.00	Common Open Space	6.223 ACRES
10/29/2013 COS	0806045022	NOTTINGHAM FIELDS HOMEOWNERS' ASSOCIATION INC.	003H	195	8.172	\$0.00	Common Open Space	8.265 ACRES
10/29/2013 COS	0806045782	MONTGOMERY'S INDEPENDENCE HOMEOWNERS ASSOC INC	0017	599	9.402	\$0.00	Common Open Space	19.448 ACRES
10/29/2013 COS	0806046355	MAPLE HEIGHTS PARTNERSHIP	0010	776	1.320	\$0.00	Common Open Space	1.32 ACRE
10/29/2013 COS	0806046959	MAPLE HEIGHTS PARTNERSHIP	0010	776	0.073	\$0.00	Common Open Space	.0732 ACRE
10/29/2013 COS	0806047211	TALBOTS HAVEN HOMEOWNERS ASSOCIATION OF CECIL COUNTY INC	0023	685	13.764	\$0.00	Common Open Space	19.16 ACRES
10/29/2013 COS	0806048528	GREAT OAK HOMEOWNERS ASSOCIATION I	0010	791	5.583	\$0.00	Common Open Space	5.582 ACRES
10/29/2013 COS	0806047475	WELLINGBOROUGH ESTATES HOMEOWNERS ASSOCIATION INC	0004	203	14.279	\$0.00	Common Open Space	14.011 ACRES
10/29/2013 COS	0806047473	WELLINGBOROUGH ESTATES HOMEOWNERS ASSOCIATION INC	0004	203	8.125	\$0.00	Common Open Space	8.182 ACRES
10/29/2013 COS	0806053106	MURPHYS RUN HOMEOWNERS ASSOCIATION INC	0016	9	57.823	\$0.00	Common Open Space	OPEN SPACE - 63.889
10/29/2013 COS	0806048889	GREAT OAK HOMEOWNERS ASSOCIATION I	0010	791	1.663	\$0.00	Common Open Space	1.653 ACRE
10/29/2013 COS	0806049117	WELLINGBOROUGH ESTATES HOMEOWNERS ASSOCIATION INC	0004	203	0.800	\$0.00	Common Open Space	.8 ACRE
10/29/2013 COS	0806049117	THOMASVILLE HOMEOWNERS ASSOCIATION INC	0017	602	15.838	\$0.00	Common Open Space	15.598 ACRES
10/29/2013 COS	0806050166	THOMASVILLE HOMEOWNERS ASSOCIATION INC	0017	602	0.776	\$0.00	Common Open Space	.78 ACRE
10/29/2013 COS	0806045235	NOTTINGHAM FIELDS HOMEOWNERS' ASSOCIATION INC	0017 003H	195	12.707	\$0.00	Common Open Space	12.715 ACRES
10/29/2013 COS	0807002955	LARKIN'S DESIRE HOMEOWNERS ASSOCIATION INC	0016	512	0.733	\$0.00	Common Open Space	.733 ACRE
10/29/2013 COS	0806050697	RISING HILLS HOMEOWNERS ASSOCINC	010E	203	0.733	\$0.00	Common Open Space	.516 ACRE
10/29/2013 COS	0806050883	RISING HILLS HOMEOWNERS ASSOCING  RISING HILLS HOMEOWNERS ASSOCING	010E	203	0.330	\$0.00	Common Open Space	.329 ACRE
10/29/2013 COS	0806050891	RISING HILLS HOMEOWNERS ASSOCING  RISING HILLS HOMEOWNERS ASSOCING	010E	203	4.154	\$0.00	Common Open Space	4.141 ACRES
10/29/2013 COS	0806053491	RISING HILLS HOMEOWNERS ASSOCING	010E	203	0.244	\$0.00	Common Open Space	OPEN SPACE244 AC
10/29/2013 COS	0806051626	MAPLE HEIGHTS HOMEOWNERS ASSOC INC	010C	745	3.828	\$0.00	Common Open Space	3.831 ACRES
	0807057946	NEWPORT LANDING HOMEOWNERS ASSOCIA	028C	404		\$0.00		OPEN SPACE - 1.056 A
10/29/2013 COS	000/03/940	INF MALOUT FRINDING UDINEON NEWS WOODEN	UZOL	404	1.064	ŞU.UU	Common Open Space	OF LIN SPACE - 1.030 A

10/20/2012 COS	0807017685	DICHMOND HILLS ADDITION HOMEOWNERS ACCOCIATION	10240	740	0.406	¢0.00	Common Onon Space	.422 ACRE
10/29/2013 COS	0807033796	RICHMOND HILLS ADDITION HOMEOWNERS ASSOCIATION	034B 034C	820	1.460	\$0.00 \$0.00	Common Open Space	1.486 ACRE
10/29/2013 COS		RIVER VIEW HILLS HOMEOWNER'S ASSOCIATION INC	034E		0.069	\$0.00	Common Open Space	
10/29/2013 COS	0807027885	THE PERRYVILLE OLDE TOWNE HOMEOWNERS ASSOCIATION INC		855		·	Common Open Space	.069 ACRE
10/29/2013 COS 10/29/2013 COS	0807034822 0807037422	HONEYSUCKLE HOLLOW HOMEOWNERS ASSOCIATION INC  GRANITE KNOLL FARMS HOMEOWNERS ASSOCIATION INC	023D 0022	609 208	3.111 6.392	\$0.00 \$0.00	Common Open Space	3.113 AOPEN SPACE 6.3806 ACRES
10/29/2013 COS	0807037740	CHESAPEAKE LANDING HOMEOWNERS ASSOCIATION INC	0022 034C		1.170	\$0.00	Common Open Space	
			034C	822 822	0.633	\$0.00	Common Open Space	.903 ACRE
10/29/2013 COS 10/29/2013 COS	0807045514 0807040121	PERRYVILLE ASSOCIATES INC	034C		0.633	\$0.00	Common Open Space	.655 ACRE .6613 ACRE
10/29/2013 COS	0807044984	BENTLEY SWM MAINTENANCE CORP	0022	213 666	15.540	\$0.00	Common Open Space	15.5302 ACRES
-, -,		PORTER CONSTRUCTION COMPANY INC	034B	510	1.277	\$0.00	Common Open Space	1.451 ACRE
10/29/2013 COS	0807039719	KIMBERLY WOODS HOMEOWNERS ASSOC					Common Open Space	
10/29/2013 COS 10/29/2013 COS	0807039905 0807041284	CHESAPEAKE LANDING HOMEOWNERS ASSOCIATION INC	034C 028C	822	0.291 0.874	\$0.00 \$0.00	Common Open Space	.173 ACRE
	0807037988	CONRAD/DOMMEL LLC	034C	394 822	0.874	\$0.00	Common Open Space	OPEN SPACE -1.239 A 1.552 ACRE
10/29/2013 COS		CHESAPEAKE LANDING HOMEOWNERS ASSOCIATION INC	034C		0.347	\$0.00	Common Open Space	.296 ACRE-OPEN SPACE
10/29/2013 COS	0807043805	PERRYVILLE ASSOCIATES INC		822	ł	·	Common Open Space	
10/29/2013 COS	0807043961	TOWN OF PERRYVILLE	034E	834	0.700	\$0.00	Common Open Space	LOT 1372 ACRE
10/29/2013 COS	0807051891	THE PERRYVILLE OLDE TOWNE HOMEOWNERS ASSOCIATION INC	034E	855	0.011	\$0.00	Common Open Space	.011 ACRE
10/29/2013 COS	0807046014	THE HOMEOWNERS' ASSOCIATION OF ROCK RUN ESTATES INC	0022	221	3.946	\$0.00	Common Open Space	10.6098 ACRES
10/29/2013 COS	0807048513	KILBY JOHN H JR & NANCY H	0016	251	5.379	\$0.00	Common Open Space	5.406 ACRES
10/29/2013 COS	0807043694	PERRYVILLE ASSOCIATES INC	034C	822	0.551	\$0.00	Common Open Space	.614 ACRE-OPEN SPACE
10/29/2013 COS	0807046901	BEACON POINT HOMEOWNERS ASSOCIATION INC	029H	713	0.182	\$0.00	Common Open Space	.1822 ACRE - O.S.
10/29/2013 COS	0807046960	BEACON POINT HOMEOWNERS ASSOCIATION INC	029H	713	1.681	\$0.00	Common Open Space	1.681 ACRE - O.S.
10/29/2013 COS	0807047088	BEACON POINT HOMEOWNERS ASSOCIATION INC	029H	713	0.618	\$0.00	Common Open Space	.618 ACRE - O.S.
10/29/2013 COS	0807050313	BEACON POINT HOMEOWNERS ASSOCIATION INC	029H	713	22.046	\$0.00	Common Open Space	40.821 ACRES
10/29/2013 COS	0807048823	RIVER VIEW HILLS HOMEOWNERS ASSOC	034C	820	0.359	\$0.00	Common Open Space	.3445 ACRE
10/29/2013 COS	0807052006	MERRIMAN CAROLYN P -ESTATE & MERRIMAN CAROLYN DIANE	023D	695	5.832	\$0.00	Common Open Space	5.832 ACRES
10/29/2013 COS	0807052022	MERLYN PARK HOMEOWNERS ASSOCIATION	023D	695	1.977	\$0.00	Common Open Space	1.971 ACRES
10/29/2013 COS	0807052723	SUSQUEHANNA HOMEOWNERS' ASSOCIATION INC	0022	239	14.694	\$0.00	Common Open Space	14.693 ACRES
10/29/2013 COS	0807052804	SUSQUEHANNA HOMEOWNERS' ASSOCIATION INC	0022	239	1.210	\$0.00	Common Open Space	1.21 ACRE
10/29/2013 COS	0807053193	MONTGOMERY'S FRIENDSHIP HOMEOWNERS ASSOCIATION INC	0016	546	14.748	\$0.00	Common Open Space	14.313 AOPEN SPACE
10/29/2013 COS	0807053274	SPRING KNOLL COMMUNITY ASSOC INC	0016	15	0.332	\$0.00	Common Open Space	.994 ACRE
10/29/2013 COS	0807053800	MONTGOMERY'S FRIENDSHIP HOMEOWNERS ASSOCIATION INC	0016	546	6.005	\$0.00	Common Open Space	6.004 ACRES
10/29/2013 COS	0807053975	ROCK RUN ESTATES SECTION 3 4 & 5 HOMEOWNERS' ASSOCIATION INC	0022	221	6.522	\$0.00	Common Open Space	10.61 ACRES
10/29/2013 COS	0807054378	ROCK RUN ESTATES SECTION 3 4 & 5 HOMEOWNERS' ASSOCIATION INC	0022	221	7.785	\$0.00	Common Open Space	8.411 ACRES
10/29/2013 COS	0807054629	SUSQUEHANNA HOMEOWNERS' ASSOCIATION INC	0022	239	36.826	\$0.00	Common Open Space	31.237 ACRES
10/29/2013 COS	0807054858	SUSQUEHANNA HOMEOWNERS' ASSOCIATION INC	0022	239	5.996	\$0.00	Common Open Space	5.998 ACRES
10/29/2013 COS	0807055420	SUSQUEHANNA RIVER VIEW HOMEOWNERS	0022	10	29.982	\$0.00	Common Open Space	34.359 ACRES
10/29/2013 COS	0807056028 0807051506	HOPEWELL RIDGE HOMEOWNERS ASSOC	0023	622	13.503	\$0.00	Common Open Space	13.627 ACRES
10/29/2013 COS	***************************************	THE PERRYVILLE OLDE TOWNE HOMEOWNERS ASSOCIATION INC	034E	855	0.130	\$0.00	Common Open Space	.091 ACRE
10/29/2013 COS	0807051557	THE PERRYVILLE OLDE TOWNE HOMEOWNERS ASSOCIATION INC	034E	855	0.185	\$0.00	Common Open Space	.172 ACRE
10/29/2013 COS	0807051662	THE PERRYVILLE OLDE TOWNE HOMEOWNERS ASSOCIATION INC	034E	855	0.543	\$0.00	Common Open Space	.504 ACRE
10/29/2013 COS	0807051727	THE PERRYVILLE OLDE TOWNE HOMEOWNERS ASSOCIATION INC	034E	855	1.892	\$0.00	Common Open Space	1.866 ACRE
10/29/2013 COS	0807056176	FRENCHTOWN CROSSING HOMEOWNERS ASSOCIATION INC	034B	527	0.548	\$0.00	Common Open Space	OPEN SPACE5807AC
10/29/2013 COS	0807056222	FRENCHTOWN CROSSING HOMEOWNERS ASSOCIATION INC	034B	527	0.664	\$0.00	Common Open Space	OPEN SPACE6759AC
10/29/2013 COS	0807056044	THE BOARD OF COUNTY COMMISSIONERS	034B	622	0.192	\$0.00	Common Open Space	PARCEL 10191
10/29/2013 COS	0807056052	GOLDBERG PERRYVILLE LLC	034B	622	7.058	\$0.00	Common Open Space	PARCEL 1 - 7.057 AC
10/29/2013 COS	0807056168	FRENCHTOWN CROSSING HOMEOWNERS ASSOCIATION INC	034B	527	0.522	\$0.00	Common Open Space	OPEN SPACE5224AC
10/29/2013 COS	0807056494	FRENCHTOWN CROSSING HOMEOWNERS ASSOCIATION INC	034B	527	0.677	\$0.00	Common Open Space	OPEN SPACE8302AC
10/29/2013 COS	0807056672	FRENCHTOWN CROSSING HOMEOWNERS ASSOCIATION INC	034B	527	0.384	\$0.00	Common Open Space	OPEN SPACE6641 A
10/29/2013 COS	0807056796	FRENCHTOWN CROSSING HOMEOWNERS ASSOCIATION INC	034B	527	0.581	\$0.00	Common Open Space	OPEN SPACE - 1.5058
10/29/2013 COS	0807056915	FRENCHTOWN CROSSING HOMEOWNERS ASSOCIATION INC	034B	527	1.524	\$0.00	Common Open Space	OPENS SPACE - 1.6058
10/29/2013 COS	0807057008	THE WOODS AT SPRING HOUSE STATION HOMEOWNERS ASSOCING	0016	552	0.628	\$0.00	Common Open Space	OPEN SPACE627 AC
10/29/2013 COS	0807057059	THE WOODS AT SPRING HOUSE STATION HOMEOWNERS ASSOCING	0016	552	14.501	\$0.00	Common Open Space	OPEN SPACE - 14.50 A
10/29/2013 COS	0807057121	THE WOODS AT SPRING HOUSE STATION HOMEOWNERS ASSOCING	0016	552	2.987	\$0.00	Common Open Space	OPEN SPACE - 2.988 A
10/29/2013 COS	0807057172	THE WOODS AT SPRING HOUSE STATION HOMEOWNERS ASSOCING	0016	552	0.107	\$0.00	Common Open Space	OPEN SPACE107 AC
40/20/2042		FRENCHTOWN CROSSING HOMEOWNERS ASSOCIATION INC	034B	527	3.199	\$0.00	Common Open Space	OPEN SPACE - 3.3683A
10/29/2013 COS	0807056974				c	4		CENT COLUMNON, EL EL EL EL EL
10/29/2013 COS	0807058012	PERRYVILLE MEDICAL CENTER I LLC	0291	728	6.801	\$0.00	Common Open Space	GEN COMMON ELEMENT
					6.801 23.594 0.492	\$0.00 \$0.00 \$0.00	Common Open Space Common Open Space Common Open Space	GEN COMMON ELEMENT 49 ACRES LOT 615046 ACRE

40/00/0043	10000043046	To GTOD ADOLLANGS COMMANDATIVA SCOCIATION	Laccal	T 550	0.406	40.00	To 0 0	1.074 5222 4.025
10/29/2013 COS	0808012946	OCTORARO LAKES COMMUNITY ASSOCIATION	0009	558	0.486	\$0.00	Common Open Space	LOT 15289 ACRE
10/29/2013 COS	0808013039	OCTORARO LAKES COMMUNITY ASSOC INC	0009	558	0.807	\$0.00	Common Open Space	LOT 27771 ACRE
10/29/2013 COS	0808013055	OCTORARO LAKES COMMUNITY ASSOCIATION	0009	558	0.486	\$0.00	Common Open Space	LOT 29554 ACRE
10/29/2013 COS	0808017905	BRIARPATCH HOMEOWNERS ASSOCIATION	0002	198	4.937	\$0.00	Common Open Space	4.9374 ACRES
10/29/2013 COS	0808016992	CONOWINGO MANOR JOINT VENTURE	0016	500	4.179	\$0.00	Common Open Space	4.178 ACRES
10/29/2013 COS	0808017271	CONOWINGO MANOR JOINT VENTURE	0016	500	9.729	\$0.00	Common Open Space	9.728 ACRES
10/29/2013 COS	0808018103	CONOWINGO MANOR JOINT VENTURE	0016	500	17.885	\$0.00	Common Open Space	17.781 ACRES
10/29/2013 COS	0808018340	OLD FORT FARM HOMEOWNERS ASSOCIATION INC	8000	296	1.457	\$0.00	Common Open Space	1.457 ACRE
10/29/2013 COS	0808018448	NESBITT FARM PARTNERSHIP	8000	296	8.425	\$0.00	Common Open Space	8.425 ACRES
10/29/2013 COS	0808018510	NESBITT FARM PARTNERSHIP	8000	296	0.387	\$0.00	Common Open Space	.387 ACRE
10/29/2013 COS	0808018677	NESBITT FARM PARTNERSHIP	0008	296	4.041	\$0.00	Common Open Space	4.041 ACRES
10/29/2013 COS	0808019223	BENJAMIN'S LANDING HOMEOWNERS ASSOCIATION INC	0008	304	19.852	\$0.00	Common Open Space	18.946 ACRES
10/29/2013 COS	0808019835	SECTION 2 ROOP ROAD ESTATES HOMEOWNERS ASSOCIATION INC	0009	725	23.153	\$0.00	Common Open Space	23.241 ACRES
10/29/2013 COS	0808019991	SHORELINE HOMES LLC	0009	726	6.205	\$0.00	Common Open Space	OPEN SPACE-8.420 AC
10/29/2013 COS	0808018529	NESBITT FARM PARTNERSHIP	0008	296	0.794	\$0.00	Common Open Space	.793 ACRE
10/29/2013 COS	0809004971	WINFIELD HOMEOWNERS ASSOCIATION INC	0011	456	17.806	\$0.00	Common Open Space	OPEN SPACE - 17.6678
10/29/2013 COS	0809005870	CHERRY PATCH HOMEOWNERS ASSOC	0018	385	6.181	\$0.00	Common Open Space	6.343 ACRES
10/29/2013 COS	0809007717	SHAH VALLEY PHASE II ASSOCIATON IN	0012	261	15.446	\$0.00	Common Open Space	15.344 ACRES
10/29/2013 COS	0809012184	FARMCREST HOMEOWNERS & MAINTENANCE INC	0019	476	4.950	\$0.00	Common Open Space	4.753 ACRES
10/29/2013 COS	0809015353	BEULAH LAND HOMEOWNERS ASSOCIATION INC	0019	545	5.583	\$0.00	Common Open Space	5.583 ACRES
10/29/2013 COS	0809017933	SAPPIA ALFRED E & JACQUELINE W	0012	372	3.121	\$0.00	Common Open Space	3.1201 ACRES
10/29/2013 COS	0809017216	CALVERT ACRES CIVIC ASSOCIATION	0012	266	13.713	\$0.00	Common Open Space	13.71 ACRES
10/29/2013 COS	0809017410	TIFFIN BUILDERS INC	0012	352	3.361	\$0.00	Common Open Space	3.3642 ACRES
10/29/2013 COS	0809018905	WEST BRANCH JOINT VENTURE	0012	352	8.966	\$0.00	Common Open Space	9.891 ACRES
10/29/2013 COS	0809019030	SHAH VALLEY PAHSE II ASSOCIATIONA	0012	261	3.857	\$0.00	Common Open Space	3.858 ACRES
10/29/2013 COS	0809020810	FAIR HILL WEST COMMUNITY ASSOC IN C/O MAR PROPERTY MANAGEMENT	0005	78	17.797	\$0.00	Common Open Space	24.946 ACRES
10/29/2013 COS	0809022643	MONTGOMERYS INDIAN SPRINGS HOMEOWN	0019	13	18.942	\$0.00	Common Open Space	3.336 ACRES
10/29/2013 COS	0809022813	MONTGOMERY'S INDIAN SPRINGS HOMEOW	0019	13	3.712	\$0.00	Common Open Space	19.566 ACRES
10/29/2013 COS	0809022945	TRIPLE L & J LLC	0018	57	1.912	\$0.00	Common Open Space	.816 ACRE
10/29/2013 COS	0809023194	MENDENHALL SQUARE HOMEOWNERS ASSOC	0012	411	2.154	\$0.00	Common Open Space	OPEN SPACE - 2.154 A
10/29/2013 COS	0809023208	MENDENHALL SQUARE HOMEOWNERS ASSOC	0012	411	0.227	\$0.00	Common Open Space	OPEN SPACE227 AC
10/29/2013 COS	0809023313	MENDENHALL SQUARE HOMEOWNERS ASSOC	0012	411	5.246	\$0.00	Common Open Space	OPEN SPACE - 5.246AC
10/29/2013 COS	0809023453	MENDENHALL SQUARE HOMEOWNERS ASSOC	0012	411	1.335	\$0.00	Common Open Space	OPEN SPACE - 1.336AC
10/29/2013 COS	0809023461	MENDENHALL SQUARE HOMEOWNERS ASSOC	0012	411	0.267	\$0.00	Common Open Space	OPEN SPACE267 AC
10/29/2013 COS	0809023488	MENDENHALL SQUARE HOMEOWNERS ASSOC	0012	411	17.016	\$0.00	Common Open Space	OPEN SPACE - 17.020A
10/29/2013 COS	0809023518	MENDENHALL SQUARE HOMEOWNERS ASSOC	0012	411	23.075	\$0.00	Common Open Space	OPEN SPACE - 23.068A
10/29/2013 COS	0809023690	CRANE FIELDS HOMEOWNERS ASSOC INC	0019	8	11.550	\$0.00	Common Open Space	OPEN SPACE - 11.646
10/29/2013 COS	0805109868	WOODCREST SHORES COMMUNITY ASSOC	0037	443	2.000	\$0.00	Common Open Space	2.418 ACRES
10/29/2013 COS	0805120659	VILLAGES OF ELK NECK HOMEOWNERS AS	0042	435	0.056	\$0.00	Common Open Space	.056 ACRE
10/29/2013 COS	0805115671	FOREST KNOLL HOMEOWNERS ASSOCIATIO	0037	580	4.744	\$0.00	Common Open Space	4.736 ACRES -OPEN SP
10/29/2013 COS	0805122422	ST JOHNS MANOR INC	0042	410	7.145	\$0.00	Common Open Space	8.382 ACRES
10/29/2013 COS	0805122430	ST JOHNS MANOR INC	0042	413	1.780	\$0.00	Common Open Space	2.457 ACRES
10/29/2013 COS	0805122430	PEMBREY HOMEOWNERS ASSOCIATION INC	0037	531	34.038	\$0.00	Common Open Space	35 ACRES
10/29/2013 COS	0803121127	PINES OF CHERRY HILL HOMEOWNERS AS	0037	906	0.024	\$0.00	Common Open Space	OPEN SPACE09 ACRE
10/29/2013 COS	0806039405	CHELSEA AT NOTTINGHAM ASSOC INC	0020	578	1.398	\$0.00	Common Open Space	1.398 ACRE
10/29/2013 COS	0805121329	CANDLELIGHT RIDGE HOMEOWNERS ASSOC	0017	357	0.571	\$0.00	Common Open Space	OPEN SPACE0565
10/29/2013 COS	0807058098	FRENCHTOWN CROSSING HOMEOWNERS ASSOCIATION INC	034B	527	0.194	\$0.00	Common Open Space	OPEN SPACE1942 A
10/29/2013 COS	0807058101	FRENCHTOWN CROSSING HOMEOWNERS ASSOCIATION INC	034B	527	0.194	\$0.00	Common Open Space	OPEN SPACE1942 A  OPEN SPACE2322 A
10/29/2013 COS	0806051103	RISING HILLS HOMEOWNERS ASSOCIATION INC	010E	203	0.216	\$0.00	Common Open Space	.236 ACRE
	0807043503		034C			\$0.00	<u> </u>	
10/29/2013 COS		PERRYVILLE ASSOCIATES INC		822	0.302	•	Common Open Space	.169 ACRE-OPEN SPACE
10/29/2013 COS	0802042940	PELHAM MANOR HOMEOWNERS ASSOC INC	0038	623	4.347	\$0.00	Common Open Space	OPEN SPACE - 4.348 A
10/29/2013 COS	0805135524	COOL SPRINGS AT CHARLESTOWN HOMEOWNERS ASSOCIATION INC	0301	138	2.162	\$0.00	Common Open Space	OPEN SPACE - 2.162 A
10/29/2013 COS	0805112923	WHITAKER WOODS HOMEOWNERS ASSOC	0024	343	6.287	\$0.00	Common Open Space	4.549 ACRES
10/29/2013 COS	0803074706	MAYOR & COMMISSIONERS OF ELKTON	0271	2243	5.161	\$0.00	Common Open Space	6.988 ACRES
10/29/2013 COS	0805133815	BAY VIEW WOODS HOMEOWNERS ASSOCIAT	0025	605	3.267	\$0.00	Common Open Space	OPEN SPACE - 3.2584A
1 10/20/2012 ICAS	0807039182	HOLLAND ACRES MAINTENANCE CORP	0022	159	1.084	\$0.00	Common Open Space	1.084 ACRE
10/29/2013 COS								
10/29/2013 COS 10/29/2013 COS 10/29/2013 COS	0803096270 0805136911	CHIPPENDALE HOMEOWNERS ASSOC INC  CANDLELIGHT RIDGE HOMEOWNERS ASSOC	0020 0024	822 357	0.409 1.461	\$0.00 \$0.00	Common Open Space Common Open Space	.409 ACRE OPEN SPACE - 1.462 A

40/20/2042	2007045704	DEDDON'ILLE ACCOCIATES INC	Locasi	000	0.004	40.00		Looso Acos
10/29/2013 COS	0807045794	PERRYVILLE ASSOCIATES INC	034C	822	0.931	\$0.00	Common Open Space	.9258 ACRE
10/29/2013 COS	0802042908	PELHAM MANOR HOMEOWNERS ASSOC INC	0038	623	14.399	\$0.00	Common Open Space	OPEN SPACE - 14.510
10/29/2013 COS	0804025857	CHRISTINE MANOR OF MD HOMEOWNERS ASSOCIATION INC	0014	180	0.249	\$0.00	Common Open Space	LOT 4249 ACRE
10/29/2013 COS	0805137837	CHESAPEAKE CLUB FAIRWAY LINKS HOME	0031	1326	0.173	\$0.00	Common Open Space	OPEN SPACE1721 A
10/29/2013 COS	0804018141	PETRONE LYNN & PITTMAN BARRY	0013	517	0.589	\$0.00	Common Open Space	.53 ACRE
10/29/2013 COS	0801062875	W S C INC	0061	25	3.714	\$0.00	Common Open Space	3.718 ACRES - GLEN 7
10/29/2013 COS	0805136423	CHARLESTOWN CROSSING LLC	031D	139	0.110	\$0.00	Common Open Space	OPEN SPACE5730 AC
10/29/2013 COS	0807058993	LOUISE HOMEOWNERS ASSOCIATION INC	0023	22	7.779	\$0.00	Common Open Space	OPEN SPACE-10.486 AC
10/29/2013 COS	0801052047	BATTERY POINT FARMS MANAGEMENT COR	0052	434	1.629	\$0.00	Common Open Space	1.65 ACRE
10/29/2013 COS	0807039433	HOLLAND ACRES MAINTENANCE CORP	0022	159	0.712	\$0.00	Common Open Space	.714 ACRE
10/29/2013 COS	0802042959	PELHAM MANOR HOMEOWNERS ASSOC INC	0038	623	0.055	\$0.00	Common Open Space	OPEN SPACE055 AC
10/29/2013 COS	0803032582	SCHNEIDER BRUCE	033B	2039	23.547	\$0.00	Common Open Space	21.7569 ACRES
10/29/2013 COS	0803084779	TOWN OF ELKTON	033B	2017	0.587	\$0.00	Common Open Space	.6091 ACRE
10/29/2013 COS	0807051719	THE PERRYVILLE OLDE TOWNE HOMEOWNERS ASSOCIATION INC	034E	855	0.026	\$0.00	Common Open Space	.026 ACRE
10/29/2013 COS	0807041349	TOMES LANDING CONDOMINIUM ASSOCIATION INC	028C	394	0.272	\$0.00	Common Open Space	LOT 6A271 ACRE
10/29/2013 COS	0802043424	6 PEARL STREET LLC	043E	151	0.067	\$0.00	Common Open Space	OPEN SPACE B065 AC
10/29/2013 COS	0802043432	6 PEARL STREET LLC	043E	151	0.155	\$0.00	Common Open Space	OPEN SPACE C071 AC
10/29/2013 COS	0802043440	6 PEARL STREET LLC	043E	151	0.393	\$0.00	Common Open Space	OPEN SPACE D307 AC
10/29/2013 COS	0802043378	6 PEARL STREET LLC	043E	151	0.281	\$0.00	Common Open Space	OPEN SPACE A171 AC
10/29/2013 COS	0802042843	PELHAM MANOR HOMEOWNERS ASSOC INC	0038	623	8.491	\$0.00	Common Open Space	OPEN SPACE - 8.561 A
10/29/2013 COS	0805133750	CHESAPEAKE ISLE CIVIC ASSOCIATION INC	0050	15	8.142	\$0.00	Common Open Space	RECREATION AREA-2.08
10/29/2013 COS	0803089940	TOWN OF ELKTON	0271	2241	1.647	\$0.00	Common Open Space	1.692 ACRE
10/29/2013 COS	0807053355	SPRING KNOLL COMMUNITY ASSOC INC	0016	15	6.616	\$0.00	Common Open Space	6.619 ACRES
10/29/2013 COS	0804043839	STANFIELD II HOMEOWNERS ASSOC.	0013	736	13.292	\$0.00	Common Open Space	OPEN SPACE - 14.624
10/29/2013 COS	0805092817	ARUNDEL COMMUNITY ASSOCIATION INC	0037	570	13.160	\$0.00	Common Open Space	12.9768 ACRES
10/29/2013 COS	0803004899	WEDGEMONT DEVELOPMENT CORPORATION	0021	87	26.400	\$0.00	Common Open Space	27.012 ACRES
10/29/2013 COS	0803121534	WALNUT HILL ROADS LLC	027A	2467	24.219	\$0.00	Common Open Space	OPEN SPACE - 23.970
10/29/2013 COS	0807053606	SPRING KNOLL COMMUNITY ASSOC INC	0016	15	10.914	\$0.00	Common Open Space	10.59 ACRES
10/29/2013 COS	0806050468	WALNUT MANOR HOMEOWNER'S ASSOCIATION INC	010B	509	1.332	\$0.00	Common Open Space	1.334 ACRE
10/29/2013 COS	0805109280	TIFFIN DEVELOPERS LC	0042	438	101.713	\$0.00	Common Open Space	102.69 ACRES
10/29/2013 COS	0805128919	RESERVE AT ELK RIVER HOMEOWNERS AS	0042	8	70.660	\$0.00	Common Open Space	OPEN SPACE - 55.524
10/29/2013 COS	0802030721	YATES JASON A YATES STACEY	0044	52	4.801	\$0.00	Common Open Space	4.4517 ACRES
10/29/2013 COS	0807057067	THE WOODS AT SPRING HOUSE STATION HOMEOWNERS ASSOC INC	0016	552	0.087	\$0.00	Common Open Space	OPEN SPACE088 AC
10/29/2013 COS	0803122638	DELAWARE LAND ASSOCIATES LP	027H	2185	32.017	\$0.00	Common Open Space	OPEN SPACE - 32.156A
10/29/2013 COS	0804042670	MOUNT GOMERIE HOMEOWNER'S ASSOC IN	0013	758	14.942	\$0.00	Common Open Space	15.043 ACRES
10/29/2013 COS	0805093287	STATE HIGHWAY ADMINISTRATION	032A	216	3.802	\$0.00	Common Open Space	2.67 ACRES
10/29/2013 COS	0803126633	SINGERLY AVENUE-WEST HIGH ST LLC	0310	930	0.040	\$0.00	Common Open Space	STE 1 - COMMON AREA
10/29/2013 COS	0803126668	SINGERLY AVENUE-WEST HIGH STREET L	0310	930	0.030	\$0.00	Common Open Space	STE 2 - COMMON AREA
10/29/2013 COS	0805125367	CHESAPEAKE CLUB FAIRWAY LINKS HOMEOWNERS ASSOCIATION	0031	1326	3.316	\$0.00	Common Open Space	10.297 ACRES
10/29/2013 COS	0805104696	CHESAPEAKE BAY CLUB INC	0031	1326	0.613	\$0.00	Common Open Space	.4487 ACRE
10/29/2013 COS	0805123011	ELK VIEW COTTAGE COLONY INC	0046	97	0.534	\$0.00	Common Open Space	.5 ACRE
10/29/2013 COS	0804007018	GLEN FARMS CIVIC ASSOC INC	0014	125	2.484	\$0.00	Common Open Space	LOTS 5-6-7-8
10/29/2013 COS	0804037855	COUNTRY CREST HOMEOWNERS ASSN INC	0005	213	8.703	\$0.00	Common Open Space	8.709 ACRES
10/29/2013 COS	0804040716	OPEN SPACE MAINTENANCE ASSOC FOR THE CHESTERFIELD SUBDIV OF CECIL	0021	901	9.215	\$0.00	Common Open Space	9.28 ACRES
10/29/2013 COS	0804026217	THE CIVIC ASSOCIATION OF TARA INC	0014	623	2.378	\$0.00	Common Open Space	2.579 ACRES
10/29/2013 COS	0807040148	GRANITE KNOLL FARMS HOMEOWNERS ASSOCIATION INC	0022	213	19.857	\$0.00	Common Open Space	25.9404 ACRES
10/29/2013 COS	0807058640	LOUISE HOMEOWNERS ASSOCIATION INC	0023	22	7.601	\$0.00	Common Open Space	OPEN SPACE - 6.667 A
10/29/2013 COS	0801062425	STRAWBERRY HILL HOMEOWNERS ASSOC	0058	43	1.575	\$0.00	Common Open Space	2.504 ACRES
10/29/2013 COS	0801061445	STRAWBERRY HILL HOMEOWNERS ASSOCIATION INC	0058	43	15.545	\$0.00	Common Open Space	15.651 ACRES
10/29/2013 COS	O S		62	107	0.206	\$0.00	Common Open Space	I-1
10/29/2013 COS	O S		60	??	0.684	\$0.00	Common Open Space	1/87
10/29/2013 COS	O S		68	3	6.621	\$0.00	Common Open Space	B-69
10/29/2013 COS	0 \$		62	107	0.396	\$0.00	Common Open Space	I-1
10/29/2013 COS	0 \$		61	12	0.601	\$0.00	Common Open Space	B-150
10/29/2013 COS	0 \$		64 2	3	3.920	\$0.00	Common Open Space	B-142
		<del> </del>	61	12	0.274	\$0.00	Common Open Space	B-150
T 10/29/2013 ICOS	10.3		1 01 1	12				ID-130
10/29/2013 COS 10/29/2013 COS	0 S 0 S		+ + + + + + + + + + + + + + + + + + + +	i e		•		
10/29/2013 COS 10/29/2013 COS 10/29/2013 COS	0 S 0 S		61	12 12	1.219 5.457	\$0.00 \$0.00	Common Open Space Common Open Space	B-150 B-150

1862  1865    C.   C.   C.   C.   C.   C.   C.	40/00/0040 000	Io c			250	0.770	40.00		Ic 47
1.000000000000000000000000000000000000				55	268	0.778		' '	S-47
1997-1991   CS					+			' '	
1959/1956   15							·	' '	·
1997/9001  CS   S   S   C   S   S   S   S   S   S					_				
1979-2016   1									
1939/07/16/16   95   95   96   96   96   96   96   9									
1937/001   CS				41					
1999/2019   OS				41		0.982	\$0.00		
16/29/2013   Color	10/29/2013 COS	O S		42	438	23.798	\$0.00	Common Open Space	B-125
10/37/2019   CS   CS   CS   CS   CS   CS   CS   C	10/29/2013 COS	O S		42	401	0.423	\$0.00	Common Open Space	S-6
109297212   105   0.5	10/29/2013 COS	O S		42	435	4.714	\$0.00	Common Open Space	V-5
1979/1979   CS	10/29/2013 COS	O S		36	144	13.892	\$0.00	Common Open Space	A-75
1999-1991-1995   1985	10/29/2013 COS	O S		37	83	0.828	\$0.00	Common Open Space	Park Ln
1993/99192   1905   1	10/29/2013 COS	o s		801	863	0.221	\$0.00	Common Open Space	PC 1107/ 0068
1937/2019   1935   19	10/29/2013 COS	o s		38	601	0.203	\$0.00		S-139
1979/99/19/19/19/19/19/19/19/19/19/19/19/19									
1997/2013   1509   15									
10/39/2013 (CSC   0.5									
10/93/9013   CS									
10/99/07/13 (OS   OS   S   C   C   C   C   C   C   C   C									
10/39/2013   CS									
10939/031 GOS									
10/93/97/031   COS   COMPAND   COM								' '	
10/29/2013   COS							·	' '	
10/78/7011   COS									
10/29/2013   COS   0   S   Common Open Space   C106   C1079/2013   COS   S   S   S   S   S   S   C   C   C									
10/19/10/13   10/19/10/13									
10/73/1013   COS									
10/23/1013   COS								· ·	
10/23/2013   CS									
10/23/2013 (CS				31					
10/23/2013   COS				31		0.038	\$0.00	Common Open Space	
10/29/2013   COS								Common Open Space	
10/29/2013   COS   Common Open Space   C155   C15				30	138	1.065	\$0.00	Common Open Space	1109/ 0091
10/29/2013   COS   COS   COMMON OPEN Space   CO13/ 0068   COMMON	10/29/2013 COS	O S		31	1281	0.425	\$0.00	Common Open Space	1089/ 1023
10/29/2013   COS   COS	10/29/2013 COS	O S		31	1326	5.148	\$0.00	Common Open Space	C-155
10/29/2013   COS   COS   COMMON O PENSAGE   COS   COS   COMMON O PENSAGE   COS   COS   COMMON O PENSAGE   COS	10/29/2013 COS	O S		323	2344	0.074	\$0.00	Common Open Space	0013/ 0068
10/29/2013   COS   COS   COMMON O PEN SPACE   COM	10/29/2013 COS	o s		31	1281	4.033	\$0.00	Common Open Space	0621/ 0087
10/29/2013   COS   COS   COMMON O PEN SPACE   COM	10/29/2013 COS	o s		323	2344	1.813	\$0.00	Common Open Space	0013/0068
10/29/2013   COS   COS   COMMON OPEN SPACE		o s		323	2344	1.086			
10/29/2013   COS   COS   COMMON OPEN Space   1109/0091   10/29/2013   COS   COMMON OPEN Space   1109/0091   10/29/2013   COS   COMMON OPEN Space   COMMON OPEN Space   COMMON OPEN Space   1109/0091   10/29/2013   COS   COMMON OPEN Space   COMMON		o s		323	2344	0.287			
10/29/2013   COS   COS   COMMON OPEN Space   1109/0091   110/29/2013   COS   COMMON OPEN Space   COMMON		O S		30	138	0.037	\$0.00		
10/29/2013   COS   COS									
10/29/2013   COS   COS   COS   COMMON OPEN Space   COS   COMMON OPEN Space   COS   COMMON OPEN Space   COS   COS									
10/29/2013   COS   COS								' '	
10/29/2013   COS   O S   Common Open Space   N-24									
10/29/2013   COS   COS   COMMON OPEN Space									
10/29/2013         COS         O S         Common Open Space         1110/0058           10/29/2013         COS         O S         S         Common Open Space         N-24           10/29/2013         COS         O S         S         Common Open Space         N-24           10/29/2013         COS         O S         S         Common Open Space         1103/0091           10/29/2013         COS         O S         S         S         Common Open Space         N-21           10/29/2013         COS         O S         S         S         O         Common Open Space         N-21           10/29/2013         COS         O S         S         S         O         Common Open Space         N-21           10/29/2013         COS         O S         S         S         NO         Common Open Space         1103/0091           10/29/2013         COS         O S         S         S         14.11         \$0.00         Common Open Space         110/0058           10/29/2013         COS         O S         S         0.15         \$0.00         Common Open Space         C-71           10/29/2013         COS         O S         S         0.5         Common Open Space </td <td></td> <td></td> <td></td> <td></td> <td></td> <td></td> <td></td> <td></td> <td></td>									
10/29/2013         COS         O S         Common Open Space         N-24           10/29/2013         COS         O S         131         1341         0.286         \$0.00         Common Open Space         1103/0091           10/29/2013         COS         O S         1         1277         0.862         \$0.00         Common Open Space         N-21           10/29/2013         COS         O S         1         1341         0.128         \$0.00         Common Open Space         N-21           10/29/2013         COS         O S         1         1341         0.128         \$0.00         Common Open Space         1103/0091           10/29/2013         COS         0805139080         WORF LLC         31         1355         14.111         \$0.00         Common Open Space         1110/0058           10/29/2013         COS         O S         S         5         57         0.159         \$0.00         Common Open Space         C-171           10/29/2013         COS         O S         S         312         2341         1.537         \$0.00         Common Open Space         GRAY MOUNT COMMONS           10/29/2013         COS         O S         S         50.00         Common Open Space									
10/29/2013         COS         O S         1103/091         1341         0.286         \$0.00         Common Open Space         1103/0991           10/29/2013         COS         O S         1029/2013         31         1277         0.862         \$0.00         Common Open Space         N-21           10/29/2013         COS         O S         103/091         103/091         103/091           10/29/2013         COS         0805139080         WORF LLC         31         1355         14.111         \$0.00         Common Open Space         1110/0058           10/29/2013         COS         O S         CO         57         0.159         \$0.00         Common Open Space         C-171           10/29/2013         COS         O S         S         0.00         Common Open Space         0949/0742           10/29/2013         COS         O S         S         0.00         Common Open Space         GRAY MOUNT COMMONS           10/29/2013         COS         O S         S         0.00         Common Open Space         GRAY MOUNT COMMONS           10/29/2013         COS         O S         Common Open Space         RED HILL									
10/29/2013 COS       O S       Common Open Space       N-21         10/29/2013 COS       O S       1341       0.128       \$0.00       Common Open Space       1103/0091         10/29/2013 COS       0805139080       WORF LLC       31       1355       14.111       \$0.00       Common Open Space       1110/0058         10/29/2013 COS       O S       Common Open Space       C-171         10/29/2013 COS       O S       Common Open Space       0949/0742         10/29/2013 COS       O S       Common Open Space       GRAY MOUNT COMMONS         10/29/2013 COS       O S       O S       Common Open Space       GRAY MOUNT COMMONS         10/29/2013 COS       O S       O S       Common Open Space       RED HILL									
10/29/2013 COS       O S       1341       0.128       \$0.00       Common Open Space       1103/0091         10/29/2013 COS       0805139080       WORF LLC       31       1355       14.111       \$0.00       Common Open Space       1110/0058         10/29/2013 COS       O S       Common Open Space       C-171         10/29/2013 COS       O S       S       Common Open Space       0949/0742         10/29/2013 COS       O S       S       S       S       S       S       S       S       GRAY MOUNT COMMONS         10/29/2013 COS       O S       S       S       S       S       S       S       Common Open Space       GRAY MOUNT COMMONS         10/29/2013 COS       O S       S       S       S       S       S       S       S       C       GRAY MOUNT COMMONS									
10/29/2013       COS       0805139080       WORF LLC       31       1355       14.111       \$0.00       Common Open Space       1110/ 0058         10/29/2013       COS       O S       Common Open Space       C-171         10/29/2013       COS       O S       Common Open Space       O949/ 0742         10/29/2013       COS       O S       Common Open Space       GRAY MOUNT COMMONS         10/29/2013       COS       O S       S       S       S       S       O       Common Open Space       GRAY MOUNT COMMONS         10/29/2013       COS       O S       O S       S       S       S       O       Common Open Space       RED HILL									
10/29/2013         COS         O S         Common Open Space         C-171           10/29/2013         COS         O S         Common Open Space         C-171           10/29/2013         COS         O S         Common Open Space         0949/0742           10/29/2013         COS         O S         Common Open Space         GRAY MOUNT COMMONS           10/29/2013         COS         O S         Common Open Space         RED HILL			Webs H.S.						
10/29/2013       COS       O S       Common Open Space       0949/ 0742         10/29/2013       COS       O S       S       Common Open Space       GRAY MOUNT COMMONS         10/29/2013       COS       O S       S       S       S       O.025       S       O.025       S       O.025       S       O.000       Common Open Space       RED HILL			WURF LLC						
10/29/2013         COS         O S         Common Open Space         GRAY MOUNT COMMONS           10/29/2013         COS         O S         So.00         Common Open Space         RED HILL									
10/29/2013 COS O S 312 731 0.025 \$0.00 Common Open Space RED HILL									
10/29/2013 COS         O S         TIMBERBROOK           25         719         0.866         \$0.00         Common Open Space         TIMBERBROOK									
	10/29/2013 COS	O S		25	719	0.866	\$0.00	Common Open Space	TIMBERBROOK

1000    1000	Contractor of the contractor	Tara	1	T T				1.	To a second
1997/07/16   19	10/29/2013 COS	O S		312	2341	3.500	\$0.00	Common Open Space	0949/ 0742
1979/00/10/05   1									
1997/2016   1				<del> </del>				·	
1987/1991   1987   19					_		•		
1907/2016   15					2447	0.181			VILLAGE OF PHEASANT GLEN
1905/2003   CS   CS   CS   CS   CS   CS   CS   C				304	2422	0.025	\$0.00	Common Open Space	THE MEADOWS AT ELK CREEK
1999-1991   CS	10/29/2013 COS			22	221	0.667	\$0.00	Common Open Space	R-53
1987   1987	10/29/2013 COS	OS		304	2422	0.434	\$0.00	Common Open Space	THE MEADOWS AT ELK CREEK
10(9)   10(9	10/29/2013 COS	O S		22	10	4.102	\$0.00	Common Open Space	S-138
10/97/97/91   CS	10/29/2013 COS	O S		304	2422	2.482	\$0.00	Common Open Space	THE MEADOWS AT ELK CREEK
2019/2016   Co.	10/29/2013 COS	O S		23	685	5.263	\$0.00	Common Open Space	T-59
1979/2013   CS	10/29/2013 COS	O S		17	599	9.960	\$0.00	Common Open Space	M-77
2019/2012   CS		O S		17	502	4.015	\$0.00		W-80
1997   1997   1975				21	894	0.128			
19/19/19/19/19   19/19/19/19   19/19/19/19   19/19/19/19   19/19/19/19   19/19/19/19   19/19/19/19   19/19/19/19   19/19/19/19/19/19/19/19/19/19/19/19/19/1				<del> </del>	_				
19/99/2013   CS				<del></del>	_		•		
1993/2015  105   05   16   16   9   0.850   5.00   Common Open Space   M-133     1993/2015  105   05   16   0.96   1.95				<del> </del>					
1987   1997   1995								· ·	
10/29/2013   CS				<del></del>	_		•		
10/23/2013 COS   O S							· ·		
10/32/2013   CS				<del> </del>					
10/93/0731 GCS				<del>                                     </del>					
10/93/97/931   COS   S				<del>-</del>					
10/23/2013   COS   OS							•		
1079870731   COS				<del>                                     </del>			•		
10/29/2013   COS									
10/93/2013   COS   COS   S   COS   S   S   S   S   S   S   S   S   S				<del>                                     </del>			•		
10/39/2013   COS   OS   S   S   S   S   S   S   S   S				<del></del>					
10/23/2013   COS				10	_		•	Common Open Space	
10/29/2013   COS   Common Open Space   F-66				9	334			Common Open Space	
10/23/1013 (OS   OS   S   Common Open Space   G-47				5				Common Open Space	
10/29/2013   COS   OS     Common Open Space   1-2				5		1.524		Common Open Space	
10/23/2013 (COS   COS   COMMON OPEN SPACE   12   10.351   \$0.00   COMMON OPEN SPACE   12   10/23/2013 (COS   COS   COMMON OPEN SPACE   1309 (OOS)   138   3.793   \$0.00   COMMON OPEN SPACE   1309 (OOS)   10/23/2013 (COS   COS   COMMON OPEN SPACE   1309 (OOS)   131   1281   1.734   \$0.00   COMMON OPEN SPACE   1309 (OOS)   10/23/2013 (COS   COS   COMMON OPEN SPACE   CO				7	286			Common Open Space	G-47
10/23/2013   COS		O S		61	24	0.840	\$0.00	Common Open Space	I-2
10/23/2013   COS   COS   COMMON OPEN Space   L2   L2   L2   L2   L2   L2   L2   L	10/29/2013 COS	O S		61	24	10.361	\$0.00	Common Open Space	I-2
10/29/2013   COS   OS   Common Open Space   1109/0901   1109/2013   COS   OS   Common Open Space   TRINITY WOODS   10/29/2013   COS   OS   OS   Common Open Space   TRINITY WOODS   TRINITY	10/29/2013 COS	O S		61	24	0.616	\$0.00	Common Open Space	I-2
10/29/2013   COS   COS   COMMON   COM	10/29/2013 COS	O S		61	24	3.771	\$0.00	Common Open Space	I-2
10/29/2013   COS   OS   S   S   S   S   S   S   S   S	10/29/2013 COS	O S		30	138	3.293	\$0.00	Common Open Space	1109/0091
10/29/2013   COS   COS   COMMON OPEN Space   TRINITY WOODS   COMMON OPEN Space   TRINITY WOODS   COS   COMMON OPEN Space   C	10/29/2013 COS	O S		31	1281	1.734	\$0.00	Common Open Space	TRINITY WOODS
10/29/2013   COS   COS   COMMON OPEN Space   V-5     10/29/2013   COS   OS   COMMON OPEN Space   P-96     10/29/2013   COS   OS   COMMON OPEN Space   P-96     10/29/2013   COS   OS   COMMON OPEN Space   P-98     10/29/2013   COS   OS   COMMON OPEN Space   P-88     10/29/2013   COS   OS   COMMON OPEN Space   P-88     10/29/2013   COS   OS   COMMON OPEN Space   CO		O S		31	1281	0.463	\$0.00	Common Open Space	TRINITY WOODS
10/29/2013   COS   COS   COMMON OPEN SPACE   P-96	10/29/2013 COS	O S		8	82	1.147	\$0.00	Common Open Space	M-109
10/29/2013   COS   COS   COMMON OPEN SPACE   P-96	10/29/2013 COS	O S		42	435	9.584	\$0.00	Common Open Space	V-5
10/29/2013   COS		O S		38	623	0.071	\$0.00		P-96
10/29/2013   COS   COS   COS   COMMON OPEN Space   COMMON OPEN S				<del></del>					
10/29/2013   COS   OS   Common Open Space   KENSINGTON COURTS     10/29/2013   COS   OS   S   S   S   S   S   S   S   S									
10/29/2013   COS   OS   Common Open Space   KENSINGTON COURTS     10/29/2013   COS   OS   Common Open Space   CENSINGTON COURTS     10/29/2013   COS   OS   OS   Common Open Space   N-21     10/29/2013   COS   OS   OS   OS   OS   OS   OS   O					_		•		
10/29/2013   COS   OS   COMMON OPEN SPACE   KENSINGTON COURTS     10/29/2013   COS   OS   COMMON OPEN SPACE     10/29/2013   COS   OS 0803057461   PRESIDENT & COMMISSIONERS OF TOWN OF ELKTON   O33D   789   61.581   \$0.00   Common Open Space   7.98 ACRES     10/29/2013   COS   OS 0803057526   PRESIDENT & COMMISSIONERS OF TOWN OF ELKTON   O33D   237   14.929   \$0.00   Common Open Space   7.98 ACRES     10/29/2013   COS   OS 0803057690   TOWN OF ELKTON   O33D   2   7.405   \$0.00   Common Open Space   8.29 ACRES     10/29/2013   COS   O805061067   STATE OF MARYLAND DEPT OF FORESTS & PARKS   O46   123   0.394   \$0.00   Common Open Space   SE/S TURKEY POINT ROAD     10/29/2013   COS   O805061067   STATE OF MARYLAND DEPT OF FORESTS & PARKS   O46   123   0.196   \$0.00   Common Open Space   SE/S TURKEY POINT ROAD     10/29/2013   COS   O805061067   STATE OF MARYLAND DEPT OF FORESTS & PARKS   O46   123   1.806   \$0.00   Common Open Space   SE/S TURKEY POINT ROAD     10/29/2013   COS   O805061067   STATE OF MARYLAND DEPT OF FORESTS & PARKS   O46   123   1.806   \$0.00   Common Open Space   SE/S TURKEY POINT ROAD     10/29/2013   COS   US A   US A   US A   IS A									
10/29/2013         COS         O S         11/27         0.502         \$0.00         Common Open Space         N-21           10/29/2013         COS         0803057461         PRESIDENT & COMMISSIONERS OF TOWN OF ELKTON         033D         789         61.581         \$0.00         Common Open Space         70.98 ACRES           10/29/2013         COS         0803057526         PRESIDENT & COMMISSIONERS OF TOWN OF ELKTON         032F         237         14.929         \$0.00         Common Open Space         13.7 ACRES           10/29/2013         COS         0803057526         PRESIDENT & COMMISSIONERS OF TOWN OF ELKTON         033D         2         7.405         \$0.00         Common Open Space         13.7 ACRES           10/29/2013         COS         0803057526         TOWN OF ELKTON         033D         2         7.405         \$0.00         Common Open Space         8.29 ACRES           10/29/2013         COS         0805061067         STATE OF MARYLAND DEPT OF FORESTS & PARKS         0046         123         0.394         \$0.00         Common Open Space         SE/S TURKEY POINT ROAD           10/29/2013         COS         0805061067         STATE OF MARYLAND DEPT OF FORESTS & PARKS         0046         123         1.806         \$0.00         Common Open Space         SE/S TURKEY POINT ROAD<					_				
10/29/2013   COS   08/3057461   PRESIDENT & COMMISSIONERS OF TOWN OF ELKTON   033D   789   61.581   \$0.00   Common Open Space   70.98 ACRES									
10/29/2013   COS   0803057526   PRESIDENT & COMMISSIONERS OF TOWN OF ELKTON   D32F   237   14.929   \$0.00   Common Open Space   13.7 ACRES			PRESIDENT & COMMISSIONERS OF TOWN OF FLKTON						
10/29/2013         COS         0803057690         TOWN OF ELKTON         033D         2         7.405         \$0.00         Common Open Space         8.29 ACRES           10/29/2013         COS         0805061067         STATE OF MARYLAND DEPT OF FORESTS & PARKS         0046         123         0.394         \$0.00         Common Open Space         SE/S TURKEY POINT ROAD           10/29/2013         COS         0805061067         STATE OF MARYLAND DEPT OF FORESTS & PARKS         0046         123         0.196         \$0.00         Common Open Space         SE/S TURKEY POINT ROAD           10/29/2013         COS         0805061067         STATE OF MARYLAND DEPT OF FORESTS & PARKS         0046         123         1.806         \$0.00         Common Open Space         SE/S TURKEY POINT ROAD           10/29/2013         COS         U S A         SA         4.459         \$0.00         Common Open Space         SE/S TURKEY POINT ROAD           10/29/2013         COS         U S A         SA         Common Open Space         SE/S TURKEY POINT ROAD           10/29/2013         COS         U S A         SA         Common Open Space         SE/S TURKEY POINT ROAD           10/29/2013         COS         U S A         SO         Common Open Space         SE/S TURKEY POINT ROAD <t< td=""><td></td><td></td><td></td><td></td><td></td><td></td><td></td><td><u>'</u></td><td></td></t<>								<u>'</u>	
10/29/2013         COS         0805061067         STATE OF MARYLAND DEPT OF FORESTS & PARKS         0046         123         0.394         \$0.00         Common Open Space         SE/S TURKEY POINT ROAD           10/29/2013         COS         0805061067         STATE OF MARYLAND DEPT OF FORESTS & PARKS         0046         123         0.196         \$0.00         Common Open Space         SE/S TURKEY POINT ROAD           10/29/2013         COS         0805061067         STATE OF MARYLAND DEPT OF FORESTS & PARKS         0046         123         1.806         \$0.00         Common Open Space         SE/S TURKEY POINT ROAD           10/29/2013         COS         U S A         STATE OF MARYLAND DEPT OF FORESTS & PARKS         0046         123         1.806         \$0.00         Common Open Space         SE/S TURKEY POINT ROAD           10/29/2013         COS         U S A         U S A         4.459         \$0.00         Common Open Space         SE/S TURKEY POINT ROAD           10/29/2013         COS         U S A         U S A         50.00         Common Open Space         SE/S TURKEY POINT ROAD           10/29/2013         COS         U S A         U S A         50.00         Common Open Space         SE/S TURKEY POINT ROAD           10/29/2013         COS         U S A         50.00 <t< td=""><td></td><td></td><td></td><td></td><td></td><td></td><td></td><td></td><td></td></t<>									
10/29/2013         COS         0805061067         STATE OF MARYLAND DEPT OF FORESTS & PARKS         0046         123         0.196         \$0.00         Common Open Space         SE/S TURKEY POINT ROAD           10/29/2013         COS         0805061067         STATE OF MARYLAND DEPT OF FORESTS & PARKS         0046         123         1.806         \$0.00         Common Open Space         SE/S TURKEY POINT ROAD           10/29/2013         COS         U S A         4.459         \$0.00         Common Open Space         SE/S TURKEY POINT ROAD           10/29/2013         COS         U S A         Common Open Space         SE/S TURKEY POINT ROAD           10/29/2013         COS         U S A         Common Open Space         SE/S TURKEY POINT ROAD           10/29/2013         COS         U S A         Common Open Space         SE/S TURKEY POINT ROAD           10/29/2013         COS         U S A         Common Open Space         SE/S TURKEY POINT ROAD           10/29/2013         COS         U S A         Common Open Space         SE/S TURKEY POINT ROAD									
10/29/2013         COS         0805061067         STATE OF MARYLAND DEPT OF FORESTS & PARKS         0046         123         1.806         \$0.00         Common Open Space         SE/S TURKEY POINT ROAD           10/29/2013         COS         U S A         Common Open Space         Common Open Space           10/29/2013         COS         U S A         Common Open Space         Common Open Space           10/29/2013         COS         U S A         Common Open Space         Common Open Space           10/29/2013         COS         U S A         Common Open Space         Common Open Space									
10/29/2013 COS         U S A         4.459         \$0.00         Common Open Space           10/29/2013 COS         U S A         1.263         \$0.00         Common Open Space           10/29/2013 COS         U S A         0.017         \$0.00         Common Open Space									
10/29/2013 COS         U S A           10/29/2013 COS         U S A           10/29/2013 COS         U S A           COS         U S A           COS         U S A           COS         Common Open Space           COS         Common Open Space			STATE OF IVIAKYLAND DEPT OF FORESTS & PARKS	0046	123				SE/S TURKEY PUINT KUAD
10/29/2013 COS U S A 0.017 \$0.00 Common Open Space					-				
10/29/2013 COS   0805011787   YORK BUILDING PRODUCTS CO INC   0042   7   15.594   \$0.00   Common Open Space   15.59 ACRES								' '	
	10/29/2013 COS	0805011787	YORK BUILDING PRODUCTS CO INC	0042	7	15.594	\$0.00	Common Open Space	15.59 ACRES

10/29/2013 COS	0905139906	WILL ACEC OF ELV NECK HOMEOWNEDS AS	0042		7	5.821	¢0.00	Common Onon Space	V F
10/29/2013 COS	0805138896 0803057593	VILLAGES OF ELK NECK HOMEOWNERS AS	0042		584		\$0.00 \$0.00	Common Open Space	V-5 10.1 ACRES
		ST OF MD DEPT FORESTS & PKS DISTRICT FORESTERS OFFICE	0020 031A		1348	11.799 0.648		Common Open Space	
10/29/2013 COS	0805136431 0805136431	NORTH CREEK RUN II LLC C/O CONIFER REALTY LLC	031A		1348		\$0.00	Common Open Space	N-30 N-30
10/29/2013 COS		NORTH CREEK RUN II LLC C/O CONIFER REALTY LLC			570	0.049	\$0.00	Common Open Space	A-25
10/29/2013 COS	OS		37			6.431	\$0.00	Common Open Space	
10/29/2013 COS	OS		3		29	6.353	\$0.00	Common Open Space	M-55
10/29/2013 COS	OS	OF CHILLIAN OR DARTHERS	8		8	2.713	\$0.00	Common Open Space	C-74
10/29/2013 COS	0805089948	CECIL WOODS PARTNERS	0251		731	1.879	\$0.00	Common Open Space	V-11
10/29/2013 COS	0805089948	CECIL WOODS PARTNERS	0251		731	0.653	\$0.00	Common Open Space	V-11
10/29/2013 COS	0805013933	CECIL WOODS PARTNERS	0251		295	2.063	\$0.00	Common Open Space	C-65 (buffer strip)
10/29/2013 COS	0805089948	CECIL WOODS PARTNERS	0251		731	0.346	\$0.00	Common Open Space	C-65 (buffer strip)
10/29/2013 COS	0805089948	CECIL WOODS PARTNERS	0251		731	1.417	\$0.00	Common Open Space	C-65 (buffer strip)
10/29/2013 COS	0805089948	CECIL WOODS PARTNERS	0251		731	0.263	\$0.00	Common Open Space	C-65 (buffer strip)
10/29/2013 COS	0805013933	CECIL WOODS PARTNERS	0251		295	46.130	\$0.00	Common Open Space	V-32
10/29/2013 COS	0805013933	CECIL WOODS PARTNERS	0251		295	22.097	\$0.00	Common Open Space	V-33
10/29/2013 COS	OS		31		1326	0.553	\$0.00	Common Open Space	C-129
10/29/2013 COS	0808003432	UMH MD CINNAMON WOODS LLC	8000		87	33.610	\$0.00	Common Open Space	C-162
10/29/2013 COS	0808004765	MOBILE REALTY 4 LLC	8000		82	9.081	\$0.00	Common Open Space	M-109
10/29/2013 COS	0805119405	TODD ESTATES HOMEOWNERS ASSOCIATIO	031A		659	0.749	\$0.00	Common Open Space	.847 ACRE
10/29/2013 COS	0805015286	THIRD ARTEL CHESAPEAKE RIDGE LLC C/O BERMAN GOLDMAN & RIB LLP	0025		17	6.343	\$0.00	Common Open Space	C-176
10/29/2013 COS	0803015785	FIRST GARDEN DEVELOPMENT LP	0026		12	7.369	\$0.00	Common Open Space	F-42
10/29/2013 COS	0803123235	FIRST GARDEN DEVELOPMENT LP	0026		672	11.959	\$0.00	Common Open Space	F-78
10/29/2013 COS	0805047099	STONY RUN ASSOCIATES LP	031B		856	5.026	\$0.00	Common Open Space	S-143
10/29/2013 COS	0805136423	CHARLESTOWN CROSSING LLC	031D		139	0.078	\$0.00	Common Open Space	OPEN SPACE5730 AC
10/29/2013 COS	0805137527	CHARLESTOWN CROSSING LLC	031D		139	0.802	\$0.00	Common Open Space	0.806 ACR
10/29/2013 COS	0805137489	CHARLESTOWN CROSSING LLC	031D		139	1.599	\$0.00	Common Open Space	1.565 ACR
10/29/2013 COS	0805138266	CHARLESTOWN CROSSING APTS MD INC.	030F		142	9.500	\$0.00	Common Open Space	C-197
10/29/2013 COS	0807058993	LOUISE HOMEOWNERS ASSOCIATION INC	0023		22	0.573	\$0.00	Common Open Space	OPEN SPACE
10/29/2013 COS	0807058993	LOUISE HOMEOWNERS ASSOCIATION INC	0023		22	2.094	\$0.00	Common Open Space	OPEN SPACE
10/29/2013 COS	OS		31		1265	0.100	\$0.00	Common Open Space	C-198
10/29/2013 COS	OS		31		1234	0.311	\$0.00	Common Open Space	PC 493/885
10/29/2013 COS	0803115089	NVR INC	0271		2431	5.050	\$0.00	Common Open Space	4.616 ACRES
10/29/2013 COS	0803117766	GEMCRAFT HOMES FOREST HILL LLC	027D		2469	3.821	\$0.00	Common Open Space	3.82 ACRES
10/29/2013 COS	0803112438	MAYOR & COMMISSIONERS OF THE TOWN	027D		2435	1.946	\$0.00	Common Open Space	1.9276 ACRE
10/29/2013 COS	0803121577	WALNUT HILL ROADS LLC	027A		2467	3.175	\$0.00	Common Open Space	3.383 acres
10/29/2013 COS	0803121542	WALNUT HILL ROADS LLC	027A		2467	1.001	\$0.00	Common Open Space	1.001 acre
10/29/2013 COS	0805134056	COOL SPRINGS AT CHARLESTOWN HOMEOWNERS ASSOCIATION INC	0301	OS	138	5.358	\$0.00	Common Open Space	OPEN SPACE - 5.354 A
10/29/2013 COS	0803101355	KENSINGTON COURTS COMMUNITY ASSOC	033D		152	5.841	\$0.00	Common Open Space	5.71 ACRES
10/29/2013 COS	0805099021	FIRST MARYLAND HOLDING CO IV LLC	0031	OS	1265	2.767	\$0.00	Common Open Space	PC 1115/58
10/29/2013 COS	0807048092	GALE'S MANOR HOMEOWNERS ASSOC C/O KEN MORRISON	029H		714	0.428	\$0.00	Common Open Space	.4288 ACRE
10/29/2013 COS	0805136229	CHARLESTOWN CROSSING LLC	031D	OS	139	6.070	\$0.00	Common Open Space	OPEN SPACE - 6.07 ACR
10/29/2013 COS	0 S		31		235	2.821	\$0.00	Common Open Space	R-67
10/29/2013 COS	0805131782	WORF LLC	031C		1355	1.087	\$0.00	Common Open Space	OPEN SPACE - 1.091 A
10/29/2013 COS	0805131243	WORF LLC	031C		1355	3.252	\$0.00	Common Open Space	OPEN SPACE - 7.503 A
10/29/2013 COS	0805139056	WORF LLC	31C	2	1355	0.187	\$0.00	Common Open Space	1110/0058
10/29/2013 COS	0 \$		31	22	1265	0.067	\$0.00	Common Open Space	C-129
10/29/2013 COS	0805138263	FIRST MARYLAND HOLDING CO IV LLC	0031	OS	1265	2.014	\$0.00	Common Open Space	OPEN SPACE - 4.611 A
2/25/2014	0801138489	MAYOR AND COUNCIL TOWN OF CECILTON	062C	4	311	4.069	\$0	County & Town Lands	3540-74
4/30/2014 COS	0805133718	BEDROCK HOMEOWNERS ASSOCIATION INC	0025		795	0.035	\$0.00	Common Open Space	Bedrock, Phase 3, Lots 43-60 (B-174)
4/30/2014 State Lands	0803009912	MARTINUK JOSEPH P	0032	16	220	187.892	1,425,000	State Lands	DWL 3566-138
4/30/2014 COS	0809138512	GIERBOLINI MANUEL G & LUZ I	0011	15	6	14.043	\$0.00	Common Open Space	Dorado Meadows, Phase 1 (D-36)
5/5/2014 COS	0805021847	FIRST MARYLAND HOLDING CO III LLC FIRST MARYLAND HOLDINGS CO II LLC	0031	22	1265	0.742	\$0.00	Common Open Space	
7/11/2014	0801027689	WILMINGTON AREA GIRL SCOUT COUNCIL INC	0060	14	2	170.945	1,174,734	Program Open Space (DNR)	DWL 3603/274 & PC 1116/85
7/25/2014 07-13-04	0806009786	KILBYS INC	0017	0014	13	260.508	997,760	MALPF Easement	DWL 3600-1
7/25/2014 CE-99-03A	08060003788	BALDERSTON FARM LLC	0017	0007	30	201.042	337,700	District	
7/25/2014 CE-02-02	0809004734	LONG GREEN FARMS INC	0017	0005	5	177.290		District	
7/25/2014 CE-04-01	0806014135	TRUSLOW ELLA MAE TRUSLOW IRVIN BENSON	0016	0003	5 50	43.775		District	
7/25/2014 CE-92-02s1	0803097900	FITZGERALD REGINALD P	0016	0001	852	19.664		District	+
	NIAUSUS (SUU)	ICU/OU DALU DEGUNALU E	ししてしま	UUUZ	832	19.004		ן שוטנו ונג	1

<u> </u>			1					T	
7/25/2014 CE-99-03	0806003990	FREEMAN JAMES W & ANN RAMSDELL	0017	0016	16	25.199		District	
9/12/2014 07-13-08	0809007067	REISLER RALPH E & NANCY G -L EST & REISLER FAMILY REVOCABLE TRUST	0011	0011	111	46.576	\$297,500.00	MALPF Easement	DWL 3622/235
10/24/2014 CE-15-01	0806000703	HARNISH JOHN L HARNISH MARCIA L	0016	12	10	120.500		District	
10/24/2014 CE-07-07	0804001222	BIRNEY LAWRENCE J STANLEY JAMES R JR	0021	3	10	40.384		District	
10/24/2014 CE-06-06	0809001204	STOLTZFUS DAVID U STOLTZFUS PRISCILLA FISHER	0018	0010	53	129.381		District	
10/24/2014 CE-00-06	0805042003	MCNATT HARVEY F JR & LONG LINDA L & WALTER K JR	0018	0022	34	146.093		District	
10/24/2014 CE-99-05A	0809002502	ENGLAND KENNETH N & A ELAINE	0011	0016	241	5.930		District	
10/24/2014 CE-99-04Ac	0809002464	ENGLAND FARMS INC	0011	0017	8	81.466		District	
10/24/2014 CE-06-07	0809001204	STOLTZFUS DAVID U STOLTZFUS PRISCILLA FISHER	0018	0010	53	129.381		District	
12/17/2014	0802017199	OBENSHAIN FAMILY LLC	0043	21	8	94.073	\$0.00	ESLC-MET	DWL 3661/128
12/17/2014	0806002722	KING HENRY Z KING RACHEL K	0017	14	24	44.472	\$0.00	CLT-MET	DWL 3661/93
12/17/2014 COS	0804007794	WEST CREEK VILLAGE TOWNHOMES HOMEO	0021	18	175	0.140	\$0.00	Common Open Space	W-133
12/17/2014 COS	0804007794	WEST CREEK VILLAGE TOWNHOMES HOMEO	0021	18	175	1.370	\$0.00	Common Open Space	W-133
12/17/2014 COS	0804007794	WEST CREEK VILLAGE TOWNHOMES HOMEO	0021	18	175	0.530	\$0.00	Common Open Space	W-133
12/17/2014 COS	0804007794	WEST CREEK VILLAGE TOWNHOMES HOMEO	0021	18	175	0.070	\$0.00	Common Open Space	W-133
2/20/2015 CE-15-02	0804004868	DUDKEWITZ DAVID L DUDKEWITZ CHARLOTTE K	0014	21	26	120.830	<u>-</u>	District	DWL 3689/429
2/20/2015 CE-15-03	0809006109	POWELL JAMES EDWARD JR TRUSTEE POWELL MARILYN LOUISE HAUSER TRUS	0004	23	65	59.470	\$0.00	District	DWL 3689/423
6/22/2015	0805067367	STATE OF MARYLAND DEPARTMENT OF NATURAL RESOURCES	0037	11	463	4.820	125,000	State Lands	3741/ 257
7/14/2015	0805131073	CECIL COUNTY MARYLAND	0018	16	429	2.000	112,000	County & Town Lands	3753/9
7/29/2015 CE-15-04	0806053580	FLYING PLOW FARM	0010	14	256	56.000	112,000	District	DWL 3759/174
8/11/2015	0805006023	THE TOWN OF CHARLESTOWN	031G	11	194	5.209	\$434,500	County & Town Lands	3764-335
11/2/2015	0805138965	CHARLESTOWN CROSSING LLC	031G	0012	139	0.092	\$0.00	Common Open Space	3704 333
11/2/2015	0805138965	CHARLESTOWN CROSSING LLC	030F	0012	139	0.092	\$0.00	Common Open Space	
12/30/2015 CE-16-01	0802006413	QUIET ACRES FARM INC JOHN W LOLLER REVOCABLE TRUST	0053	0012	10	240.800	\$0.00	District	3829/331
12/30/2015	0804138827	CECIL COUNTY MARYLAND	0033	11	316A	26.598	\$0.00	County & Town Lands	3827/56
							· · · · · · · · · · · · · · · · · · ·	·	
6/22/2016	0805025346	CHESTNUT POINT ESTATES LLC	0035	16	200	8.137	0	Common Open Space	C-208, Chestnut Point Estates
6/29/2016	0806005780	FOSSETT WILLIAM D	0017	8	49	80.160	\$194,450	PDR	3912-108
7/15/2016 CE-15-01	0806000703	HARNISH JOHN L HARNISH MARCIA L	0016	12	10	120.500	\$197,025	PDR	3920-62
7/15/2016 CE-06-12	0806008518	HERZOG CHARLES H	0016	0012	291	20.410	\$30.226.50	PDR	3920-47
7/15/2016 CE-15-03	0809006109	POWELL JAMES EDWARD JR TRUSTEE POWELL MARILYN LOUISE HAUSER TRUS	0004	23	65	59.470	\$131,200	PDR	3920-54
7/15/2016 CE-16-06	0809000801	HEPBRON HARRY A & JANET A	0018	6	289	58.330	\$85,700	PDR	3920-39
7/15/2016 CE-16-03	0808002606	ECKMAN JEFFREY A ECKMAN ANNETTE E	0001	20	3	200.311	\$356,450	PDR	3920-29
8/5/2016 CE-16-05	0806008763	HAINES STEVEN CHARLES HAINES LINDSAY GRAHAM	0009	24	131	10.560	0	District	3934/476
9/1/2016 07-15-08	0809007040	REISLER J DAVID JR REISLER KELLY J	0012	1	1	123.588	\$471,750	MALPF Easement	3956_103
10/19/2016	OS		306	3	2125	0.088	\$0.00	Common Open Space	PC 1118/94
10/19/2016	0803018431	SUMMIT ONE LLC	027D	3	2125	0.102	\$0.00	Common Open Space	PC 1118/94
10/31/2016	0804029348	HAWLEY WILLIAM O JR HAWLEY ERIKA A	0013	0001	637	15.813		MALPF Easement	3991/421
10/31/2016 CE-06-10	0809019170	MCMILLAN JESSE J	0011		422	34.883		District	
10/31/2016 CE-06-11	0809019189	MCMILLAN JESSE J	0011	0004	423	33.514		District	
10/31/2016 CE-94-08A	0804002067	KNUTSEN ERIC L KNUTSEN MARY THERESA S	0013	0003	162	5.591		District	
11/22/2016 07-88-02 #1	0804011104	STOLTZFUS ELAM F STOLTZFUS LIZZIE F	0006	20	8	83.969		MALPF Easement	3991/429
11/22/2016 07-88-02 #2	0804011139	MACKIE FRANKLIN T MACKIE LEAH M	0013	1	1	53.573		MALPF Easement	3992/1
11/22/2016 07-88-02 #3	0804011090	STOLTZFUS JONAS B STOLTZFUS REBECCA B	0013	1	777	92.591		MALPF Easement	3991/468
11/22/2016 07-88-02 #4	0804011120	HARNISH R LAMAR HARNISH R LAVON	0006	20	42	147.331		MALPF Easement	3992/41
11/22/2016 COS	O S		64	2	3	0.860	\$0.00	Common Open Space	B-179
2/8/2017 07-98-03e	0801065270	CARPENTER ROY W & SUSAN K	0056	0015	35	123.216	\$156,128.70	MALPF Easement	4040/465
5/24/2017 07-91-04sub#2	0804005619	EWING ALBERT J - LIFE ESTATE EWING TERRI L - LIFE ESTATE	0012	0006	27	85.649	\$251,557.44	MALPF Easement	WLB 584-275
5/24/2017 07-91-04eSUB#1	0804005619	EWING ALBERT J - LIFE ESTATE EWING TERRI L - LIFE ESTATE	0012	0006	27	74.024	218926.56	MALPF Easement	CMN 4131/21
6/16/2017	0809024115	STOLTZFUS DAVID K STOLTZFUS MELINDA S	0005	14	232	2.000	0.00	Cecil Land Trust	4093/25
7/14/2017 CE-17-01	0805051169 & 0805068118	Balog, George & Barbara	19	15	61 & 487	94.594	0.00	District	4099/301
9/6/2017	0805138982	STATE OF MARYLAND TO THE USE OF THE DEPARTMENT OF NA	0046	8	26	177.420	995,000	State Lands	4128/381
9/7/2017	0802004356	THE STATE OF MARYLAND TO THE USE OF THE DEPARTMENT OF	0052	12	29	466.230	· · · · · · · · · · · · · · · · · · ·	State Lands	4101/224
12/14/2017	0802004321	CHATEAU BU-DE II LLC	0052	5	28	346.778	\$0.00	Maryland Environmental Trust	4175/47
12/14/2017 CE-86-03	0806000185	ALBECK FARMS INC	0011	0008	15	191.487	1	District	<u> </u>
2/12/2018 07-15-09	0809000739	BREWER RODNEY S BREWER REBECCA K	0005	15	83	71.138	\$205,470	MALPF Easement	4208/64
Z/1Z/ZU101U/-13-U3							-		
	0802139043	CECIL COUNTY MARYLAND	ดดรร	11	632	176 917	5957 <b>4</b> 75	County & Lown Lands	14220/163
3/15/2018	0802139043 0805139051	CECIL COUNTY MARYLAND WADMD PROPERTIES LLC	0038	11 17	632 408	126.917 443.463	\$952,425 \$0.00	County & Town Lands Private	4220/163 CMN 4227/345
	0802139043 0805139051 0802012731	CECIL COUNTY MARYLAND WADMD PROPERTIES LLC LOSTENS DAIRY LP	0038 0041 0048	11 17 7	632 408 6	126.917 443.463 414.529	\$0.00	Private  MALPF Easement	4220/163 CMN 4227/345 4235/430

-11		I	I	1		_			1	T
6/15/2018		0809138579	GIERBOLINI MANUEL G & LUZ I	0011	15	6	9.285		Common Open Space	Dorado Meadows, Phase 2 (D-38)
6/15/2018	COS	0809138579	GIERBOLINI MANUEL G & LUZ I	0011	15	6	2.692		Common Open Space	Dorado Meadows, Phase 2 (D-38)
8/15/2018		0809006001	CECIL COUNTY MARYLAND	0011	12	184	9.781	437,500	County & Town Lands	4286/186
8/15/2018		0809023534	CECIL COUNTY MARYLAND	0011	12	462	1.009	0	County & Town Lands	4286/186
9/1/2018			FAIR HILL RURAL LEGACY AREA				0.000		Fair Hill Rural Legacy Area	
9/21/2018		0803096599	MAYOR & COMMISSIONER OF THE TOWN O	033D	6	2406	45.570	250,000	County & Town Lands	4301/443
12/4/2018	CE-19-01	0802012820	LOSTENS DAIRY LP		8, 24, 13, &	483	581.822	\$0.00	District	CMN 4332/408
12/6/2018		0809000496	LONG GREEN FARMS INC	0011		10	553.891	\$1,606,230.00	Rural Legacy	CMN 4344/219
12/17/2018		0809005595	MOORE DONALD T MOORE DEBORAH	0012	3	90	19.500	\$58,000	Cecil Land Trust	CMN 4343/164
12/17/2018		0804010973	MASON ALAN S MASON PAMELA A	0012	12	34	9.800	\$31,000	Cecil Land Trust	CMN 4343/190
2/5/2019		0809138579	GIERBOLINI MANUEL G & LUZ I	0011	15	6	6.743	0	Common Open Space	Dorado Meadows, Phase 3
4/24/2019	CE-19-03	0805055733	KING LEON	0019	16	186	101.409	0	District	CMN 4393/386
5/16/2019		0805136237	CHARLESTOWN CROSSING LLC	031D	12	140	15.353	\$0.00	Common Open Space	Charlestown Crossing, Phase 2
7/29/2019		0806008585	HORST LEONARD S & SUSAN Z & HORST VERNON S & SHARON B	0017	12	11	205.854	\$700,000	Rural Legacy	
11/8/2019	COS	0805139260	1 PH PROPERTIES LLC	31C	2	235	10.776	\$0.00	Common Open Space	PC 1121/2
12/11/2019	COS	cos		31C	2	235	2.882	\$0.00	Common Open Space	PC 1121/18
12/11/2019	COS	cos		31C	2	235	3.606	\$0.00	Common Open Space	PC 1121/18
12/17/2019		0805138263	FIRST MARYLAND HOLDING CO IV LLC	0031	22	1265	0.667	\$0.00	Common Open Space	C-219
1/8/2020			Harvest Crescent Rural Legacy Area				20415.662	•	Sassafras River Rural Legacy Area	new Harvest Crescent Rural Legacy Area
1/14/2020		0806000533	HARTLAND HOLDINGS LLC	0010	24	35	84.529	\$301,472.73	Rural Legacy	CMN 4547/293
6/4/2020		0809007962	ALBECK FARMS INC	0011	9	37	123.920	373,200	Rural Legacy	CMN 4619/195
6/29/2020		0801015842	314 GROVE NECK ROAD LLC	0061	11	12	441.195	2,800,000	Rural Legacy	CMN 4634/440
7/20/2020	CF-20-02		MCKEOWN FAMILY LLC	38	8	511 & 532		N/A	District	CE-20-02
8/24/2020	CL 20 02	OS	INICKEOWIN FAMILE LEC	31	22	667	2.060	\$0.00	Common Open Space	CL 20 02
8/24/2020		OS		31	22	667	0.698	\$0.00	Common Open Space	
8/24/2020		OS OS		31	22	667	1.980	\$0.00	Common Open Space	
	07.10.01		AMAJOR FARMS I.I.C		0008	007		· · · · · · · · · · · · · · · · · · ·		07.10.01
9/29/2020		0802013185	MAJOR FARMS LLC	0048	0008	124	115.737	\$659,250	MALPF Easement	07-19-01
10/14/2020		COS	DURCH PORERT E DURCH PORERTA A	20		131	1.250	\$0.00	Common Open Space	CM 474 C / 42 C
10/15/2020		0806004962	DURGIN ROBERT F DURGIN ROBERTA A	011D	3	24	102.985	\$430,426.08	MALPF Easement	CMN 4716/439
10/23/2020		0805030773	STATE OF MARYLAND	0037	8	22	31.700	\$250,000	State Lands	CMN 4711/277
11/12/2020	CE-21-01	0801005685	BYERLY DARRELL O BYERLY EVA J	58	16, 22	13, 73, 62		0	District	CMN 4724-127
11/24/2020		0805052025	LARSON'S INVESTMENTS LTD	19	13	195	1.058	0	Common Open Space	
12/3/2020		COS		31C	4	1355	0.082	\$0.00	Common Open Space	
12/3/2020		COS		31C	4	1355	0.066	\$0.00	Common Open Space	
12/3/2020		COS		31C	4	1355	0.032	\$0.00	Common Open Space	
12/3/2020	COS	cos		31C	4	1355	5.004	\$0.00	Common Open Space	
12/22/2020		0809000380	BARE MAYNARD E & TERRILL KEITH & MITCHELL NORMA SUE & ETALS	19	8	112	159.106	\$548,660	Rural Legacy	CMN 4761/2
1/28/2021		0807010338	REHERT ISAAC B	22F	13	8	58.500	\$0.00	Cecil Land Trust	CMN 4862/236
3/23/2021	CE-88-06	0804012690	MCCLEARY DAIRIES PARTNERSHIP	13	9	6, 171, 28	3 102.679	361,620	Rural Legacy	CMN 4838/365
4/19/2021	07-20-16	0802010747	HOWARD JENNELEE W & HOWARD FRANK T ETAL	42	18	3	235.519	\$756,061.00	MALPF Easement	CMN 4889/43
4/29/2021	COS	0807139514	GWR PERRYVILLE LLC	029E	11	70	5.360	\$0.00	Common Open Space	PC 1122/40
5/13/2021		0806012035	MEULENBERG ENTERPRISES, LLC	18	8	10	53.660	230175	Private	CMN 4971/291
5/28/2021		0803007421	PINES AT CHERRY HILL HOMEOWNERS AS	0020		906	1.215	\$0.00	Common Open Space	OPEN SPACE -1.215ACRE
5/28/2021		0803121135	PINES AT CHERRY HILL HOMEOWNERS AS	0020		906	4.619	\$0.00	Common Open Space	OPEN SPACE -4.619ACRE
6/2/2021		COS	RIDGELY FOREST, SECTION V	251	4	235	14.087	\$0.00	Common Open Space	OPEN SPACE -14.087 ACRE
6/16/2021		0805052300	STATE OF MARYLAND	0041	3	171	13.420	\$144,000	State Lands	CMN 4913/287
8/12/2021		OS	NORTH EAST DEVELOPERS LLC	31	22	1326	0.216	\$0.00	Common Open Space	OPEN SPACE - 0.216 A
8/16/2021		0801016881	MARYLAND STATE OF DEPT OF NATURAL RESOURCES	0060	8	5	241.170	\$2,280,000	State Lands	CMN 4955/412
8/19/2021		0805099021	FIRST MARYLAND HOLDING CO IV LLC	31	22	1265	5.629	\$0.00	Common Open Space	OPEN SPACE - 5.629 A
9/21/2021		0805139735	WORF LLC	31C	5	235	6.549	\$0.00	Common Open Space	5. E. SI MCE 3.023 A
2/7/2022		0808003432	UMH MD CINNAMON WOODS LLC	8	24	87	0.089	\$0.00	Common Open Space	
		0808003432		0				\$0.00		
2/7/2022			UMH MD CINNAMON WOODS LLC	ŏ	24	87	0.096		Common Open Space	+
2/7/2022		0808003432	UMH MD CINNAMON WOODS LLC	8	24	87	0.147	\$0.00	Common Open Space	+
2/7/2022		0808003432	UMH MD CINNAMON WOODS LLC	8	24	87	0.179	\$0.00	Common Open Space	<del> </del>
2/7/2022		0808003432	UMH MD CINNAMON WOODS LLC	8	24	87	1.100	\$0.00	Common Open Space	
2/7/2022		0808003432	UMH MD CINNAMON WOODS LLC	8	24	87	0.134	\$0.00	Common Open Space	
2/7/2022	COS	0808003432	UMH MD CINNAMON WOODS LLC	8	24	87	1.750	\$0.00	Common Open Space	
2/18/2022		cos	WORF LLC	251	5	235	0.374	\$0.00	Common Open Space	

2/18/2022	COS	COS	WORF LLC	251	5	235	0.722	\$0.00	Common Open Space	
2/18/2022	COS	COS	WORF LLC	251	5	235	0.196	\$0.00	Common Open Space	
2/18/2022	COS	COS	WORF LLC	251	5	235	0.894	\$0.00	Common Open Space	
5/25/2022	07-21-11	0802028611	RANDALIA FARMS LLC	42	18	3	175.599	697,291	MALPF Easement	CMN 5209/335
7/21/2022	COS	COS	FIRST LAND HOLDING I, LLC	25	13	56	0.084	\$0.00	Common Open Space	
7/21/2022	COS	COS	FIRST LAND HOLDING I, LLC	25	13	56	2.900	\$0.00	Common Open Space	
9/10/2022	COS	0805139148	WORF LLC	31	5	235	0.512	\$0.00	Common Open Space	
9/10/2022	COS	0805139148	WORF LLC	31	5	235	0.237	\$0.00	Common Open Space	
9/10/2022	COS	0805139148	WORF LLC	31	5	235	0.109	\$0.00	Common Open Space	
9/10/2022	COS	0805139148	WORF LLC	31	5	235	9.228	\$0.00	Common Open Space	
9/27/2022		0809000151	ALBECK FARMS INC	11	12	118	24.410	902,727	Cecil Land Trust	CMN 5242/250
9/27/2022		0809020136	ALBECK FARMS INC	11	12	437	13.970	902,727	Cecil Land Trust	CMN 5242/250
9/27/2022		0806000185	ALBECK FARMS INC	11	12	15	153.871	902,727	Cecil Land Trust	CMN 5242/250
9/27/2022		0809009140	ALBECK FARMS INC	11	12	325	14.220	902,727	Cecil Land Trust	CMN 5242/250
9/27/2022		0809010033	ALBECK FARMS INC	11	12	336	29.510	902,727	Cecil Land Trust	CMN 5242/250
02000601	COS	0805133270	RHODES MOUNTAIN ESTATES HOMEOWNERS	0036		153	4.779	\$0.00	Common Open Space	R-70
02000601	COS	0808138558	CLOVER MEADOWS LLC	0009		295	20.660	\$0.00	Common Open Space	C-204
02000601	COS	0808007284	ROARK JERRY D ROARK ELAINE P	0009	8	366	1.596	\$0.00	Common Open Space	P-111
18991230	CE-03-01	0808005095	STEARNS CLIFFORD B & DUPONT ELISE S	0009	21	281	102.141		District	
18991230			United States of America				38.161		Federal	
18991230		0803057496	COUNTY COMMISSIONERS OF CECIL COUN	033A	6	2201	0.937	Unknown	County & Town Lands	1-257
18991230	CE-20-01	0809001719	CREEGER WILLIAM S SR CREEGER WANDA S	0011	9	155	96.908		District	4514/78
18991230		Unknown	THE MAYOR AND COUNCIL OF THE TOWN OF CHESAPEAKE CITY	200	0	358	1.942	Unknown	County & Town Lands	Unknown
18991230						· · · · · · · · · · · · · · · · · · ·	0.000		Common Open Space	