The Urban Tree Canopy Project

Maryland Department of Natural Resources



Larry Hogan

Boyd K. Rutherford

Mark J. Belton

Governor

Lt. Governor

Secretary

Phone: 410-260-8531

Maryland Department of Natural Resources-Forest Service

Urban and Community Forestry Program
580 Taylor Avenue, E-1
Annapolis, MD 21401

Internet: http://www.dnr.maryland.gov

Chesapeake Bay



Chesapeake Bay Program

- Began 1983
- #1 Priority: restoration of living resources
 - Finfish
 - Shellfish
 - Grasses

1987 Agreement

- By 2000: 40% nutrient reduction to the Bay
 - Reduce N by 40%
 - Reduce P by 40%
- Both N and P declined significantly, but short of established goals

Bay uniqueness

Waterbody / Watershed	Land (km.²)		O Water (km.³)	
Chesapeake Bay	2,743	to	1	
Gulf of Finland	382	to	1	
Great Lakes	120	to	1	
Baltic Sea	79	to	1	
Hudson Bay	25	to	1	
Mediterranean Sea	3	to	1	

Riparian Forest Buffer Goals

- 1996: Push on RFBs as part of Bay strategy
 - Target: 2,010 miles of forest buffers by the year 2010.
 - > 2,870 miles of riparian buffers established by August 2003
 - Early success led to expansion of buffer goal, including addition of UTC goals.

Water processing in urban areas

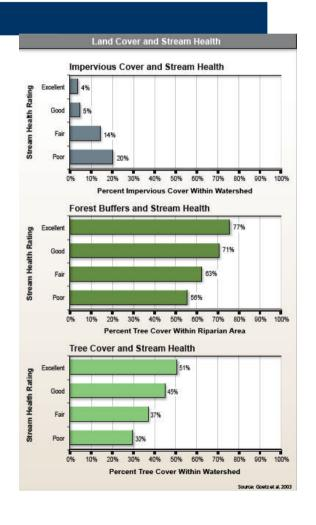
Evapotranspiration Surface Runoff Runoff Before Construction Local Hydrologic Cycle Evapotranspiration Evapotranspiration Evapotranspiration After Construction

Must address land use/land cover

- LAND USE strategies in place
 - Planning and zoning, Critical Area, Forest Conservation. Etc.
- No comprehensive LAND COVER strategy in place, particularly to mitigate "improved" land / imperviousness.

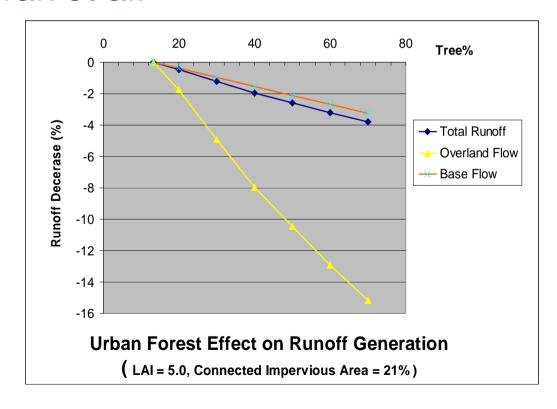
Canopy Cover and Water Quality

- Goetz et al. 2003; Tree cover, impervious surfaces, and riparian buffer analyses
 - Stream health steadily declines as the impervious cover increases and watershed tree cover and riparian buffer tree cover decrease.



UTC and Water Quality

Nowak et al.



Urban Tree Canopy goals

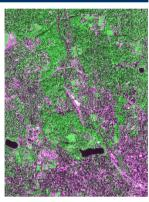
- Developed to address unique urban needs
- Environmental leadership opportunity in the place where most Marylanders (86%) live – urban areas.
- Protocols used for Bay UTC effort based on methods developed for Baltimore; helped form basis for UTC goal


Urban Tree Canopy (UTC)

- What is it?
 - Urban tree canopy is the layer of leaves, branches, and stems of trees that cover the ground when viewed from above.
 - Top down look how much is covered by UTC?

UTC methods

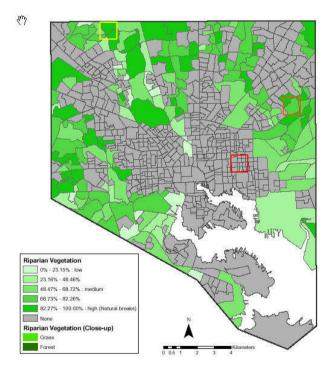
- Imagery: 4-meter multi-spectral to 1meter resolution remote sensing data.
- Binary classification: Veg / Non-Veg
 - Vegetation mask from the NIR-to-Red, (Band4:Band3) ratio image.
- Binary classification: Tree / Non-Tree
 - Texture analysis of the ratioed image to separate tree canopy from vegetation pixels.





UTC Methods continued

- Tree and vegetation masks combined with Maryland Property View parcel data.
- Per parcel tree and vegetation statistics generated and aggregated up to Census block, tract, neighborhood, FOS type, etc.





CBP DIRECTIVE NO. 03-01

- EXPANDED RIPARIAN FOREST BUFFER GOALS
 - WE FURTHER RECOGNIZE THAT URBAN TREE CANOPY COVER offers stormwater control and water quality benefits for municipalities in the Chesapeake Bay watershed and can extend many riparian forest buffer functions to urban settings.

Expanded Bay Riparian Goal

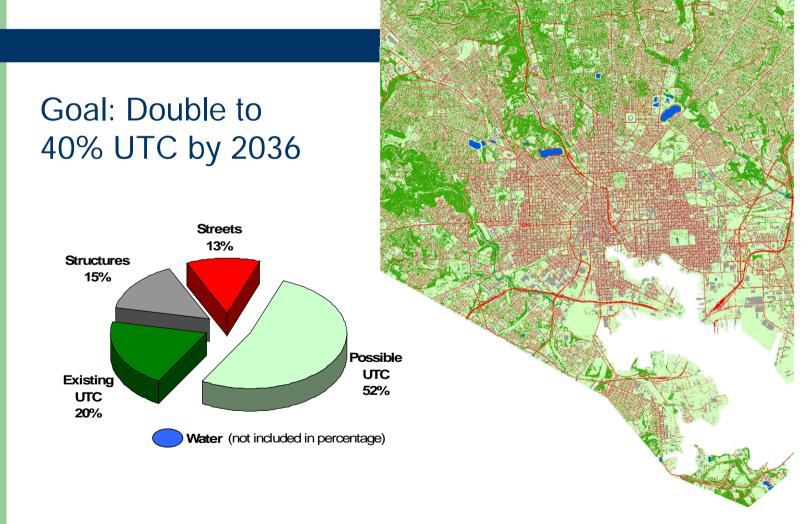
- By 2010, work with at least 5 local jurisdictions and communities in each state to...adopt a local goal to increase urban tree canopy cover
- Encourage increases in the amount of tree canopy in all urban and suburban areas by promoting the adoption of tree canopy goals as a tool for communities in watershed planning.







Current Situation - Baltimore






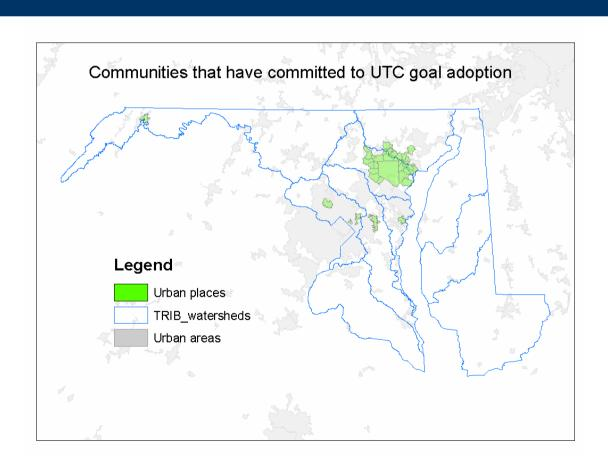




Current Situation - Annapolis



UTC participation to date



Other applications

Clean Air Act

- Center for Chesapeake Communities is currently working with MDE, DNR, USFS, and UMD to model the air quality benefit of UTC in Baltimore and Washington.
- State of Chesapeake Forests Report:
 Use tree canopies to protect public
 health by incorporating forest benefits
 in air quality attainment strategies.
- MDE is planning to use UTC as a voluntary, emerging measure in the 2007 SIP for ozone non-attainment under the new 8-hour standard.

Emissions Filtered	Urban Forest Removes Pollution Equivalent to the Emissions of				
Pollutant	Automobiles	Single Family Homes			
Particulate Matter (10 microns)	315,200	30,400			
Sulfur Dioxide	82,400	1,400			
Carbon	9,700	49,000			
Nitrogen Dioxide	3,500	2,300			
Carbon Monoxide	78	300			

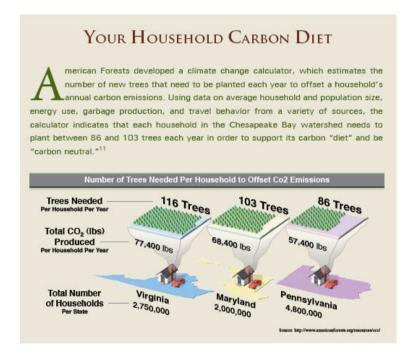
RGGI Regional Gr

Regional Greenhouse Gas Initiative An Initiative of the Northeast & Mid-Atlantic States of the U.S.



RGGI

- Regional Greenhouse Gas Initiative. Nine states in the Northeast US planning to launch market by 2009.
 Would cut power plant emissions of global warming gases by 10% by 2020.
- UTC framework may be able to provide accounting structure for using trees in carbon trading scheme.



Urban area and tree cover in NE US

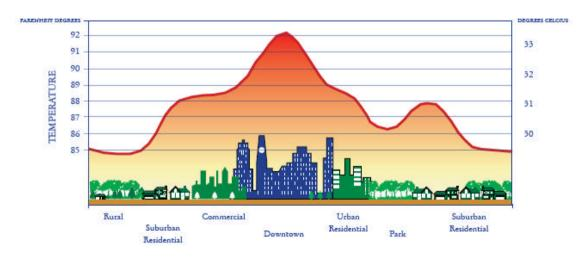
Table 10. Urban area, percent tree cover, and estimated carbon stock and sequestration, by state, Northeast.

State	Urban Area	Portion of state	Urban tree cover	Carbon stock	Carbon density	Ann Seques	
	km²	Per	cent	TgC	t/ha	t/ha/yr	t/ac/yr
Connecticut	4,085	28.5	21.8	8.24	20.2	0.7	0.28
Delaware	566	8.8	46.3	2.42	42.8	1.4	0.57
Maine	2,887	3.1	47.7	12.74	44.1	1.4	0.57
Maryland	4,525	14.1	40.1	16.78	37.1	1.2	0.49
Massachusetts	6,893	25.2	25.3	16.13	23.4	0.8	0.32
New Hampshire	1,678	6.9	49.1	7.62	45.4	1.5	0.61
New Jersey	6,916	30.6	41.4	26.49	38.3	1.2	0.49
New York	10,127	7.2	26.3	24.64	24.3	0.8	0.32
Pennsylvania	8,363	7.0	34.4	26.61	31.8	1.0	0.40
Rhode Island	926	23.2	8.9	0.76	8.2	0.3	0.12
Vermont	416	1.7	36.0	1.39	33.3	1.1	0.45
Region	47,382	10.0		143.82	30.4		

Source: Nowak and Crane (2002)

Heat Island mitigation

Urban Heat Island Profile





Story Date: 30/3/2007

California Being Warmed by Urbanization



LOS ANGELES - Average temperatures across California rose slightly from 1950 to 2000, with the greatest warming coming in the state's big cities and mostly caused by urbanization -- not greenhouse gases -- authors of a study released on Wednesday said.

The Urban Tree Canopy Project

Maryland Department of Natural Resources