Chesapeake and Atlantic Coastal Bays Critical Area Training Day 5

Comprehensive Reviews

April 27, 2023



Overview

- Process for Updating Local Critical Area Ordinances
- Required Components
- Alternative Standards
- Q&A with Dianne Klair, City of Havre de Grace

Natural Resources Article 8-1809(g)




- "Each local jurisdiction shall review its entire program and propose any necessary amendments to its entire program."
- Includes amendments to local zoning maps
- Required at least every six years





Submittal Requirements

- Statement certifying the comprehensive review has been completed.
- Requests for program amendments or refinements to be considered.
- Updated Resource Inventory.
- Statement quantifying acreages within each land classification, the growth allocation used, and the growth allocation remaining.





DORCHESTER COUNTY

PLANNING & ZONING OFFICE 501 Court Lane, Room 111 P.O. Box 107 Cambridge, Maryland 21613 Steve Dodd, Director Rodney Banks, Asst. Director 410-228-3234 office 410-228-1563 facsimile

May 9, 2017

Ms. Charlotte Shearin Critical Area Commission 1804 West Street, Suite 100 Annapolis, MD 21401

Dear Ms. Shearin,

On May 2, 2017 during a scheduled public hearing the Dorchester County Council adopted the enclosed bill, No. 2017-3. This bill was an update to the County's Critical Area Program Ordinance and unified the program into Chapter 68 of the County Code. The County request that the bill be taken up for approval by the Critical Area Commission at its earliest available meeting. The County is aware that this update is not law until it is approved by the Commission.

Regards,

Brian Soper

Environmental Planner

Encl: (1)

CC: File Dorchester Planning and Zoning





TOWN OF NORTH BEACH

"The Jewel of the Chesapeake Bay" 8916 CHESAPEAKE AVENUE P.O. BOX 99

NORTH BEACH, MARYLAND 20714 Phone: 301.855.6681 or 410.257.9618 Fax: 301.855.0113

Mark R. Frazer, Mayor

October 16, 2017

Critical Area Commission for the Chesapeake & Atlantic Coastal Bays 1804 West Street, Suite 100 Annapolis, MD

Re:

Town of North Beach Critical Area Map

Update

Dear Chairman Deegan:


The Town of North Beach Mayor and Council passed Ordinance 17-12; An Ordinance of the Mayor and Council of the Town of North Beach to approve the Town of North Beach Summary Draft Critical Area Map provided by the Department of Natural Resources and the Critical Area Commission. This ordinance was passed on September 14, 2017. A copy is enclosed.

At this time, the Town is requesting the map is processed as a refinement at the Commission's next meeting.

If you have any additional questions please feel free to contact me.

Sincerely,

Stacy Wilkerson, Town Clerk Town of North Beach





Natural Resources Inventory Update

- COMAR 27.01.10.A
- Work with DNR to identify any updates to the location of Rare, Threatened, and Endangered Species
- Coordinate with Claudia Jones, Science Advisor
- Include reference to updated Data Sources in Comp Review





Acreages

- Acreage totals for RCA, LDA, and IDA
 - Can be calculated using updated Critical Area Maps
- Growth Allocation Acreages
 - Total Amount
 - Total Used
 - Total Remaining
 - Coordinate with Critical Area staff (Michael Grassmann) to update Growth Allocation Records

Version 2022

Model Ordinance

- Updated in 2022
- Reach out to your CAC staff contact if you have questions




MUNICIPAL MODEL CRITICAL AREA ORDINANCE

PART	1. IMPLEMENTATION OF THE CRITICAL AREA PROGRAM PURPOSE AND GOALS	1
Α.	GOALS.	1
В.	[MUNICIPALITY'S] CRITICAL AREA PROGRAM	1
C.	RESPONSIBILITIES.	
D.	CRITICAL AREA OVERLAY DISTRICT MAP.	2
PAR	T 2. DEVELOPMENT STANDARDS IN THE CRITICAL AREA	3
A.	GENERAL REQUIREMENTS IN ALL CRITICAL AREA OVERLAY ZONES	3
В.	INTENSELY DEVELOPED AREAS.	9
C.	LIMITED DEVELOPMENT AREAS.	10
D.	RESOURCE CONSERVATION AREAS.	14
PART	3. THE BUFFER.	17
A.	APPLICABILITY & DELINEATION.	17
В.	DEVELOPMENT ACTIVITIES IN THE BUFFER.	18
C.	BUFFER ESTABLISHMENT	1 9
D.	MITIGATION FOR IMPACTS TO THE BUFFER.	21
E.	BUFFER PLANTING STANDARDS.	
F.	REQUIRED SUBMITTAL OF BUFFER MANAGEMENT PLANS	
G.	FEE-IN-LIEU OF BUFFER MITIGATION.	23
PART	4. MODIFIED BUFFER AREA (MBA).	24
A.	APPLICABILITY	24
В.	DEVELOPMENT AND REDEVELOPMENT STANDARDS	24
PART	5. OTHER HABITAT PROTECTION AREAS.	26
A.	IDENTIFICATION.	26
В.	STANDARDS.	27
PART	6. WATER DEPENDENT FACILITIES.	28
A.	APPLICABILITY	28
В.	GENERAL CRITERIA.	
C.	GENERAL REQUIREMENTS FOR THE LOCATION OF WATER-DEPENDENT FACILITIES OR ACTIVITIES	30
D.	INDUSTRIAL AND PORT-RELATED FACILITIES.	31
E.	COMMERCIAL MARINAS AND OTHER WATER-DEPENDENT COMMERCIAL MARITIME FACILITIES AND	
ACT	TIVITIES	31



Flexible Provisions



Jurisdictions can create local provisions that are "at least as effective" as the Commission's Laws and Regulations, for example:

- Growth Allocation non-adjacency standards
- Buffer provisions (Parent Parcel Language)
- RCA Uses
- Fee in Lieu
- Climate Resiliency



Collaboration

- Reach out to Commission staff early and often.
- Available to meet and discuss process and provisions.
- Available to meet and discuss with Town Commissioners/Council.
- Can review draft documents and discuss flexible alternative provisions.





Q&A with Dianne Klair, City of Havre de Grace

See you next time!

Thank you!