

Maryland Forest Service

Wildland Fire Program

2022 Annual Wildland Fire Report

<u>Contact:</u> Chris Robertson State Fire Supervisor 580 Taylor Avenue, E-1 Annapolis, MD 21401 410-260-8503



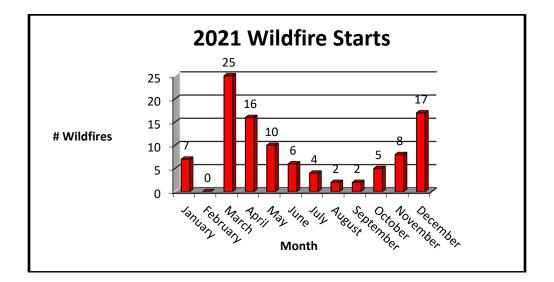
1. Area/Region: USDA FS (Region 9) SPF		2. State: Maryland	3. Calendar Year: 2022	
4. Program: Cooperative Fire Protection		5. Source: Maryland Forest Service		
ITEM (a)	LINE (b)	NUMBER (c)	ACRES (d)	
6. Protective status: a. TOTAL ACREAGE PROTECTED	1		3,200,000	
7. Wildfires and acres burned by causes;				
a. Lightning	2	7	240.6	
b. Campfire	3	7	14.8	
c. Smoking	4	4	4.3	
d. Debris burning	5	55	95.7	
e. Arson	6	18	2715.1	
f. Equipment Use	7	15	26.8	
g. Railroads	8	3	4.1	
h. Children	9	2	0.2	
i. Miscellaneous	10	13	20.3	
j. TOTAL (add lines 7a through 7i)	11	124	3121.9	
8. Wildfire and acres burned by size class				
a. Class A - 0.25 acres or less	12	33	4.4	
b. Class B - 0.26 to 9 acres	13	82	131.5	
c. Class C - 10 to 99 acres	14	5	96.0	
d. Class D - 100 to 299 acres	15	2	440.0	
e. Class E - 300 to 999 acres	16	1	450.0	
f. Class F - 1000 to 4999 acres	17	1	2000.0	
g. Class G - 5000 acres or more	18	0	0	
h. TOTAL (add lines 8a through 8g)	19	124	3121.9	

Г

FS-3100-8 (6/90)

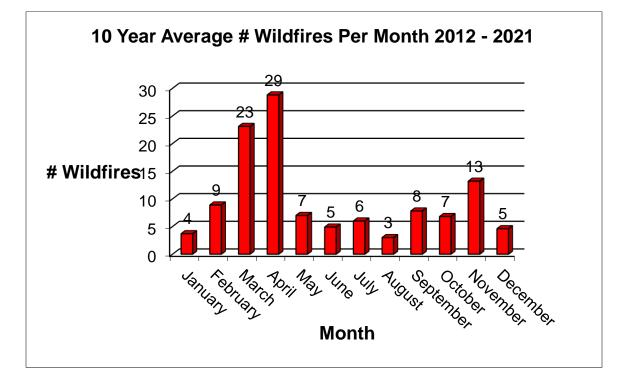
2022 Wildfires by Month

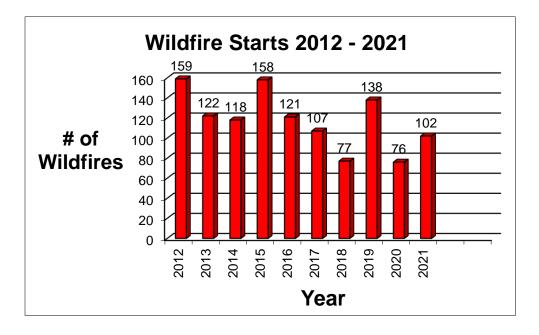
	2022		
Month	# Fires	Ac Burned	
January	3	5.3	
February	14	2671.2	
March	34	65.3	
April	26	96	
Мау	3	1.8	
June	6	1.7	
July	2	0.5	
August	9	245.6	
September	6	10.0	
October	3	3.0	
November	18	21.5	
December	0	0	
Grand Totals	124	3121.9	



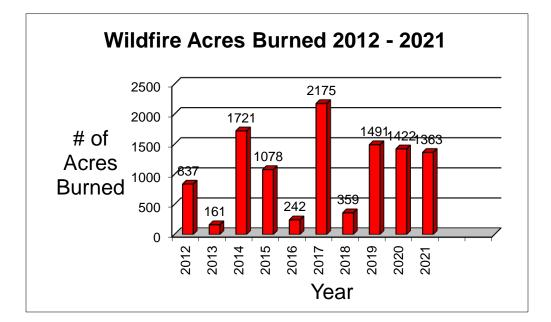
5 Year Average # Wildfires Per Month 2017 - 2021 25 21 18 20 15 11 **# Wildfires** 9 10 6 6 5 0 Rebruary September January OCTOBER August JUJ March II May Une ^{Cennber} nber Month

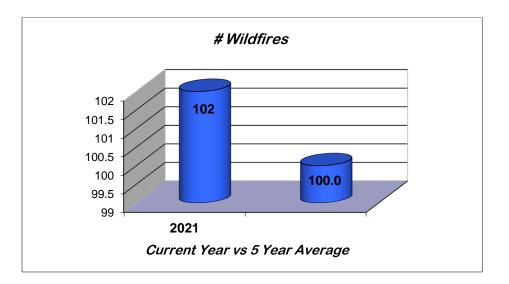




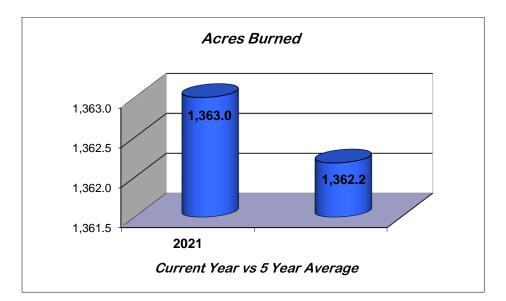


Fire Starts & Acres Burned 2012 – 2021

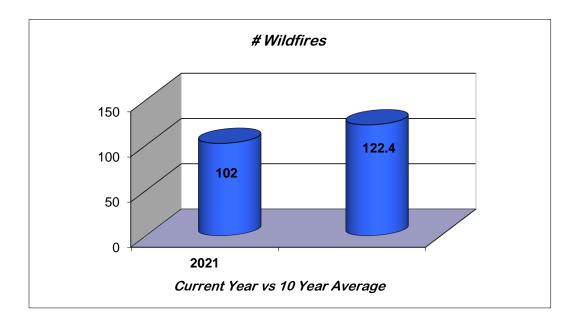


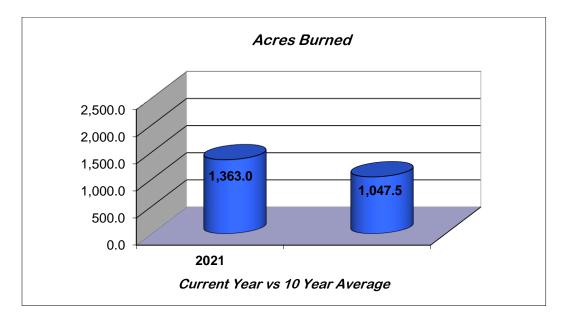


Current Year vs. 5 Year Average

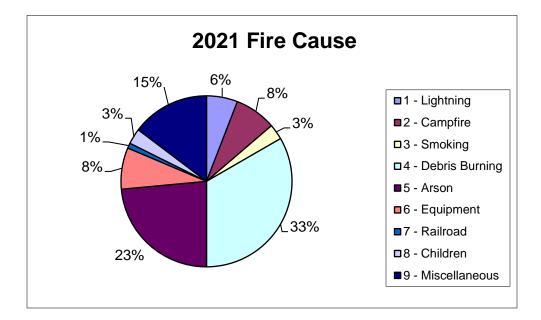


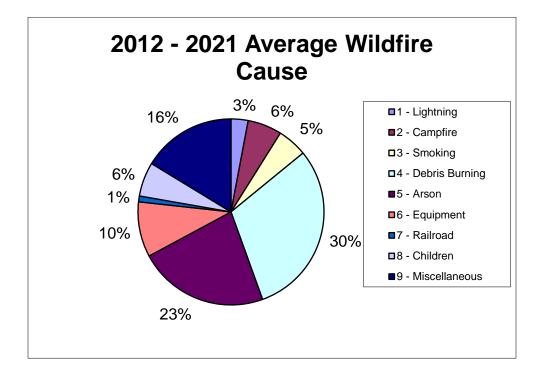
Current Year vs. 10 Year Average





Wildfire Cause

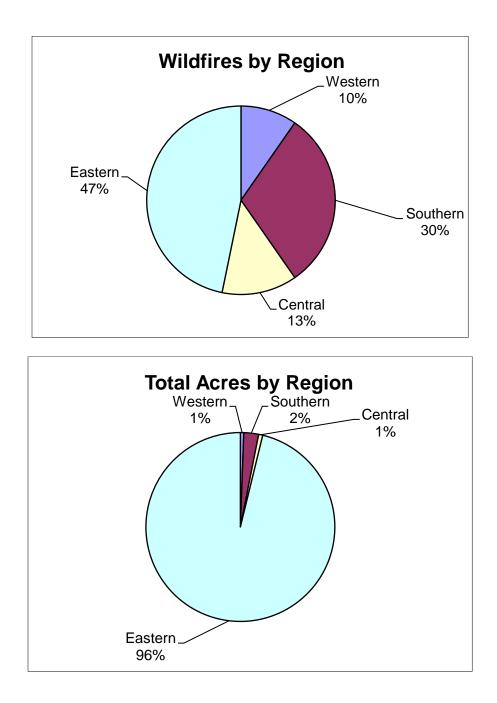


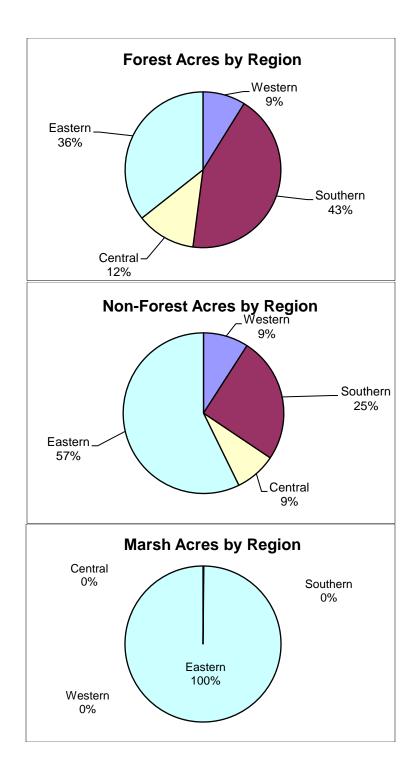


2022 Regional Statistics

# Fires	Acres Burned
12	18.2
38	78.9
16	21.9
	3002.9
	3121.9
	12

ACRES BURNED BY REGION				
Region	Forest	Marsh	Non- Forest	Total
Western	11.1	0.0	7.1	18.2
Southern	54.2	5.0	19.7	78.9
Central	15.4	0.0	6.5	21.9
Eastern	44.7	2913.6	44.6	3002.9
Totals	125.4	2918.6	77.9	3121.9





Maryland Forest Service & Cooperators 2022 Prescribed Burns by Region

Region	# Prescribed Fires	Acres Burned
Western	28	759.1
Southern	3	13.7
Central	6	126.3
Eastern	61	8211.7
		-
Totals	98	9110.8

2022 Wildfire Statistics for Wildfire Response by the Department of Natural Resources - Maryland Forest Service

This report does not include all wildfire statistics for the State of Maryland. Statewide statistics are reported by the State Fire Marshal in the Maryland Fire Incident Reporting System (MFIRS)



Wes Moore, Governor Aruna Miller, Lt. Governor



Josh Kurtz, Secretary David Goshorn, Deputy Secretary Philip R. Hager, Assistant Secretary



Kenneth Jolly, Director/State Forester Chris Robertson, State Fire Supervisor

dnr.maryland.gov

Toll free in Maryland: 877-620-8367 | Out of state call: 410-260-8100 | TTY Users call via the MD Relay 711

The facilities and services of the Maryland Department of Natural Resources are available to all without regard to race, color, religion, sex, sexual orientation, age, national origin or physical or mental disability. This document is available in alternative format upon request.

Publication # DNR 02-011122-298