

### **Coast Smart Guidelines and Implementation** Water and Wastewater Projects

Walid Saffouri, P.E., Program Administrator Engineering and Capital Projects Program

February 28, 2024



### Examples of Water and Wastewater Structures

- 1. Administration building in a treatment plant
- 2. Storage facility
- 3. Chemical storage tank
- 4. Water storage tank if not elevated
- 5. Pumping Station or other equipment housing
- 6. Generator, electrical panel



- 1. Siting outside CS-CRAB
- 2. Categorical Exception
- 3. Waiver



We encourage the use of the State Comprehensive Flood Management Grant (CFMG) funds to relocate systems out of CS-CRAB. Example projects:

- Windmill Pumping Station (Easton, Talbot County)
- Hancock WWTP (Washington County)
- Middletown West WWTP (Frederick County)

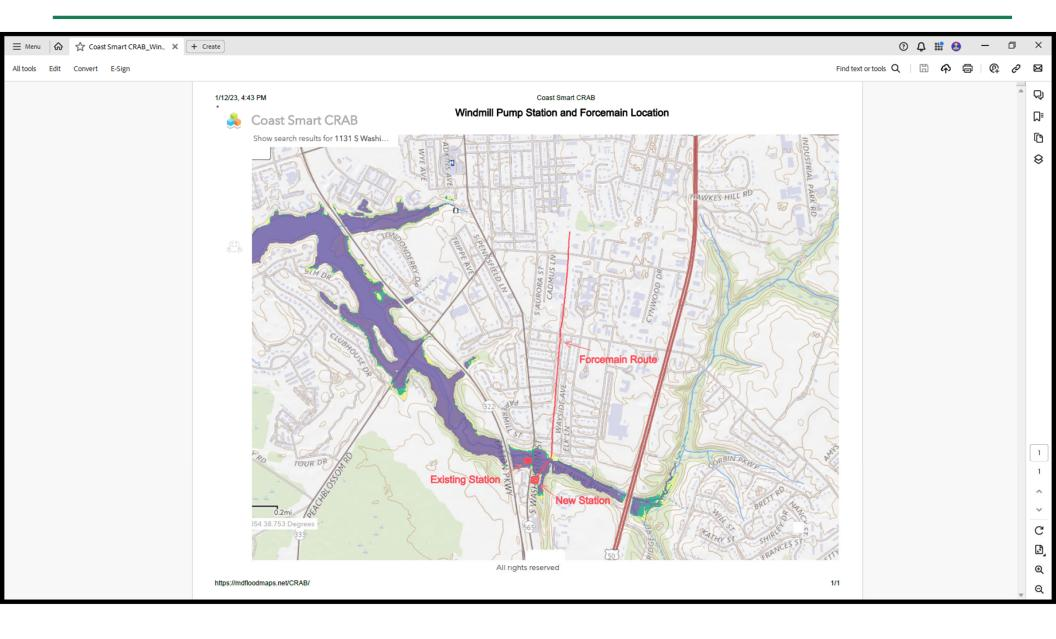


Windmill Pumping Station (Easton, Talbot County)

- The project is to relocate the existing pumping station out the CS-CRAB area.
- Funding: \$1.9 million CFMG+ \$1.2 million SRF Loan
  + \$1.2 million SRF Loan Forgiveness + \$2.7 million
  local funds = \$7 million total.
- Project Status: Desing was completed and ready to go to construction soon.



# Windmill Pumping Station Relocation





# **Existing Windmill Pumping Station**

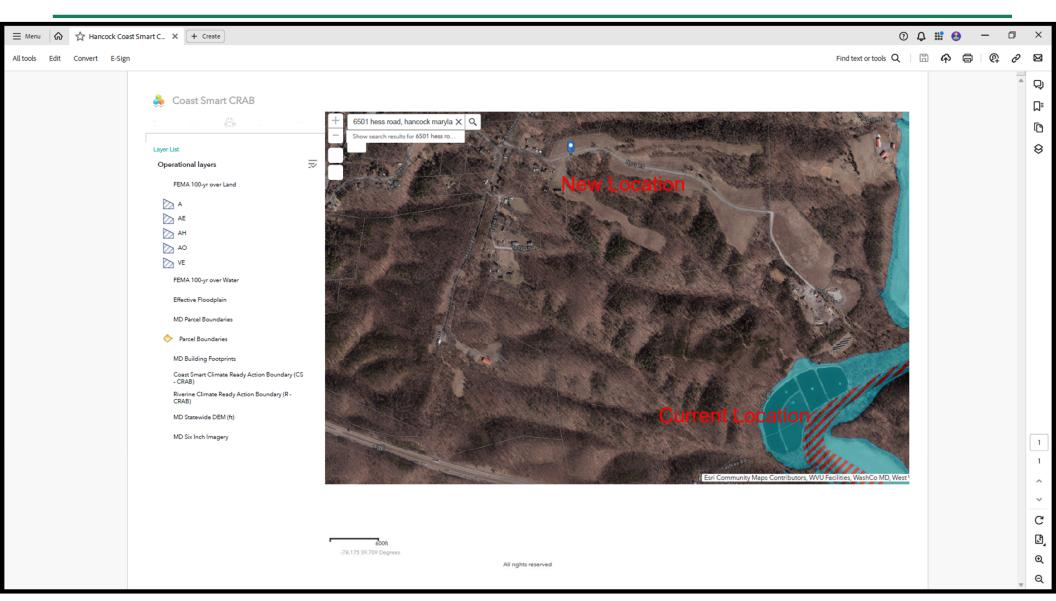
Google



Les Merer

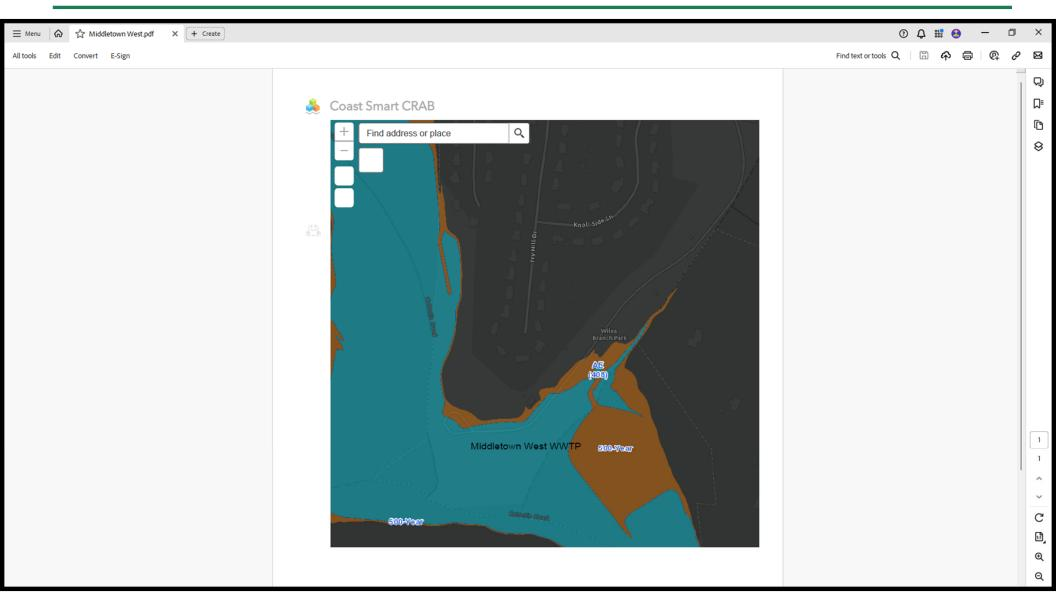


#### Hancock WWTP Relocation (In Planning)





#### Middletown West WWTP Current Location (In Planning)





# Possible Categorical Exceptions for Water and Wastewater

- Water Dependent Uses: Structures associated with drinking water intakes or wastewater outfalls.
- Historic Structures
- Temporary Structures



- Smith Island (Ewell) WWTP, Somerset County
- Cove Street Pumping Station, Crisfield, Somerset County
- Robberset Pumping Station, Crisfield, Somerset County

New or replaced structures were elevated at least three feet above the current 100-year floodplain.



## Crisfield CS-CRAB Map

E Menu A AMPS CS-CRAB Cris (1-2_ X + Create	0 Q 🏥 😝 —	o ×
All tools Edit Convert E-Sign	Find text or tools 🔍 🛛 🛱 🏟 🖗	∂ ⊠
		Ð



Cove Street and Ruberset Pumping Stations (Crisfield, Somerset County)

- The projects involve the replacement of two aging pumping stations.
- Structures (generators and fuel tanks) will be elevated three feet above the current 100-year floodplains.
- The top of the wet wells, which contain the submersible pumps, will be extended 3 feet above the current 100-year floodplains.
- Cost is approximately \$3 million fully funded by MDE SRF loan and loan forgiveness, and USDA grant and loan.
- Status: Under Design



# Smith Island CS-CRAB Map

$\equiv$ Menu $\land$ $\checkmark$ MAPS CS-CRAB Sm Isld_ ×	+ Create	0 Q	<b>#</b> 🔒	- 0	×
All tools Edit Convert E-Sign	Find te	ext or tools Q 🛛 🗄	ራ 🛱	@₊ ∂	$\boxtimes$
				1	ð
					ີ⊓
					ß
	Flood Maps of Crisfield Projects Date: 1/2/2024				8
	Legend				
	FEMA 100-yr over Land				
	A <sup>A</sup> CRAB)  A <sup>A</sup> CRAB)  b  A <sup>A</sup> b  2 h CMAB invidend				
	20      AO        b      1 tw 2 h CR38 inundeed        C      VE         1 th CR38 inundeed				
	Regional Flood Map				
	Smith Island				
	Rhodes Point				
					1
					3
	Trilation Trilation				^
	August and the start and				~
	The entire island lies in a flood zone.				C
					3,
					Ð
					Q



# Smith Island (Ewell) WWTP, Somerset County)

- The project involves the replacement of two aging wastewater treatment plants with one that include Enhanced Nutrient Removal (ENR) technology.
- The new plant is being constructed on a timber deck elevated more than three feet above the current 100-year floodplains.
- Cost is approximately \$22.5 million fully funded by MDE BRF and other state grants, SRF loan/loan forgiveness, EPA grant, and USDA grant and loan.
- Status: Under Construction (~34% complete)



### Smith Island WWTP Construction





# Walid Saffouri, P.E., Program Administrator

Engineering and Capital Projects Program

Walid.Saffouri@maryland.gov

(410) 537-3757